

# Hulk Assemblages: assessing the national context (Part Two)

**Final Report** 

English Heritage Project No. 5919

November 2013



Museum of London Archaeology © Museum of London Archaeology 2013 Mortimer Wheeler House 46 Eagle Wharf Road London N1 7ED tel 0207 410 2200 | fax 0207 410 2201 www.museumoflondonarchaeology.org.uk general enquiries: enquiries@mola.org.uk



# **Document Control Grid**

Title	Hulk Assemblages: asssessing the national context (Part Two)	
Author(s)	Leonie Pett (Senior Archaeologist MOLA): Part Two	
Reviewed by	Jon Chandler (Lead Consultant MOLA) – Project Manager David Bowsher (Director, Research MOLA) – Project Executive English Heritage – Mark Dunkley, Brian Kerr, Project Experts – Damian Goodburn, Gustav Milne	
To be reviewed	n/a	
Derivation	February 2013	
Origination Date	March 2013	
Reviser(s)	Leonie Pett	
Date of last revision	November 2013	
Version	3.0	
Status	Final report	
Summary of changes	Minor Project Expert amendments to final draft	
Circulation	English Heritage	
Required Action	Final Approval	
File Name/Location	P:\MULTI\1165\na\Assessments\Hulks2\Report\Hulks_2_Report_16-10- 2013.doc	
Approval	English Heritage	

# Contents

Exe	cutive Summary	1
1 1.1 1.2 1.3 1.4 1.5 1.6 1.7	Introduction Background The Hulk Assemblages Part One Project (2011) The Hulk Assemblages Part Two Project (present report) Management and Personnel Project area Report structure Acknowledgements	<b>3</b> 3 4 6 6 6 7
2 2.1 2.2 2.3 2.4 2.5 2.6 2.7 2.8	Methodology Introduction Definition of the study area Terminology Data collection Identifying hulk assemblages Project database Data audit (resource assessment) Review and dissemination	<b>8</b> 9 9 10 13 14 14
3 3.1 3.2 3.3 3.4 3.5 3.6 3.7	Resource assessment Introduction Geographic distribution of assemblages Size of assemblages Types of vessels Regional variations in vessel types Age range of vessels Assemblages located on statutorily protected land	<b>17</b> 17 18 20 21 21 22
4	Conclusion	23
5 6	Recommendations Bibliography	25 27
7	Appendix 1: Table of assemblages	29
8	Appendix 2: Assemblages located on protected land	41
9 9.1 9.2 9.3 9.4	Appendix 3: Satellite imagery survey of the River Humber Introduction Study area Survey tools Methodology Results	<b>49</b> 49 49 49 55 57
9.5	RESUIIS	57

## 9.6 Conclusion

9.7 Recommendations

63 63

# **Figures**

Cover image: Cover: Hulk at Galleons Reach, Barking. (Thames Discovery Programme)

Fig 1a	Distribution of all hulks as points
Fig 2b	Distribution of all assemblages as points
Fig 3	Volume of data received
Fig 4a–o	Distribution of assemblages
Fig 5	Size of assemblages
Fig 6a–d	Vessel types by region

# Tables

- Table 1 HER responses as part of the Hulks Part Two project
- Table 2Data Returned for Hulks Part One and Part Two
- Table 3 Areas where assemblages were identified in Hulks Part One and Part Two

## Charts

Chart 1 Number of vessels within each assemblage

## **Executive Summary**

This document details the Hulk Assemblages Part Two Project: completing the national context, undertaken by Museum of London Archaeology (MOLA). The project was funded by the National Heritage Protection Commission (formerly the Historic Environment Enabling Programme), administered by English Heritage.

The primary aim of the Hulks Part Two project is to fill geographical data gaps that were encountered in the Hulk Assemblages Project: Part One, and thus complete the audit of known hulk assemblages in England above the line of low water during low spring tides. A hulk is defined as an old vessel deliberately abandoned and subsequently stripped of fittings and permanently moored, whilst an assemblage is two or more such vessels within 100m of each other.

The scope of Hulks Part Two covers south Kent, East and West Sussex, North and North East Lincolnshire, Lincolnshire, North Yorkshire, the Humber region, Cumbria and Merseyside. This stage of the project brings together the results gathered primarily from Historic Environment Records (HERs) and Rapid Coastal Zone Assessments (RCZAs) from within the study area and incorporates these with the results from Hulks Part One. The project did not entail any field survey to discover and record previously unknown hulks, and makes use of existing records only. The sites described in this report and entered into the project database have not been visited to verify their existence, as this was outside of the scope of the project.

The results of the project provide a snapshot of what is known about the hulks resource in England at present. Hulks Part Two identified an additional 10 hulk assemblages. Including earlier results from Hulks Part One, a total of 209 hulk assemblages have been identified in mainland England, ranging in size from two to more than 80 vessels; nine assemblages contained more than 20 vessels. Assemblages are most likely to be found in estuaries, creeks and harbours, however their distribution around England is biased by past recording, especially systematic recording done by local maritime and nautical archaeology societies and university departments.

The study has revealed much variation in how hulks are recorded in HERs, and in how they are described. A 'hulk' as a deliberately abandoned vessel is rarely distinguished from a historic 'wreck' which has been accidentally lost, suggesting that terminology based on the manner of loss of a vessel, rather than its current appearance can be misleading.

Hulk assemblages have been plotted against natural environment designations, to show which are located on land that is currently afforded some kind of protection. Over half of the assemblages recorded are located in Sites of Special Scientific Interest (SSSI), RAMSAR sites and Special Protection Areas.

The Hulks Part Two project included a pilot study comprising an assessment of readily and freely available online satellite imagery provided by the two best known providers of such information, Google Earth and Bing Maps, of the Humber estuary. The aim of the study was to determine if it was possible to confidently identify hulks and hulk assemblages using freely available satellite imagery alone. The Humber estuary was selected as it was the only part of the Hulks Part Two project area that had not been subject to the National Mapping Programme (NMP) aerial survey in its entirety and there were very few hulks recorded in the HER. Six potential hulk assemblages are identified. Five had not been identified by any other source during Hulks Part One or Part Two. One assemblage on Goxhill foreshore was already known of from HER records, but the visual survey identified possible additional vessels as part of the assemblage. The pilot study demonstrated that the use of satellite imagery as a preliminary means of identifying the presence of previously unrecorded hulk assemblages over a large survey area was quick and effective, although only effective for relatively recent craft not deeply buried.

Hulk Assemblages: asssessing the national context (Part Two)@ MOLA 2013

# 1 Introduction

## 1.1 Background

- 1.1.1 This document details the Hulk Assemblages Part Two Project: completing the national context, undertaken by Museum of London Archaeology (MOLA). The project was funded by the National Heritage Protection Commission (formerly the Historic Environment Enabling Programme), administered by English Heritage. The business case for the project and how it contributes to published English Heritage priorities is set out in the Hulks One project (MOLA 2011a).
- 1.1.2 The overall aim of the Hulks Assemblage project was to create a method for quantifying known hulk assemblages in England, and to create a nationwide database of hulk assemblages, that could be used to identify thematic, geographic and temporal gaps in the known data. A hulk is defined as an old vessel deliberately abandoned and subsequently stripped of fittings and permanently moored, whilst an assemblage is two or more such vessels within 100m of each other.
- 1.1.3 The project brings together data from multiple sources, including Historic Environment Records (HERs), the National Record of the Historic Environment (NHRE), Rapid Coastal Zone (heritage) Assessments (RCZAs), the National Historic Ships Register (NHSR), and that held by specialist societies and research groups. The project did not entail any field survey to discover and record previously unknown hulks, and makes use of existing records only. The sites described in this report and entered into the project database have not been visited to verify their existence, as this was outside of the scope of the project.
- 1.1.4 The primary aim of the Hulks Part Two project is to fill data gaps that were encountered in the Hulks Part One project, and thus complete the audit of known hulks in England above the line of low water during low spring tides.
- Great Britain is a series of islands, the population of which once had a strong 1.1.5 maritime culture and for whom the development and use of boats, barges and ships was crucial. The archaeological study of those vessels is thus of considerable historic significance. Hulks differ from most other historic environment asset types in that their location, visibility and condition are all subject to change. Such vessels can be moved, may be covered by estuarine silts or uncovered by tidal scour or foreshore dredging, mud berth digging and exposed to the elements. Without statutory protection, they can and are broken up or removed. The significance of these vessels lies not just in the individual contribution each vessel can make to technological and structural aspects of nautical archaeology, but in the enhanced value that such a group of vessels can make to economic, social or military studies in a local, regional or national context. Assemblages of hulks in England can contribute to the story of a landscape, demonstrating how landscapes have been used in the past and continue to be used in the present. They have often been deliberately deposited in large numbers to serve a purpose such as to reinforce a river bank.
- 1.1.6 The results of the project will identify priorities for future work and inform proposals for future management and asset designation. The project will complement Heritage Protection Reform and contribute towards the facilitation of an integrated approach to marine and riverine resources management in partnership with other agencies and interests in line with the Marine and Coastal Access Act 2009 and current European Maritime Policy. The project report will provide recommendations for expansion of the English Heritage Thesaurus of Maritime Craft for vessel types.

## 1.2 The Hulk Assemblages Part One Project (2011)

1.2.1 The *Hulks Part One* project (MOLA 2011a) recorded 199 hulk assemblages in England above the mean low water line, of between two and 80 vessels. This was based on information from a number of sources:

- 1.2.2 **HERs:** three quarters of HERs within the project area responded and provided 1680 records. A quarter (26%) of the HERs did not respond for various reasons, primarily resourcing issues or for other unknown reasons, including East Sussex, North East Lincolnshire, North Yorkshire and Merseyside. The data provided by HERs was in various forms and sometimes required considerable processing before inclusion in the GIS project. The numbers of hulks recorded in different HERs varied considerably, with Cumbria, Lincolnshire, North Yorkshire, and Somerset all exhibiting a surprisingly limited number of entries considering their lengthy coastlines (MOLA 2011a, 16).
- 1.2.3 **RCZAs:** RCZAs are English Heritage funded archaeological resource assessments that comprise two or three phases: a desk-based assessment of the coastline, a rapid field survey, and an assessment of aerial photos. Data from 11 of the 13 RCZAs was included in *Hulks Part One;* the RCZA of Devon and Cornwall and the South East of England (comprising south Kent, East Sussex and West Sussex) was not available because they were in progress at the time of writing.
- 1.2.4 **The NRHE**: 314 records were created from data held by the NRHE.
- 1.2.5 **The NHSR**: data on 16 'laid-up' (i.e. permanently moored) vessels was incorporated in the *Hulks One* project.
- 1.2.6 **Stakeholders:** A large number of organisations were invited to become stakeholders in the project including Maritime societies and organisations, Government organisations, and local interest groups. Stakeholders supplied information about various detailed hulk surveys that have taken place along the English Coastline, such as surveys of hulks from the counties of Hampshire and Devon and along the Thames (MOLA 2011a, 10).
- 1.2.7 Following collation of the data sources within a project Geographical Information System (GIS), assemblages of hulks were identified and recorded in the project database. 199 hulks assemblages were identified. These were entered into the NRHE database.
- 1.2.8 The data was queried to determine the geographic distribution, age range, vessel types and size of assemblages. Land ownership and any statutory protection of the land on which the assemblages were located were also assessed. Based on the results of this analysis, various recommendations were made regarding further research into large or interesting assemblages, monitoring of assemblages without statutory protection, changes to the Thesaurus of Maritime Craft Types and data relating to hulks within HERs, NRHE and RCZAs.

## 1.3 The Hulk Assemblages Part Two Project (present report)

- 1.3.1 The aim of the Hulks Assemblages Part Two Project, the subject of the present report, was to fill gaps in the data identified by the original project (Hulks Part One), specifically to incorporated data from:
  - the HERs of East and West Sussex, the south Kent coast, Humber, North Yorkshire, Lincolnshire, Cumbria and Merseyside
  - the recently completed RCZAs of South East of England.
- 1.3.2 Section 3 of this report provides an update of the resource assessment originally presented in the Hulks Part One report, and presents and analyses the findings of the combined data from of both the *Hulks Part One* and the *Hulks Part Two* project. The report will be downloadable from the Archaeological Data Service.
- 1.3.3 The Hulks Part Two project also includes an analysis of the usefulness of satellite imagery freely available on the internet for identifying hulks and hulk assemblages and has been documented in Appendix 3.

Aims

1.3.4 The aims of the Hulks Part Two project, as set out in the Project Design (MOLA

2012), are as follows:

- To identify and quantify all hulk assemblages within navigable inland, estuarine and marine waters above the line of low water during mean low water, within East and West Sussex, the south Kent coast, Humber, North Yorkshire, Lincolnshire, Cumbria and Merseyside.
- To plot the location of hulk assemblages within a GIS containing information on the locations, ownership, date range, and sources of information on each assemblage where this information is available.
- To audit NRHE data through creating NRHE records for newly identified hulk assemblages and if necessary amend/update existing records.
- To provide recommendations for the expansion of the English Heritage Thesaurus of Maritime Craft Types and liaise with National Historic Ships UK in relation to the National Historic Fleet Core Collection.
- To structure, inform and stimulate future research programmes and agendas relating to the coastal and marine historic environment in general and hulk assemblages in particular.
- To improve the awareness, understanding and appreciation of hulk assemblages to professional and non-professional users of the coastal and marine environment.

#### Objectives

- 1.3.5 The aims of the Hulks Part Two project were achieved through a series of objectives:
  - **Objective 1:** To identify all known hulk assemblages within East and West Sussex, the south Kent coast, Humber, North Yorkshire, Lincolnshire, Cumbria and Merseyside from HERs, aerial photographs, South East of England RCZA data (which was not available during the previous *Hulks Part One* project) and data in private ownership (where readily available).
  - **Objective 2:** To produce NRHE compatible data of known hulk assemblages in tandem with spatial data included in a project GIS.
  - **Objective 3:** To cross reference hulk assemblages identified during this *Hulks Part Two* project against hulk assemblages recorded during the earlier *Hulks Part One* project, in order to avoid duplication.
  - **Objective 4:** To identify and map ownership of assets and the ownership of the riverbed where possible.
  - **Objective 5:** To identify spatially where hulk assemblages are located in areas with Natural Environment designations.
  - **Objective 6:** To audit the NRHE data in order to provide information (where available) on date range, ownership of the asset and riverbed, past investigations, source of data, type of hulk represented, Natural Environment designation and relevant NRHE, HER and National Historic Fleet Core Collection details.
  - **Objective 7:** To consult with local, community and special interest stakeholders (including National Historic Ships UK) regarding the origin and development of the project and its final outcomes.
  - **Objective 8:** To recommend sites for selective detailed investigation.
  - **Objective 9:** To develop and maintain relationships with relevant national and local stakeholders to ensure the project is relevant to current needs and policy.
  - **Objective 10:** To recommend expansion to the Thesaurus of Maritime Craft Types as appropriate.

- **Objective 11:** To make general recommendations for the management of hulk assemblages including proposals for further research to fill gaps in available datasets and identify opportunities for local community involvement.
- **Objective 12:** To produce a digital resource for wider dissemination and public consumption through existing online and offline heritage resources (e.g. Heritage Gateway).
- **Objective 13:** To produce an Archive and a Project Report documenting all aspects of the project, and available in digital form.

## 1.4 Management and Personnel

- 1.4.1 This project was undertaken by MOLA at Mortimer Wheeler House, 46 Eagle Wharf Road, London N1 7ED.
- 1.4.2 The English Heritage (EH) Project Assurance Officer was Brian Kerr.
- 1.4.3 The management team consisted of:
  - Project Executive: David Bowsher, MOLA Director, Research.
  - **Project Manager**: Jon Chandler, MOLA Lead Consultant, Historic Environment Assessment. Jon was responsible for quality assurance, technical editing and review.
  - Project Officer: Leonie Pett, MOLA Senior Assessments Team Archaeologist. Leonie carried out day to day project work, co-ordinated the input of the experts and produced the report.
- 1.4.4 Project Experts:
  - Dr of nautical archaeology Damian Goodburn, Ancient Woodwork Specialist, Museum of London Archaeology – provided specialist advice and first-hand experience of the practical management of hulk assemblages
  - Gustav Milne, Project Director of the Thames Discovery Programme provided specialist advice and first-hand experience of the survey and investigation of hulk assemblages
  - Mark Beattie-Edwards, Programme Director of the Nautical Archaeology Society – provided specialist advice and first hand experience of the practical management of hulk assemblages

## 1.5 Project area

- 1.5.1 The project study area comprises every part of England above the line of mean low water. Hulks along the coastline, on areas of inland marsh, and in rivers, estuaries, bays and harbours were included.
- 1.5.2 The project study area for Hulks Part Two, discussed in the present report, comprises every part of the counties and administrative areas of the following counties above the mean line of low water: East and West Sussex, the south Kent coast, Humber, North Yorkshire, Lincolnshire, Cumbria and Merseyside. Hulks along the coastline, on areas of inland marsh, and in rivers, estuaries, bays and harbours were included.

## 1.6 Report structure

- 1.6.1 Section 1 provides a description of the project background, aim, objectives and personnel;
- 1.6.2 Section 2 sets out the methodology;
- 1.6.3 Section 3 is the resource assessment, analysing the spatial distribution and densities of assemblages; their size; the types of vessels, including possible additions to the EH Maritime Craft Type Thesaurus; the age range of vessels; and

their location in relation to statutorily protected land.

- 1.6.4 Section 4 has the conclusions;
- 1.6.5 Section 5 is the recommendations.
- 1.6.6 Bibliography (Section 6) and Appendices (Sections 7 to 9).

## 1.7 Acknowledgements

1.7.1 The project team wishes to acknowledge the help and support of all those who have assisted with the project including Mark Dunkley and Brian Kerr of English Heritage, and the project experts Gustav Milne and Damian Goodburn; also the HERs who replied to the data request and provided valuable data for the study; Wessex archaeology for providing the RCZA South East data; MOLA staff including Pete Rauxloh, Sarah Jones and Louise Davies for their assistance.

# 2 Methodology

## 2.1 Introduction

2.1.1 This section outlines the overall project methodology, and the enhancement carried out as part of the present Hulks Part Two project. The project comprised five stages, set out below and contained in the Project Design (MOLA 2012);

## Stage 1: Set up, familiarisation and data collection

- Initial project team meeting project design, English Heritage brief, and current planning and management context discussed. Internal project targets set.
- Data providers identified and contacted.
- Data from local authority HERs and RCZAs obtained in GIS, Excel, Word or PDF format.
- Project webpage on MOLA updated.
- First Steering Group meeting.
- Highlight Report 1 produced.

## Stage 2: Data Processing and Assemblage identification

- Data converted from Excel, Word or PDF into ArcGIS format.
- Data plotted in ArcGIS.
- Data audited.
- Hulk assemblages identified two or more hulks within 100m of each other.
- Location of each hulk assemblage recorded in a spreadsheet, done on a county by county basis.
- Assemblage data sent to English Heritage to be input into AIME.
- Trends identified.
- National designations plotted.

#### Stage 3: Assessment of data held in Google Earth and Bing maps

- Google Earth and Bing Maps resources evaluated
- Method for Google Earth and Bing Maps survey developed and tested
- Google Earth and Bing Maps survey undertaken for Humber region of project area
- Second Steering Group meeting preliminary results presented and discussed.
- Highlight Report 2 produced.

#### Stage 4: Project Report

• Draft report produced.

#### Stage 5: Editing and dissemination

- Data returned to HERs.
- Results disseminated.
- Project archived and OASIS form submitted.

## 2.2 Definition of the study area

- 2.2.1 The study area was classed as any part of the following counties/areas above the line of mean low water; East and West Sussex, the south Kent coast, Humber, North Yorkshire, Lincolnshire, Cumbria and Merseyside. The extent of low water used was the limit of mean low water, otherwise known as the 'Extent of Realm', defined by the Territorial Waters Jurisdiction Act 1878 and the Territorial Waters Order in Council 1964. This had been obtained as a GIS polygon shapefile from Ordnance Survey, via English Heritage during *Hulks One*.
- 2.2.2 Hulks were plotted as points in ArcGIS, and those located outside the line of low water polygon were selected and deleted from the study. A limitation of this technique is that point grid references may be inaccurate, meaning some legitimate hulks may be excluded from the survey, and others included.




Plate 1: Former barges by the Humber, near to Barton-Upon-Humber, North Lincolnshire (Image Copyright Paul Harrop. This work is licensed under the Creative Commons Attribution-Share Alike 2.0 Generic Licence. To view a copy of this licence, visit http://creativecommons.org/licenses/by-sa/2.0/)

## 2.3 Terminology

2.3.1 Traditionally, 'hulk' has been used to describe a vessel as an old, unseaworthy boat or ship that had been stripped of its fittings and converted for another use, such as storage, which did not require it to move under its own power. This description is reflected in the definition of 'hulk' in the EH Maritime Craft Type Thesaurus:

HULK

- COAL HULK
- PRISON HULK

- SHEER HULK
- STORAGE HULK
  - o GRAIN HULK
  - o POWDER HULK
- 2.3.2 The definition of hulk for the purpose of this project is that described in the Oxford English Dictionary: 'an old ship stripped of fittings and permanently moored'. This is the definition used by current maritime and nautical archaeologists to describe a laid-up or derelict vessel that has usually been deliberately abandoned, and sometimes serves a purpose such as reinforcing a bank or section of shoreline.
- 2.3.3 The traditional definition of a 'wreck' is a vessel that has been accidentally lost. This suggests that terminology based on the manner of loss of a vessel, rather than its current appearance or its presence on the foreshore can be misleading.
- 2.3.4 An 'assemblage' for the purposes of this assessment is two or more vessels within 100 metres of each other.

## 2.4 Data collection

#### HER data

- 2.4.1 Of the 10 HERs within the study area, five had undertaken the full search and responded with data during Hulks One. These HERs were therefore only asked for any further data that had been entered since the end of the data collection phase during Hulks One (April 2010). The remaining five HERs were asked to conduct a full search for all Hulks records, which was for various reasons not carried out for Hulks One (see Table 1 below).
- 2.4.2 Each HER was sent an introductory email explaining the project and requesting data as GIS files. HERs were also issued with a list of key words, which could be used to search their records for data on hulks to ensure all relevant data was captured for isolated hulks and those already forming assemblages. The keywords were derived from the English Heritage Craft Type Thesaurus with additional vessels not currently included, which had been identified by the project experts and those terms identified during Hulks Part One. Key word searching using the craft types not currently included in the thesaurus was also used to search HERs where possible. The keywords were as follows:

hulk	lighter
coal hulk	warship
storage hulk	trawler
grain hulk	smack
wreck	fishing boat
hulk assemblage	swimhead barge
ship	Tyne Trow
barge	Narrow boat
boat	Tyne Keel
vessel	Yorkshire Keel
craft	Humber Keel
steamer	Flat
launch	Launch
dredger	Steamer
yacht	Flyboat
tug	Punt
punt	Dugout
skiff	

- 2.4.3 Additional terms noted during Hulks Part One
  - Boat graveyard Hulked vessel
- 2.4.4 These additional 7 terms were identified as a result of Hulks Part One and suggested for inclusion in the EH Maritime Craft Thesaurus:
  - Paddle steamer Pleasure Craft Dory Bomb scow North Sea Trader Dinghy Mine Counter Measures Vessel
- 2.4.5 'Hulks' are rarely mentioned in HERs, although HERs do contain information on hulks.
- 2.4.6 Hulks were sometimes mentioned in HERs as the 'hulk of a boat', 'hulk of a wreck', or a 'hulked vessel'. HERs also rarely distinguish between a wreck, that has been accidentally lost at sea, often in antiquity, and a hulk that has been deliberately abandoned and may have been added to the HER from aerial photo evidence. This has meant that some vessels that are strictly 'wrecks', only identified through historic sources, have been included in this project.
- 2.4.7 Only one HER, Cheshire, used the term 'hulk assemblage', but also used 'boat graveyard'.
- 2.4.8 All HERs promptly responded and supplied the relevant data with the exception of Merseyside HER, which had closed due to lack of funding. Consequently it was not possible to access this data, although the former HER Officer thought it unlikely that additional Hulk records had been added to the HER since the last data transfer to the NRHE.
- 2.4.9 Of the HERs that responded, seven provided data and two had no data to send. The responses from HERs are recorded in Table 1 below.

Historic Environment Record	Data request	Responded	Data available	Data format
Cumbria	Data added since April 2010	Y	Y	GIS shapefile
East Sussex	Full	Y	Υ	GIS shapefile
Humber	Full	Υ	Ν	—
Kent	Data added since April 2010	Y	Y	Word doc
Lincolnshire	Data added since April 2010	Y	Y	Word doc
Merseyside	Full	N	—	—
North East Lincolnshire	Full	Y	—	_
North Lincolnshire	Data added since April 2010	Y	Y	PDF
North Yorkshire	Data added since April 2010	Y	Y	GIS shapefile
West Sussex	Full	Y	N	—

 Table 1
 HER responses as part of the Hulks Part Two project

- 2.4.10 MOLA requested the HER data in GIS format, so it could be loaded directly into the project GIS. This was not always possible, and data was received in a variety of formats. Some GIS data was sent as a combination of points and polygons and required extra processing. Data not in GIS format (eg Kent) was converted into Excel spreadsheets from the HER records provided in PDF or Word format. Spreadsheets were given standard minimum headings of:
  - Location/name
  - National Grid Reference Easting (6-figures)
  - National Grid Reference Northing (6-figures)
  - HER ref.
- 2.4.11 At this stage HER entries that were obviously not relevant, such as boat houses, jetties, weirs etc, were removed.
- 2.4.12 The HER entries were then plotted on the GIS as single points, along with the data that had been received as shapefiles.
- 2.4.13 Table 2 sets out the HER data on hulks returned from both Hulks Part One and Hulks Part Two, after those located below the line of mean low water had been removed, but prior to removal of records associated only with documentary reports of wrecks and prior to processing as part of the present study in order to identify possible hulked assemblages. A total of 29 HERs returned data for inclusion in Hulks One, and seven HERs returned data for inclusion in Hulks Part Two.
- 2.4.14 During Hulks Part One, 26 HERs did not respond for the request for data. Two of these non-responsive HERs were included in the scope of Hulks Part Two, one of which, Merseyside, remained non responsive due to the closure of that department.
- 2.4.15 Taking into account the combined data of Hulks Part One and Hulks Part Two, the varied amount of data received from each county did not appear to relate to the length of coastline, but probably other factors such as surveys and HER resourcing. Counties with lengthy coastlines but a notable lack of relevant HER entries were Cumbria, Lincolnshire, North Yorkshire, and Somerset. This may point towards gaps in the data set rather than lack of hulks in these areas. Surveys of vessels may have been done in West and East Sussex and Southern Kent, but the data has not yet found its way to the HERs.
- 2.4.16 Large densities of vessels were present in Devon, Hampshire and Kent. This is a direct reflection of the number of hulk surveys that have been done by local groups in these areas and subsequently incorporated into the HER.
- 2.4.17 Lancashire HER also returned a large number of entries for vessels, although as part of the data processing it was apparent that many of these were 'casualty reports' of historic wrecks rather than records of hulks observed during survey or aerial photo analysis.
- 2.4.18 Fig 2 shows the amount of HER data returned from each county, prior to processing and the identification of hulk assemblages.

## Data from RCZAs

- 2.4.19 Over the last 12 years, Rapid Coastal Zone Assessments have been conducted in England regionally. The objective of the assessments is to enhance knowledge of the coastal historic environment in an effort to inform future Shoreline Management Plans (SMPs), to ensure effective mitigation of coastal change through the 21st century. The only area that appears to be outstanding is Cornwall and Devon.
- 2.4.20 Wessex Archaeology provided the GIS data for the South East RCZA (covering East and West Sussex and south Kent), which was completed after the Hulks Part One project. Data from the RCZA was extracted used the same search terms as the HER. The GIS data was cross-referenced with the known HER data in order to remove duplicates.
- 2.4.21 The RCZAs only extend 1km inland. As was apparent from the current project, hulks

and hulk assemblages are more likely to be found on rivers and estuaries rather than coastlines. Another limitation is that RCZAs do not appear to be consistent in the terminology used for hulks; often 'hulk' and 'wreck' are used interchangeably. The North West England RCZA describes one hulk assemblage in the River Mersey as a 'cluster of abandoned wrecks'.

#### Data from NMP

2.4.22 National Mapping Programme (NMP) data for the north side of the west end of the Humber estuary falls within the Hull Valley NMP and the Vale of York NMP (http://www.english-heritage.org.uk). These NMPs were reviewed for hulk assemblages but neither survey included records of hulks.

HER	No. of HER entries	No. of HER entries	No. of RCZA entries
(shaded entries were	returned for Hulks	returned for Hulks	returned for Hulks
included in Hulks Two)	Part One	Part Two	Part Two
Cheshire	13	-	-
Cornwall and Scilly	40	-	-
Cumbria	4	None	-
Devon	297	-	-
Dorset	53	_	_
Dudley	1	—	—
Durham	8	-	-
East Sussex	113	111	194
Essex	55	_	_
Exmoor National Park	24	-	-
Gloucestershire	20	-	-
Greater London	26	-	-
Greater Manchester	2	-	-
Hampshire	242	_	—
Humber	-	5	-
Isle of Wight	42	—	—
Kent	292	1	554
Lancashire	149	_	-
Lincolnshire	8	1	_
Norfolk	102	-	-
North Lincolnshire	4	5	-
North East Lincs	-	22	-
North Yorkshire	1	4	_
Northumberland	24	-	—
South Gloucs	3	-	—
Southampton	23	-	—
Suffolk	114	-	—
Tees	1	-	—
Tyne and Wear	14		_
West Sussex	None	1	54
Winchester	1	_	-
Worcestershire	4	-	-
Total	1680	147	

Table 2: Data Returned for Hulks Part One and Hulks Part Two

## 2.5 Identifying hulk assemblages

- 2.5.1 Once data from all available sources had been converted to GIS files and added to the project GIS as points, it was analysed to locate hulk assemblages.
- 2.5.2 Each point on the map was buffered with a 50m radius buffer. Areas of the map

were then zoomed to and examined in detail to see where buffers clustered. Where two or more buffers were found to touch, i.e. where points were located 100m or less from each other, this was classed as an assemblage of hulks. The points were cross-referenced and checked for duplicates. Vessels located more than 100m apart were discarded from the study as it was beyond the scope of this study to verify if every single vessel record marked the location of physical remains of a hulk, or were records created from 'casualty reports' of historic wrecks.

- 2.5.3 In some cases there were multiple hulks each having the same grid reference and were not therefore immediately recognisable as an assemblage. Other records were derived from 'casualty reports' of historic wrecks, often added to the HER from contemporary newspaper articles describing ship wrecks, rather than records of hulks observed during survey or aerial photo analysis. These points were therefore removed from the data.
- 2.5.4 Some individual HER and NRHE records were found to relate to a group of hulks, rather than a single vessel, but only showed as one point on the map. It was apparent from looking at the GIS attribute data and also the detailed descriptions that these were in fact assemblages (eg described as 'assemblage', 'group', 'pair', 'hulks', 'wrecks', 'barges', 'boats' etc).
- 2.5.5 Once assemblages were identified, a central point for each assemblage was taken from the GIS as two, six-figure national grid references. These grid references were recorded in a spreadsheet to create a definitive table of assemblages. It was not within the scope of this project to include much detail in the records of individual vessels (child records). Relevant detail was therefore added to the Hulk assemblages record (parent record), including fields such as:
  - location of assemblage
  - number of vessels in assemblage
  - local authority unit
  - HER/NRHE reference number
  - provisional age of vessels
  - Any additional dating/vessel name information
  - types of vessels
  - material of vessels
- 2.5.6 The final table of all assemblages identified in Hulks Parts One and Two can be found in Appendix 1.
- 2.5.7 The assemblage spreadsheet was then used to plot the assemblages onto the GIS map as points to show their distribution (Fig 1b).

## 2.6 Project database

2.6.1 The results of this Hulks Part Two survey were added to the Microsoft Excel spreadsheet that formed the main project database that had been developed as part of Hulks Part One (MOLA 2011a, 11). Excel is GIS compatible.

## 2.7 Data audit (resource assessment)

- 2.7.1 Data collected during Hulks Part Two was incorporated with the results from Hulks Part One to establish if the new data had changed any of the earlier conclusions.
- 2.7.2 Once assemblages had been plotted in the project GIS the data for both Hulks Part One and Hulks Part Two was audited to find information on:
  - Spatial distribution and density of assemblages
  - Number of vessels in the assemblages
  - Type of vessels in assemblages
  - Provisional age range of vessels present

- Where assemblages were located on statutorily protected land/Natural Environment designation
- 2.7.3 The audit enabled geographic, thematic or temporal gaps in the available hulk assemblage data to be identified, and provided an update on the original Hulks Part One audit.

#### Ownership of assemblages

- 2.7.4 One of the project aims stated in the project design was to provide data on the ownership of assemblages. Ownership of assemblages could be interpreted as the ownership of the vessels themselves, or the ownership of the land upon which the vessels are located. The ownership of vessels themselves is extremely difficult to ascertain, especially if they have been abandoned for more than 50 years. Due to confidentiality issues and lack of available data it was not possible during the course of the project to establish this.
- 2.7.5 The majority of vessels were located on the foreshore/in the intertidal zone. The Crown Estate owns over half of the foreshore around the UK coast, including much of the coast of England, and leases it to third parties such as local authorities and Natural England. Other large foreshore land owners in England are:
  - The Duchy of Lancaster: foreshore between the centre point of the River Mersey and Barrow-in-Furness
  - The Duchy of Cornwall: much of the coastline, rivers and estuaries in Cornwall and Devon
  - Port of London Authority: majority of the River Thames
  - The Duke of Beaufort: Severn Estuary
  - Smaller sections owned by bodies such as local authorities, port authorities, statutory bodies, and government departments
- 2.7.6 It was possible to ascertain land ownership for 106 out of the 209 assemblages.
- 2.7.7 GIS files showing areas of statutorily protected land were downloaded from the Natural England website and plotted in the project GIS. GIS queries were used to establish how many assemblages are located in statutorily protected land, and therefore have some level of protection already (see section 3.7).

## 2.8 Review and dissemination

Data

- 2.8.1 As part of Hulks Part One each assemblage record was entered into the NRHE by the Project Officer and each assemblage record created in AMIE was taken from the main assemblage spreadsheet and supplemented with the long records provided by HERs. The Project Officer was trained in creating and modifying AMIE recrods at the National Monuments Record in Swindon.
- 2.8.2 Some individual vessel records forming part of assemblages were already existent in AMIE. In these cases, the individual vessel records were linked to the newly created assemblage records with a parent-child relationship. No new individual vessel records were added to AMIE; however these may be added at a later date.
- 2.8.3 An AMIE Event record for the Hulk Assemblages Project was created (UID 1524494), and added as an Associated Event in the background menu of each assemblage record. This was used to tie all the assemblage records together so they could be searched for easily within AMIE.
- 2.8.4 The term 'Hulk Assemblage' was added as an alternative to the already existing NRHE Thesaurus Maritime Monument Type 'Ship Graveyard'; the description being 'an area of the sea or coastline where vessels have been abandoned'. This was used as the Monument Type for each assemblage record created.

- 2.8.5 As much information as possible was added to each AMIE record created. Fields completed were:
  - Name
  - Location: Parish, District, County
  - Grid Reference, converted to latitude and longitude
  - Date of loss
  - Summary: brief description of the assemblage
  - Monument Types: 'Hulk' was always added, along with Maritime Craft Type: 'barge', 'keel', 'flat' etc)
  - Evidence, i.e. 'documentary' or 'vessel structure'
  - Land use, i.e. 'inter-tidal', 'salt marsh')
  - General Descriptive Text, included a description of individual vessels within the assemblage along with their HER reference etc.
  - Source (i.e. local authority HER, RCZA etc)
- 2.8.6 The result of using AMIE directly is that the project database is not directly linked to the project GIS. The GIS is linked to an Excel spreadsheet with basic information about each assemblage. This spreadsheet does not contain any summary or long general descriptive text information, but the spatial information and assemblage numbers in the spreadsheet otherwise match the corresponding AMIE records.
- 2.8.7 Hulks Part Two resulted in the location of 10 additional Hulk assemblages, the details of which have not yet been added into NRHE. Rather than the Project Officer undergoing training in inputting into AIME, it was agreed during a meeting with EH that it would be more efficient to submit the results to EH along with the report and AMIE officers will input the data directly.

#### Report

2.8.8 The draft report will be reviewed by Project Experts after review by English Heritage. The agreed final report will be disseminated to English Heritage as Word and PDF documents along with three hard copies. The project report and data will be sent to the Archaeological Data Service (ADS) website.

## 3 Resource assessment

## 3.1 Introduction

- 3.1.1 The resource assessment/data audit presented here is an update of the results presented in the Hulks Part One project report (MOLA 2011a) and supersedes the original analysis.
- 3.1.2 The Hulks Part One project documented and located 199 hulk assemblages.
- 3.1.3 The Hulks Part Two project, which aimed to fill in gaps in the data from the Hulks One project, due to missing HER returns and ongoing RCZA surveys, added a further 10 hulk assemblages.
- 3.1.4 Both of the phases of survey have identified **209 hulk assemblages** in total.

## 3.2 Geographic distribution of assemblages

3.2.1 Not every county that had records of individual hulks also had hulk assemblages; also one assemblage is recorded in Merseyside, despite no HER entries being returned from this area. This assemblage has been picked up from the North West England RCZA. The distribution of assemblages is shown in Fig 1b.

County	No. of assemblages identified (Hulks One)	No. of assemblages identified (Hulks Part Two)
Cheshire	7	
Cornwall	9	n/a
Devon	10	
Dorset	4	
East Riding of Yorkshire	n/a	1
East Sussex	n/a	1
Essex	15	
Gloucestershire	8	
Greater London	22	n/a
Greater Manchester	1	
Hampshire	14	
Isle of Wight	8	
Kent	60	2
Lancashire	2	
Lincolnshire	3	
Merseyside	1	n/a
Norfolk	10	
Northumberland	2	
North Lincolnshire	n/a	1
North East Lincolnshire	n/a	3
South Gloucestershire	1	
Southampton	2	
Suffolk	17	n/a
Tyne and Wear	3	1
West Sussex	n/a	2
Total	199	10

Table 3 Areas where assemblages were identified in Hulks Part One and Part Two

3.2.2 The county with by far the greatest density of assemblages is Kent. Assemblages were especially prevalent in the Medway and Swale estuaries, reflecting the amount of work that has been done in this area in terms of hulk surveys, RCZA, and aerial

photo surveys, but also the geographical suitability of this area for preserving hulks (ie estuaries and marshes not part of main shipping routes and made up of numerous inlets and smaller channels where abandoned vessels would remain relatively undisturbed and perhaps well preserved in waterlogged estuarine deposits).

- 3.2.3 Of the 209 assemblages, only four were located on sections of coastline, the rest were located in bays, estuaries, harbours and rivers. This indicates the type of environment in which hulks are most likely to survive.
- 3.2.4 Very few assemblages were found in inland rivers and canals. The assemblages found the furthest in land are located in Runcorn in Cheshire, in Boothstown in Greater Manchester and in the Norfolk Broads.
- 3.2.5 There are very few hulks currently recorded in the Humber Estuary. However, Stage 3 of the Hulks Part Two project (see Appendix 3) identified a potential six assemblages on the Humber Estuary from a pilot visual survey of satellite imagery held in Google Earth and Bing Maps. It is expected that there may be more examples in this area and should be an area targeted for future fieldwork survey.

#### 3.3 Size of assemblages

#### Summary

3.3.1 The number of vessels within each assemblage varied greatly from two vessels to more than 80. The vast majority of assemblages were small, containing between two and four vessels. The number of vessels in each assemblage is summarised in the chart below, listed in the assemblages table in Appendix 5, and shown on Fig 4.

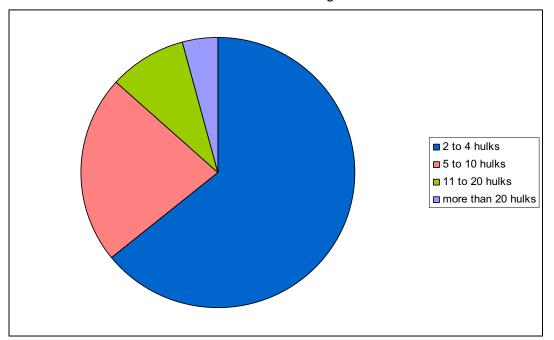


Chart 1 Number of vessels within each assemblage

- 3.3.2 Only nine of the 209 assemblages contained more than 20 vessels. The largest assemblage by far was that recorded at Purton in Gloucestershire, with more than 80 hulks recorded.
- 3.3.3 Other large assemblages discovered were:
  - 42 at Big Pool, Runcorn, Cheshire
  - 37 at Old Basin and Bridgewater Canal locks, Runcorn, Cheshire •
  - >30 at Old Port Basin, Chester

- >25 at Barksore Marshes, Kent
- >25 at Sutton Locks, Cheshire
- 24 at Boothstown, Greater Manchester
- 23 at Brentford, Greater London
- 22 at Holes Bay, Poole, Dorset
- 3.3.4 The most notable assemblages are discussed briefly below.

## Purton, Gloucestershire

3.3.5 This assemblage has been well documented, researched and recorded, and is described in detail on the Friends of Purton website (www.friendsofpurton.org.uk). At Purton, boats were deliberately run aground at high tide, from 1909 until the 1970s, to strengthen the canal bank and prevent erosion. The assemblage is diverse containing many different types of vessel, including Schooners, Severn Trows, Lighters, and Barges (wooden and ferro concrete barges). The assemblage includes the remains of one vessel, The *Harriett*, which is the last known example of Kennet built barge within the UK, and is included in the National Historic Ships Register, and is a scheduled monument.

## Big Pool, Runcorn, Cheshire

- 3.3.6 The data for this assemblage comes from the Cheshire HER. The assemblage is listed under one HER number, and is one of the only HER records received from any area to use the term 'hulk assemblage'.
- 3.3.7 The assemblage comprises around 42 'Mersey Flats' in Big Pool in Runcorn. Mersey Flats are a type of shallow draft barge, used locally on inland and coastal waters. They were built in large numbers from the early 18th century and were used to transport goods. This assemblage of Mersey flats could be seen on a plan of Big Pool dated to 1927, and were still present on aerial photos dating to the 1970s.
- 3.3.8 Big Pool has now apparently been filled in and the hulks covered over. This assemblage would not therefore be suitable for future study at present.

#### Old Basin and Bridgewater Canal locks, Runcorn, Cheshire

3.3.9 An assemblage of 37 Mersey Flats listed in Cheshire HER under one record. The Mersey Flats were sunk or abandoned in an old flight of locks and adjacent basins on the Bridgewater canal at Runcorn in the early 1950s. The area has apparently been since filled in and the hulks covered over. This assemblage would not therefore be suitable for future study.

## Old Port Basin, Chester

- 3.3.10 An assemblage of over 30 vessels, most likely Mersey Flats, is listed in the Cheshire HER under one entry. The vessels are known to have been deliberately sunk at the Dee canal basin in Chester in the 1950s. One of these boats, *The Earl*, is documented in the HER as being registered in 1804. Exploratory archaeological trenches were dug in 1996 prior to the redevelopment of the area, to locate and record this boat which was a 72 foot long Mersey Flat.
- 3.3.11 It is not known whether this area has since been filled in and the hulks covered over. A sketch plan from the Ellesmere Port Boat museum archives apparently shows the locations and names of the vessels abandoned, and would provide valuable information if the site was excavated.

#### Barksore Marches, Kent

3.3.12 This assemblage of probably more than 25 barges, comprises two records of individual hulks from the Kent HER; and three records, each for multiple hulks, from

the NRHE. One of the NRHE records describes a group of 16–20 barges. All hulks in the assemblage are thought to be concrete barges, dating to the mid-20th century.

- 3.3.13 The Kent HER gives the most detailed information about these barges, stating that no barges are present in this location on aerial photos dating to 1960, but have appeared by 1967, and are again present in 1990. The two vessels listed in Kent HER were noted during surveys for the North Kent Coast RCZA in 2002.
- 3.3.14 A brief view of modern online aerial mapping shows ten, apparently identical concrete barges in this location. Due to the barges' location on mud, some may be periodically covered and exposed by the tide. This assemblage would be a good candidate for future detailed survey.

#### Sutton Locks, Cheshire

- 3.3.15 This assemblage is listed in Cheshire HER under one record number, and is referred to as a 'boat graveyard'. The assemblage comprises at least 25 vessels that have been abandoned here since the Sutton Locks on the Weaver Navigation were abandoned in 1955.
- 3.3.16 The assemblage comprises canal narrow boats and Mersey Flats. These include the flat the *Daresbury* built in 1772 for the Weaver Navigation Company and still in use in 1957.
- 3.3.17 Modern online satellite mapping shows a large number of hulks in this location, some overgrown with grass and others partially submerged in water. This assemblage would be a good candidate for future detailed survey.

#### Boothstown, Greater Manchester

3.3.18 This assemblage of 24 hulks was discovered when a rectangular basin on the north side of the Leigh branch of the Bridgewater Canal was drained. The hulks were arranged in two layers. The condition of the hulks and safety issues precluded the removal or accurate survey of the vessels at the time, although some features were removed and saved. The assemblage consisted of 14 wide barges, five early box barges, two inspection boats, one narrow boat, one narrow or box barge, and one hulk. The area has since been redeveloped, therefore would not be suitable for future survey.

#### Brentford, Greater London

3.3.19 An assemblage of 23 hulks, mainly barges of various types, was recorded at Brentford during the Thames Archaeological Survey, conducted in the 1990s. The survival of hulks in this assemblage is not currently known. The hulks are not recorded in the Greater London HER. Some hulks are visible in the mud in this area on modern online aerial photos. This site would merit further detailed survey.

#### Holes Bay, Poole, Dorset

3.3.20 This assemblage comprises 22 individual records in Dorset HER, each describing one 'hulked vessel', dating from the 1950s. The hulks were recorded from 2009 aerial mapping. This assemblage would merit further detailed survey in the future to ascertain the types of hulks present.

## 3.4 Types of vessels

- 3.4.1 Wherever possible vessel types within an assemblage were recorded, and are listed in the table of assemblages in Appendix 1. Vessel type was recorded for some or all of the hulks within 141 of the assemblages.
- 3.4.2 A broad range of vessel types were encountered during the audit of the hulk assemblages data. Barges were the most common hulk type, with 99 of the 209

assemblages containing them.

3.4.3 The majority of assemblages contained vessels of the same or similar type. One assemblage, located at the western end of Forton Lake, in Hampshire, contained 10 different types of vessels: Motor fishing vessel; WWII minesweeper; barges; pinnaces; ferries; motor gunboats; landing craft; lifeboats; and a WWII bomb scow.



Plate 2: Sunken Barges in the Humber estuary near to Paull, East Riding of Yorkshire (Image Copyright Andy Beecroft. This work is licensed under the Creative Commons Attribution-Share Alike 2.0 Generic Licence. To view a copy of this licence, visit http://creativecommons.org/licenses/by-sa/2.0/)

## 3.5 Regional variations in vessel types

3.5.1 The data collected for this project allowed regional vessel types to be mapped against their locations. In general, this process showed that apart from undifferentiated 'barges', which are present all over England, hulk types defined regionally were found in areas local to where they had been produced and used. The distribution of hulk types is shown on Fig 5.

## 3.6 Age range of vessels

- 3.6.1 An assessment of the age of vessels within assemblages was one of the objectives of the project.
- 3.6.2 There are two ways of interpreting this, one is the date at which vessels were abandoned, and the other is the age of the actual vessels themselves.
- 3.6.3 It was rarely possible to get an exact date for the age of vessels. Very few vessels within assemblages were identifiable to such an extent. Some, for example some of those in Forton Lake in Hampshire, had been the subject of detailed research, from which the vessel names had been established. It was therefore possible to know the history of the vessel in terms of when it was built, and any subsequent re-fittings and change of use.

- 3.6.4 In most cases it was only possible to establish a broad date range based on vessel type, or based on the date at which a vessel was first noted on aerial photos.
- 3.6.5 It was not possible to date 58 of the assemblages; 74 of the assemblages were classed as 'post medieval', probably late 19th or 20th century; 28 were 'modern', probably 20th century; 28 assemblages could only be dated as pre-dating aerial photos that they had been recorded from; and 18 vessels were dated to the 19th or 20th centuries.
- 3.6.6 Three assemblages were found to contain hulks that pre-dated the 19th century. These were:
  - A late 18th century hulk located at The Saltings in the London Borough of Bexley;
  - A Mersey Flat, the *Daresbury*, built in 1772, now located at Sutton Locks in Cheshire; and
  - The *Grace Dieu*, King Henry V's flag ship and a Protected Wreck. The ship was launched in 1418 and is now located in the River Hamble in Hampshire.
- 3.6.7 New hulks are still being 'laid up' (abandoned) in England, but the rate of deposition has drastically reduced in the last 20 years. Hulks are a finite resource. Boats are no longer as commonly used for transportation as they were in the past and are therefore no longer being abandoned in great numbers.

## 3.7 Assemblages located on statutorily protected land

- 3.7.1 A total of 149 assemblages are located in protected land, meaning 60 assemblages are not located in any form of protected land. Many assemblages are located in multiple types of protected land, the largest number being eight separate types of designation recorded for two assemblages in Suffolk. Norfolk also has assemblages located on many different types of protected land.
- 3.7.2 No assemblages in Cheshire, Lincolnshire or Tyne and Wear are recorded on protected land; and only two assemblages in London are located in protected land, both located in Kew Gardens World Heritage Site.
- 3.7.3 Appendix 2 shows which assemblages are located on protected land. A summary of the results of the analysis is below:
  - 139 assemblages in Sites of Specials Scientific Interest (SSSI) (67%)
  - 126 assemblages in Special Protection Areas (60%)
  - 125 assemblages in RAMSAR sites (60%)
  - 62 assemblages in Special Areas of Conservation (30%)
  - 35 assemblages in Areas of Outstanding Natural Beauty (AONB) (17%)
  - 30 assemblages in Environmentally Sensitive Areas (15%)
  - 14 assemblages in Local Nature Reserves (7%)
  - 12 assemblages in Heritage Coasts (6%)
  - 11 assemblages in National Nature Reserves (5%)
  - 7 assemblages in National Parks (4%)
  - 2 assemblages in World Heritage Sites (1%)

# 4 Conclusion

- 4.1.1 The Hulk Assemblages Project has been undertaken by Museum of London Archaeology. The project was funded by the Historic Environment Enabling Programme, administered by English Heritage. The aim of the project was to create a method for quantifying known hulk assemblages in England, and to create a nationwide database of hulk assemblages, that could be used to identify thematic, geographic and temporal gaps in the known data.
- 4.1.2 The project did not entail any field survey to discover and record previously unknown hulks. The sites described in this report and entered into the project database have not been visited to verify their existence, as this was outside of the scope of the project.
- 4.1.3 The resulting data was entered directly into the National Record of the Historic Environment database. A total of 182 new records were created and added during Hulks One, with a further 17 new records identified by the end of this phase of the project. Subsequently after Hulks Part Two, the total number of assemblages recorded in this project has risen to 209. A comprehensive table of assemblages is located in Appendix 5.
- 4.1.4 The significance of hulks can come from their group value as an assemblage. Assemblages of hulks in England can contribute to the story of a landscape, demonstrating how landscapes have been used in the past and continue to be used in the present. They have often been deliberately deposited in large numbers to serve a purpose such as to reinforce a river bank, or have accumulated in an area of the landscape that has unofficially been designated as a graveyard for boats.
- 4.1.5 Hulk assemblages might represent three main types:
  - A uniform 'industrial' assemblage (Mersey Flats or canal barges of the same general form abandoned in a lock or basin where they were last used)
  - A mixed local/regional assemblage (e.g. Forton Lake ferries, lifeboats, fishing boats, WWII landing craft: small, medium and large)
  - A bank reinforcement assemblage similar to a mixed local/regional assemblage, but with vessels selected for a particular purpose (often focused on medium to larger vessels)
- 4.1.6 Clearly, the study of each of these three types would draw different conclusions: the first type relates particularly to a specific industrial complex, throwing light on transportation issues, capacity/loads/cargo-handling as well as the degree of standardisation (or lack of) in vessel design and structure. The latter two have a rather broader reach, and can inform not just national, local and regional studies of vessel types, uses and structure, but also wider comparative social, economic and military studies.
- 4.1.7 The vast majority of assemblages recorded in this project were small, containing between two and four hulks. Nine assemblages were of considerable size, i.e. contained more than 20 vessels, the largest of which is that located at Purton in Gloucestershire. Several other large assemblages have been highlighted as meriting future survey. Information on vessel provenance and vessel type, as well as detailed locational data, would add to the overall significance of an assemblage of hulks.
- 4.1.8 A particular density of assemblages is located in north Kent, in the Medway and Swale estuaries. Clusters of assemblages often coincide with areas where local specialist societies are particularly active.
- 4.1.9 Despite the Hulks Part Two second phase of desktop survey, carried out to address data gaps in Hulks One, geographic gaps in the distribution of assemblages remain in North Yorkshire, Lincolnshire, southern Kent, East Sussex and West Sussex. These areas are known to contain hulk assemblages (D Goodburn 2012, pers. comm., 12 Dec); however data about them has not been entered into the HER or

NHRE. These areas would benefit from further surveys, such as field survey or aerial photo survey. It was thought that RCZA data would fill the gaps in the case of southern Kent, East Sussex and West Sussex, however as these surveys only extended 1km inland many hulks in rivers, wetlands and estuaries may have been missed. The Humber estuary in particular has very few recorded hulks for such a large area of foreshore. This area was chosen to undergo a visual survey using online imagery as part of Hulks Part Two. The results of this survey can be seen in Appendix 3 of this report.

- 4.1.10 There remain none or very few examples from Dorset, Cumbria and Somerset.
- 4.1.11 Available information on vessel types has been incorporated into the project, and a variety of regional vessel types noted. The distribution of vessel types around England has shown that hulks are largely abandoned in areas local to where they were used and produced. Assemblage records created in the NHRE had to conform to vessel types already in the English Heritage Maritime Craft Type Thesaurus. Additional terms were suggested as part of Hulks Part One that could be added to the Maritime Craft Thesaurus; however there are no new suggestions as a result of Hulks Part Two.
- 4.1.12 One hulked vessel in England, the *Harriett*, located within the Purton hulk assemblage, has been classed as being nationally important and is a scheduled monument and is on the National Historic Ships Register; also the *Grace a Dieu*, part of an assemblage in the River Hamble in Hampshire is a Protected Wreck Site. Although hulks have general protection as heritage assets under the UK Marine Policy Statement (HM Government *et al* 2011) as well as the National Planning Policy Framework (DCLG 2012), they currently have no specific protection as unique historic environment assets. Their ownership is dubious and they are often located on land where ownership is not known. They are underrepresented in the register of National Historic Ships.
- 4.1.13 This project has shown that the deposition of hulks in England has drastically reduced in the last 20 years. Hulk assemblages are constantly at risk from tidal erosion and many hulks can currently be broken up or removed without permission. Hulk assemblages have been plotted against natural environment designations, to show which are located on land that is currently afforded some kind of protection. Over half of the assemblages recorded are located in SSSIs, RAMSAR sites and Special Protection Areas.
- 4.1.14 The results of the project provide a snapshot of what is known about the hulks resource in most of England's coasts and estuaries at present. This has revealed much variation in how hulks are recorded in HERs, and in how they are described. A 'hulk' as a deliberately abandoned vessel is rarely distinguished from a historic 'wreck' which has been accidentally lost, suggesting that terminology should be based on the manner of loss of a vessel, rather than its current appearance. The key to the future preservation, recording and promotion of hulk assemblages lies with the detailed local knowledge held by local societies and specialist interest groups, which should feed into HERs so these assets can be more easily taken into account in shoreline management plans, coastline re-development, and the preservation of our coastal, estuary and freshwater heritage and promoted to the wider public.

# 5 Recommendations

- 5.1.1 A number of recommendations for future work have come out of the project and are listed below.
- 5.1.2 Assemblages have been identified from secondary sources only. Some of these have been examined on online aerial photos, however many, especially the larger assemblages, would merit site inspection on the ground to verify their existence.
- 5.1.3 Other than at Purton, large assemblages which would merit further research and survey are:
  - Old Port Basin, Chester. The current state of this site is not known. It may have been destroyed by development. A plan of this site is located in Ellesmere Port Boat Museum, which would be useful if there site were ever excavated.
  - Barksore Marshes, Kent. An assemblage of apparently at least 25 barges, even though only ten are visible on modern aerial photos. As all the vessels in this assemblage are likely to be the same type of barge, the site would benefit from targeted survey.
  - Sutton Locks, Cheshire. An assemblage of at least 25 vessels abandoned in the old locks. These vessels are mainly flats and barges, including reputedly one flat dating to 1772. Many vessels can be seen in this location on modern aerial photos although the much of the area is overgrown with vegetation.
  - Brentford, Greater London. This assemblage of 23 hulks was recorded in the Thames Archaeological Survey in 1990s. The site could now be revisited to check if any have been removed or destroyed in the intervening years.
  - Holes Bay, Poole, Dorset. An assemblage of 22 vessels is recorded here, from individual records in the Dorset HER. The hulks were recorded from 2009 aerial mapping. This assemblage would merit further detailed survey to ascertain the types of hulks present.
- 5.1.4 Once recorded in some form, it is recommended that hulks with no statutory protection should be regularly monitored (i.e. re-surveyed every few years). Vessels deteriorate once exposed, through human or natural agencies, and as they fall apart new structural details can be revealed. Such a monitoring programme is beyond the scope of county archaeological services, but if it is to be done at all, would rely on volunteer effort. Realistically, hulks can only be preserved by record, and the majority of those records will only be made by volunteer/student groups. Standardised terminology, recording forms and monitoring forms therefore need to be developed and adopted if the value of these vessels is to be rescued.
- 5.1.5 Notable gaps in the distribution of assemblages were found in East and West Sussex, the south Kent coast, North Yorkshire, Lincolnshire, Cumbria and Merseyside, all of which are counties with lengthy coastlines. This appears to point towards gaps in the data set rather than lack of hulks in these areas, indicating these areas should be prioritised for future field or aerial photo surveys. The Humber region was the subject of a pilot sutudy in using online satellite imagery and aerial photographs to visually survey a wide area and identifies possible hulks and six hulks assemblages in an area where only one is recorded in HER records. The results of this study can be found in Appendix 3.
- 5.1.6 Visual survey using available online imagery (Appendix 3) is a cost-effective and rapid method of locating hulks and could be applied to high potential areas which have curently returned fewer examples of hulks than expected, such as North Yorkshire and Teeside, Cumbria, Somerset and Dorset. This method could identify potential hulks and hulk assemblages that could be enhanced by selective on-site

survey.

- 5.1.7 Some RCZA data has been added to HERs, and has provided valuable information for this project, for example in the North Kent Coast area. All RCZA data, especially field survey and aerial photo survey data, should be added to HERs. This may fill some gaps in the available HER data.
- 5.1.8 Many hulks in greater London have been identified from the Thames Archaeological Survey, conducted in the 1990s. However, this data does not appear in the Greater London HER, and so should be added, along with the more up-to-date Thames Discovery Programme survey data.
- 5.1.9 All the assemblages identified in Hulks Part One have been input into the NRHE, but the 10 results from Hulks Part Two are yet to be added. It was agreed at the final steering meeting that the data for these 10 examples will be submitted to English Heritage who will ensure they are entered into the NRHE.

# 6 Bibliography

- Allen, M and Gardiner, J (eds) 2000 *Our Changing Coast: The Intertidal Archaeology of Langstone Harbour*, Hampshire. CBA
- Bacilieri, C. Knight, D. and Williams, S. 2009 North West Rapid Coastal Zone Assessment Survey. Air Survey Mapping Report. Archaeological Research Services Ltd
- Bacilieri, C. Knight, D. and Radford, S. 2008 North East Rapid Coastal Zone Assessment Survey. Archaeological Research Services Ltd

Beattie-Edwards, M. and Satchell, J. with contributions by Donohue, P, Harvey, M, James, A McKewan, C, Maddocks, J, Pascoe, D, Simons, P, and Whitewright, J 2011 Nautical Archaeology Society Monograph Series (NAS) 3 The Hulks of Forton Lake, Gosport The Forton Lake Archaeology Project 2006–2009. BAR 536

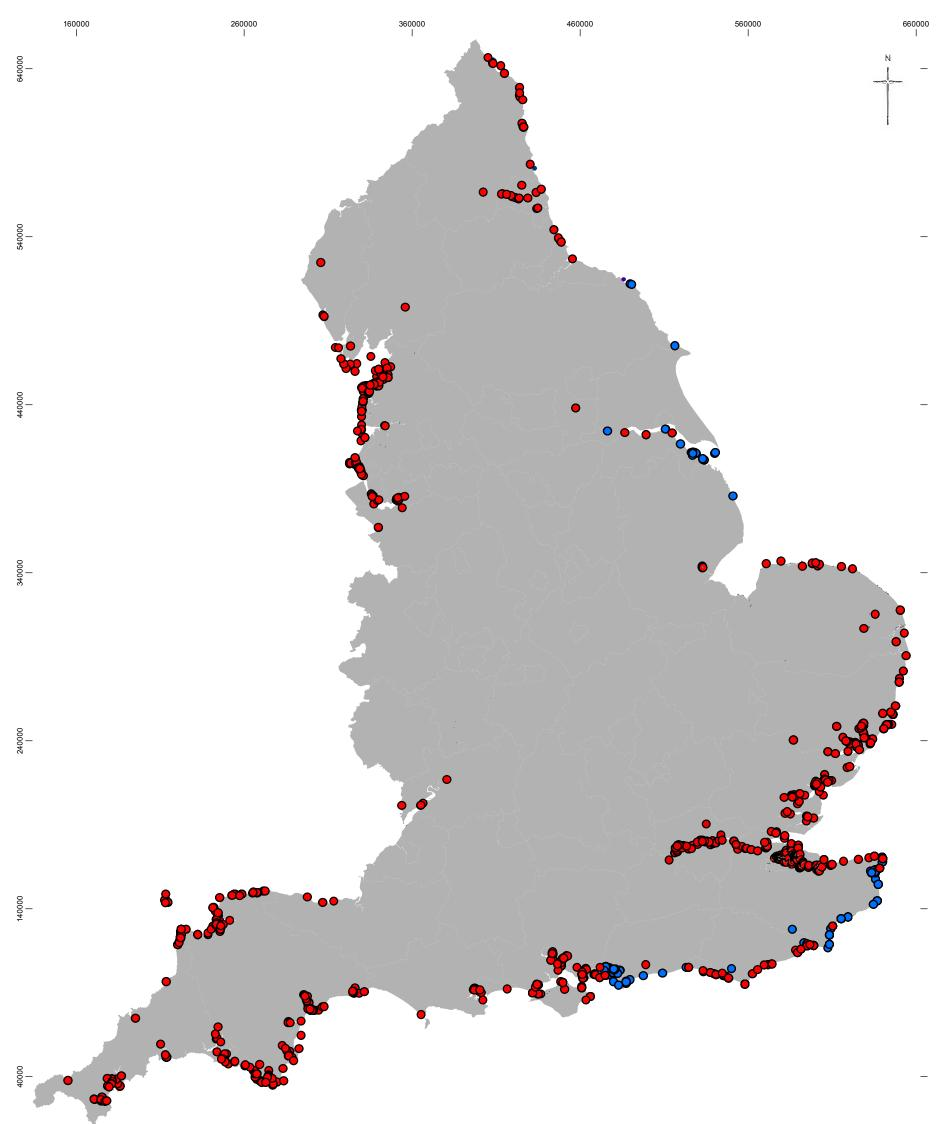
- Brigham, T. and Buglass, J. 2007 Rapid Coastal Zone Assessment Survey Yorkshire and Lincolnshire: Gibraltar Point to Norfolk. Humber Field Archaeology
- Brigham, T. and Buglass, J. 2008 Rapid Coastal Zone Assessment Survey Yorkshire and Lincolnshire: Whitby to Reighton. Humber Field Archaeology
- Brigham, T. Buglass, J. and George, R. 2008 Rapid Coastal Zone Assessment Survey Yorkshire and Lincolnshire: Bempton to Donna Nook. Humber Field Archaeology
- Brigham, T. and Buglass, J. 2007 Rapid Coastal Zone Assessment Survey Yorkshire and Lincolnshire: Donna Nook to Gibraltar Point. Humber Field Archaeology
- Catchpole, T. and Chadwick, A. 2010 Severn Estuary Rapid Coastal Zone Assessment Survey, Phase 2a Pilot Fieldwork Report
- DCLG [Department of Communities and Local Government], March 2012 National Planning Policy Framework.
- English Heritage 2010 Protected Wreck Sites: Moving towards a new way of managing England's historic environment. Draft report
- Everett, L 2007 Targeted Inter-tidal Survey. Suffolk County Council Archaeological Service
- Good, C and Plouviez, J. 2007 *The Archaeology of the Suffolk Coast.* Suffolk County Council Archaeological Service
- Heal, V 1988 Britain's Maritime Heritage. Conway
- Hegarty, C and Newsome, S. *The Archaeology of the Suffolk Coast and the Inter-tidal Zone. A report for the National Mapping Programme*. Suffolk County Council Archaeological Service
- Heppell, E and Brown, N (no date) Rapid Coastal Zone Survey and beyond: research and management of the Essex coast
- HM Government et al 2011 UK Marine Policy Statement
- HWTMA, 2002 The Chichester Harbour Project 2001/2001. *Hampshire and Wight Trust for Maritime Archaeology*.
- HWTMA, 2008 Recording Archaeological Remains on the River Hamble. Hampshire and Wight Trust for Maritime Archaeology. www.hwtma.org.uk/reports-2
- IFA, 2001 Standard and Guidance for Archaeological Investigation and Recording of Standing Buildings and Structures, Institute of Field Archaeologists, published 1996, revised 2001
- Johns, C. Larn, R. and Tapper, B, 2004 *Rapid Coastal Zone Assessment for the Isles of Scilly.* Cornwall County Council Historic Environment Service
- MoLAS, 2004 Proposed Sittingbourne Northern Distributor Road (Sections A-D) and Milton and Kemsley Distributor Road (Southern section: Kemsley Marshes and Church Marshes). An Archaeological Assessment. MoLAS unpublished report.
- MOLA 2011a. *Hulk Assemblages: Assessing the National Context.* Final report for English Heritage, report ref. 5919.
- MOLA 2011b Health and Safety Policy
- Milne, McKewan and Goodburn, 1998 Nautical Archaeology on the Foreshore, Hulk recording on the Medway. RCHME
- Mullin, D. Brunning, R. and Chadwick, A 2009 Severn Estuary Rapid Coastal Zone Assessment Survey, Phase 1 Report

- Read, M 2000. *Tamar Hulks Survey. Unpublished research report.* Institute of Marine Studies, University of Plymouth
- Read, M 2001. South Hams Intertidal Project Hulk Survey. Unpublished research report. Institute of Marine Studies, University of Plymouth
- Robertson, D. Crawley, P. Barker, A. and Whitmore, S. 2005 Norfolk Rapid Coastal Zone Archaeological Survey, Part One: Assessment Report. Norfolk Archaeological Unit Society for Spritsail Barge Research, 1987 The Last Berth of the Sailorman.
- Stephenson, G 2010 Residual Hulks Survey of the Estuary of the River Exe, July to October. Unpublished research report
- Universities of Plymouth and Bristol 2005 Survey of Hulks on the Exe Estuary Unpublished research report.
- University of Plymouth, Hooe Lake Hulks Survey. Unpublished research report.
- Wessex Archaeology 2002 North Kent Coast Rapid Coastal Zone Assessment Survey, Phase II: Preliminary Field Investigation
- Wessex Archaeology 2004a North Kent Coast Joint Fieldwork Report
- Wessex Archaeology 2004b Historic Environment of the Dorset Coast, Rapid Coastal Zone Assessment Survey, Phase 1 Project Report
- Wessex Archaeology, 2004c Historic Environment of the Dorset Coast, Rapid Coastal Zone Assessment Survey: Survey Phase 1 Project Report
- Wessex Archaeology 2005 North Kent Coast Rapid Coastal Zone Assessment Survey, Phase II: Field Assessment, Year One Report
- Wessex Archaeology 2006 North Kent Coast Rapid Coastal Zone Assessment Survey, Phase II: Field Assessment, Year Two Report
- Wessex Archaeology, 2010 New Forest Rapid Coastal Zone Assessment: Phase 1 Main Report.

Websites:

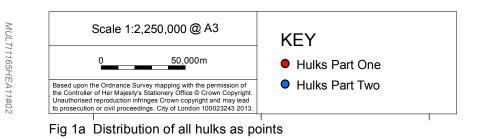
www.geog.port.ac.uk/webmap/itchen/frameset.html River Itchen Archaeology Project

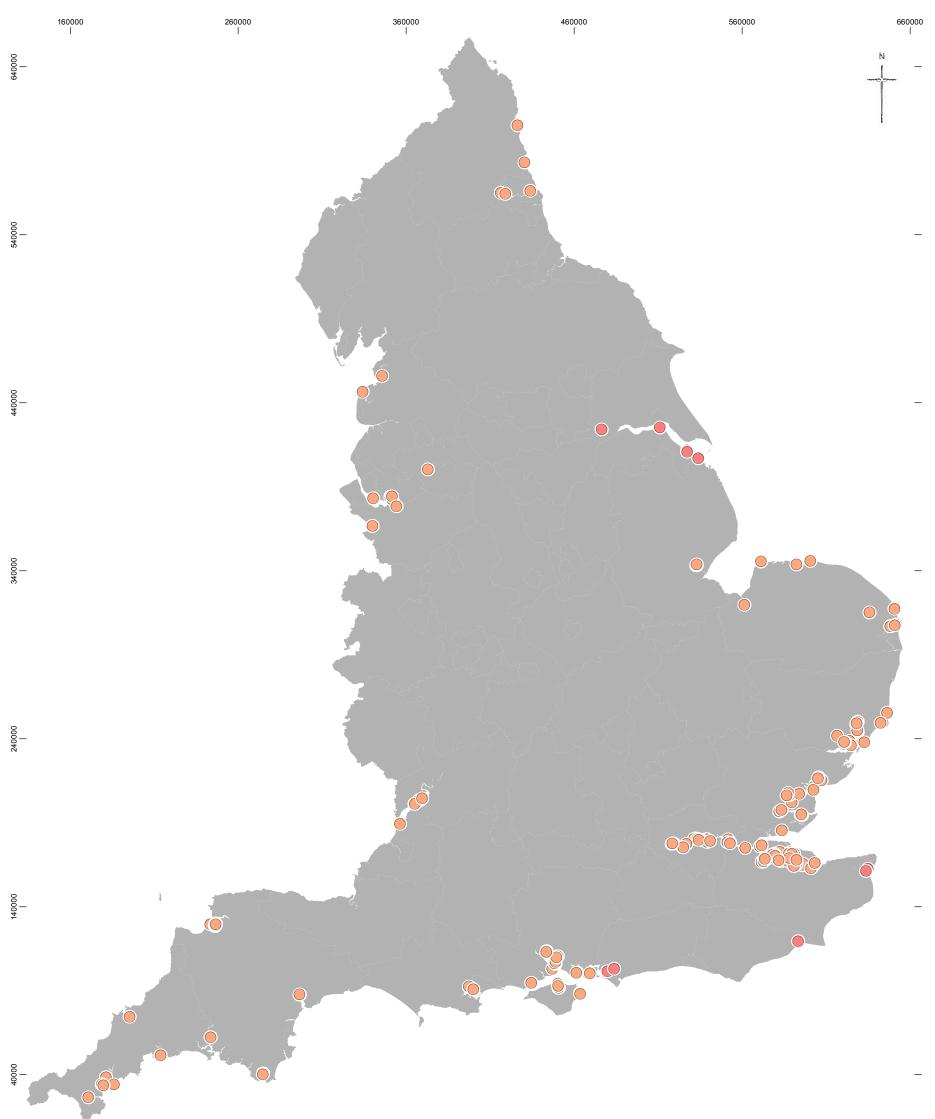
- Hampshire & Wight Trust for Maritime Archaeology & Nautical Archaeology Society 2006 Forton Lake Archaeology Project, Year 1 Report.
- www.nauticalarchaeologysociety.org/projects/forton%20lake/Forton%20Lake%20Project%20 YR1%20Final%20Report.pdf
- Hampshire & Wight Trust for Maritime Archaeology & Nautical Archaeology Society 2007 Forton Lake Archaeology Project, Year 2 Report.
- www.nauticalarchaeologysociety.org/projects/forton%20lake/Forton\_Lake\_Project\_YR2\_Rep ort\_Final.pdf
- Hampshire & Wight Trust for Maritime Archaeology & Nautical Archaeology Society 2008 Forton Lake Archaeology Project, Year 3 Report.
- http://www.nauticalarchaeologysociety.org/projects/forton%20lake/Forton\_Lake\_Project\_YR3 \_Report\_Final.pdf



L

T





L

L

MULTI1165HEA11#02




Fig 1b Distribution of all assemblages as points

T

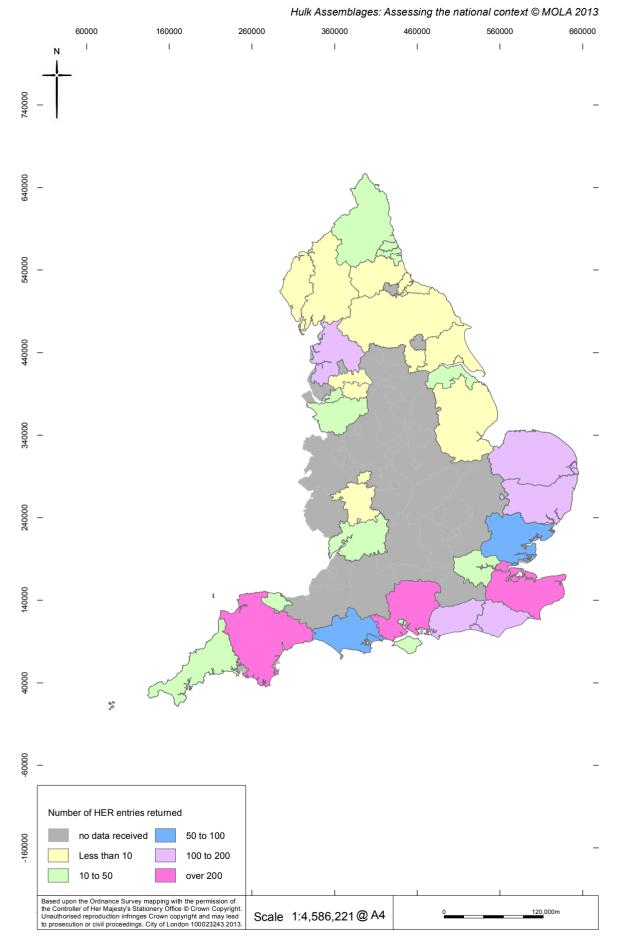


Fig 2 Volume of data received

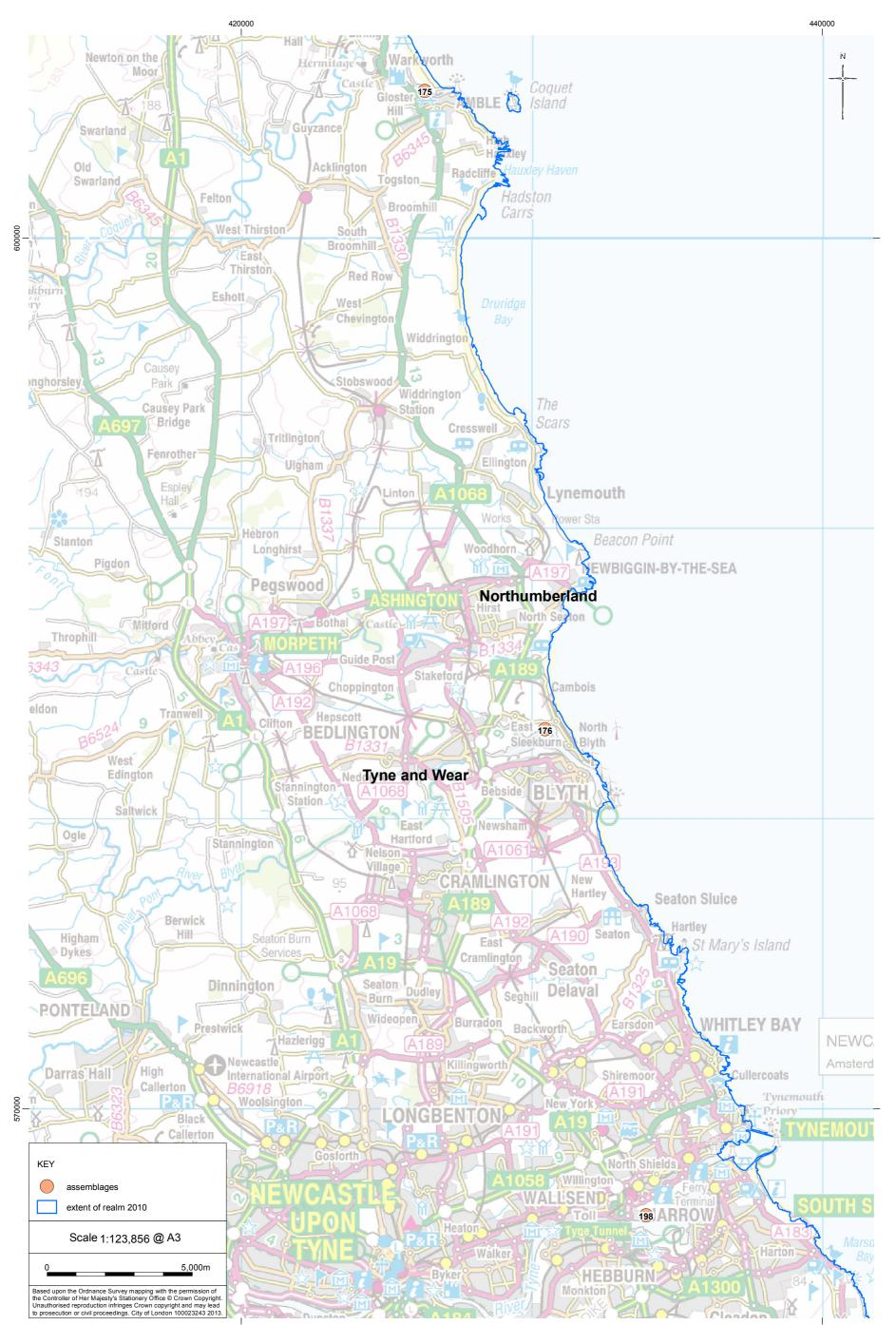


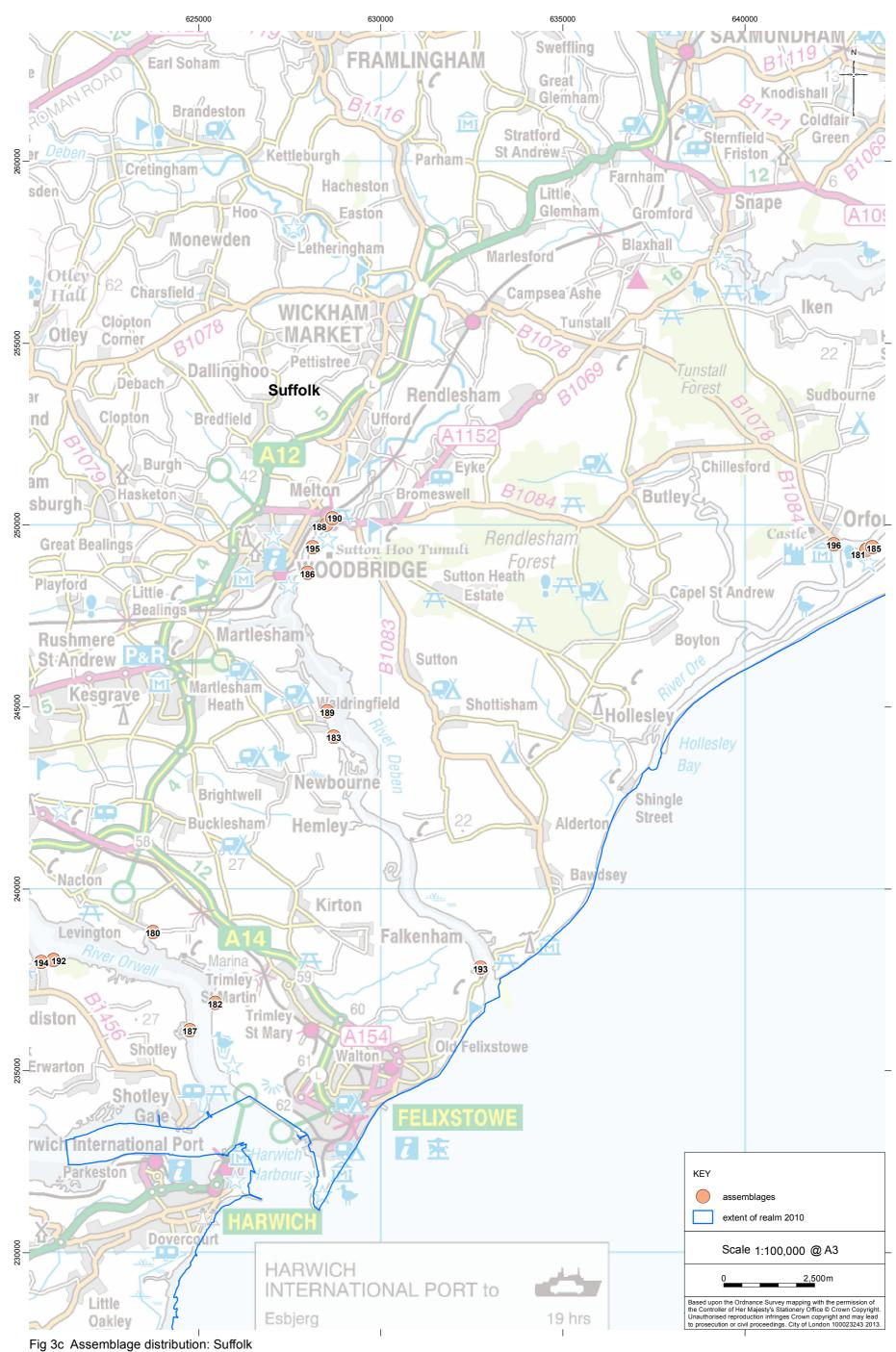
Fig 3a Assemblage distribution: Northumberland and Tyne and Wear

Hulk Assemblages: Assessing the national context © MOLA 2013



Fig 3b Assemblage distribution: Lincolnshire and Norfolk

MULTI1165HEA11#03b





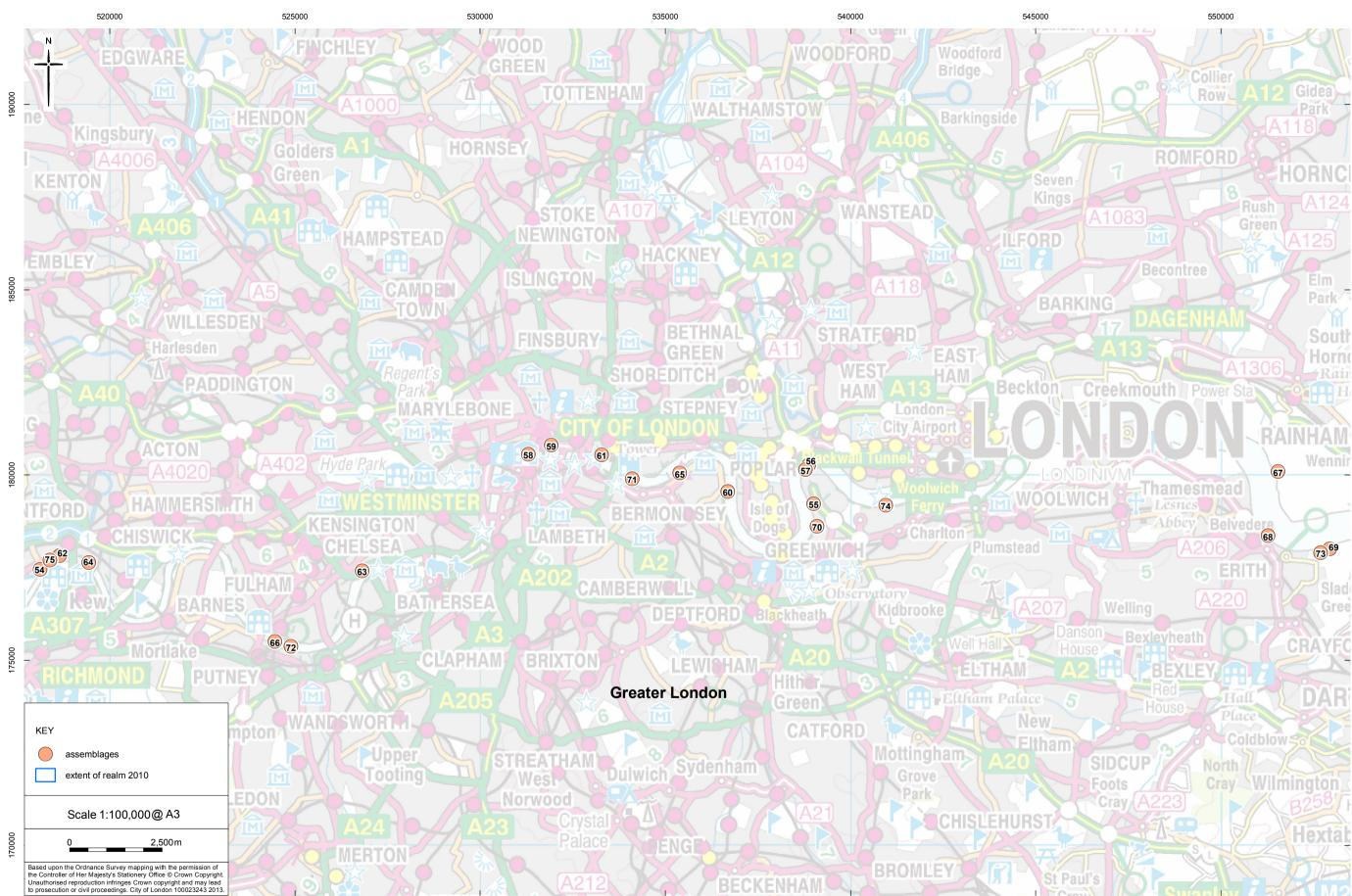


Fig 3e Assemblage distribution: Greater London

## Hulk Assemblages: Assessing the national context © MOLA 2013

MULTI1165HEA11#03e



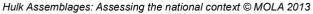
Fig 3f Assemblage distribution: Kent

MULTI1165HEA11#03f



Fig 3g Assemblage distribution: Hampshire and Isle of Wight

MULTI1165HEA11#03g



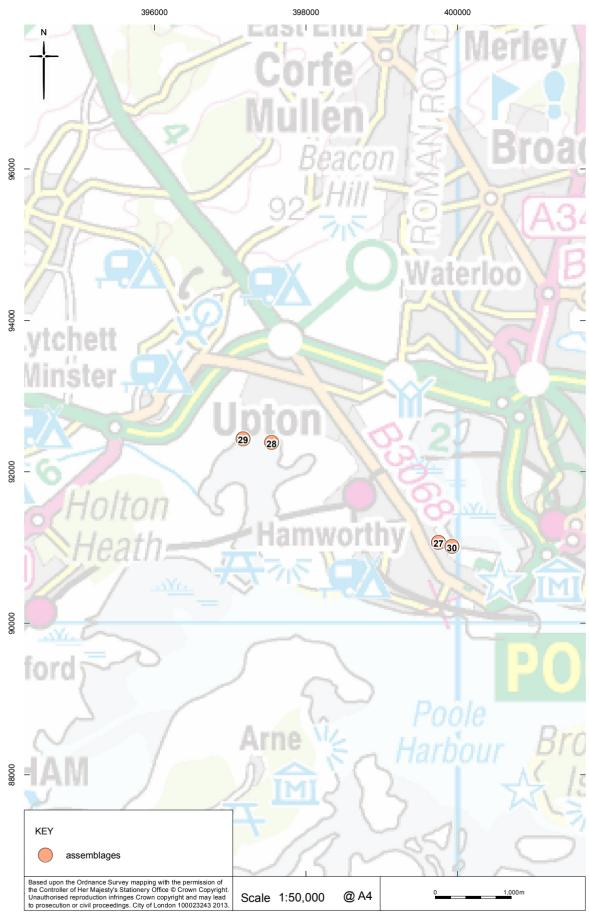


Fig 3h Assemblage distribution: Dorset

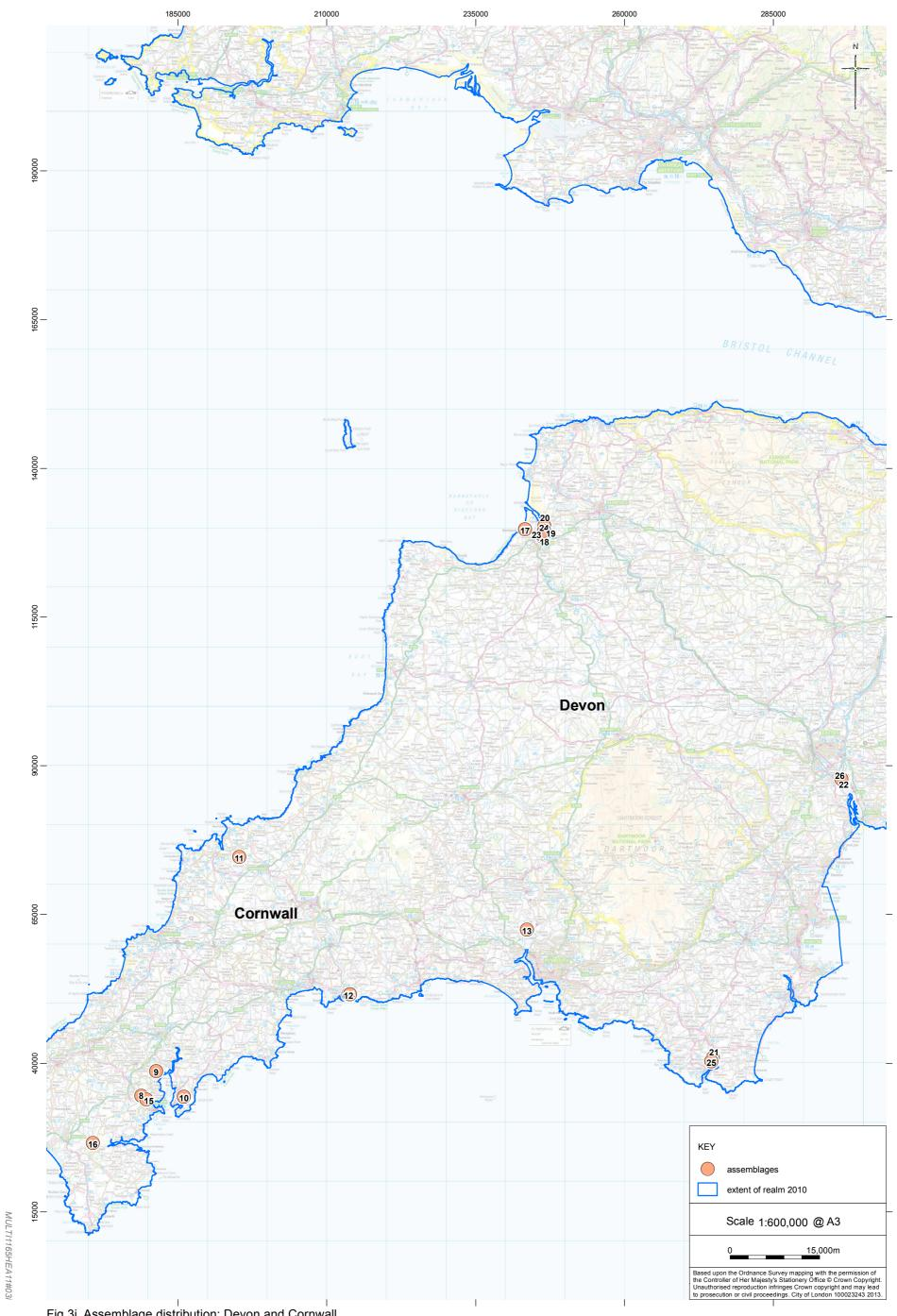


Fig 3i Assemblage distribution: Devon and Cornwall

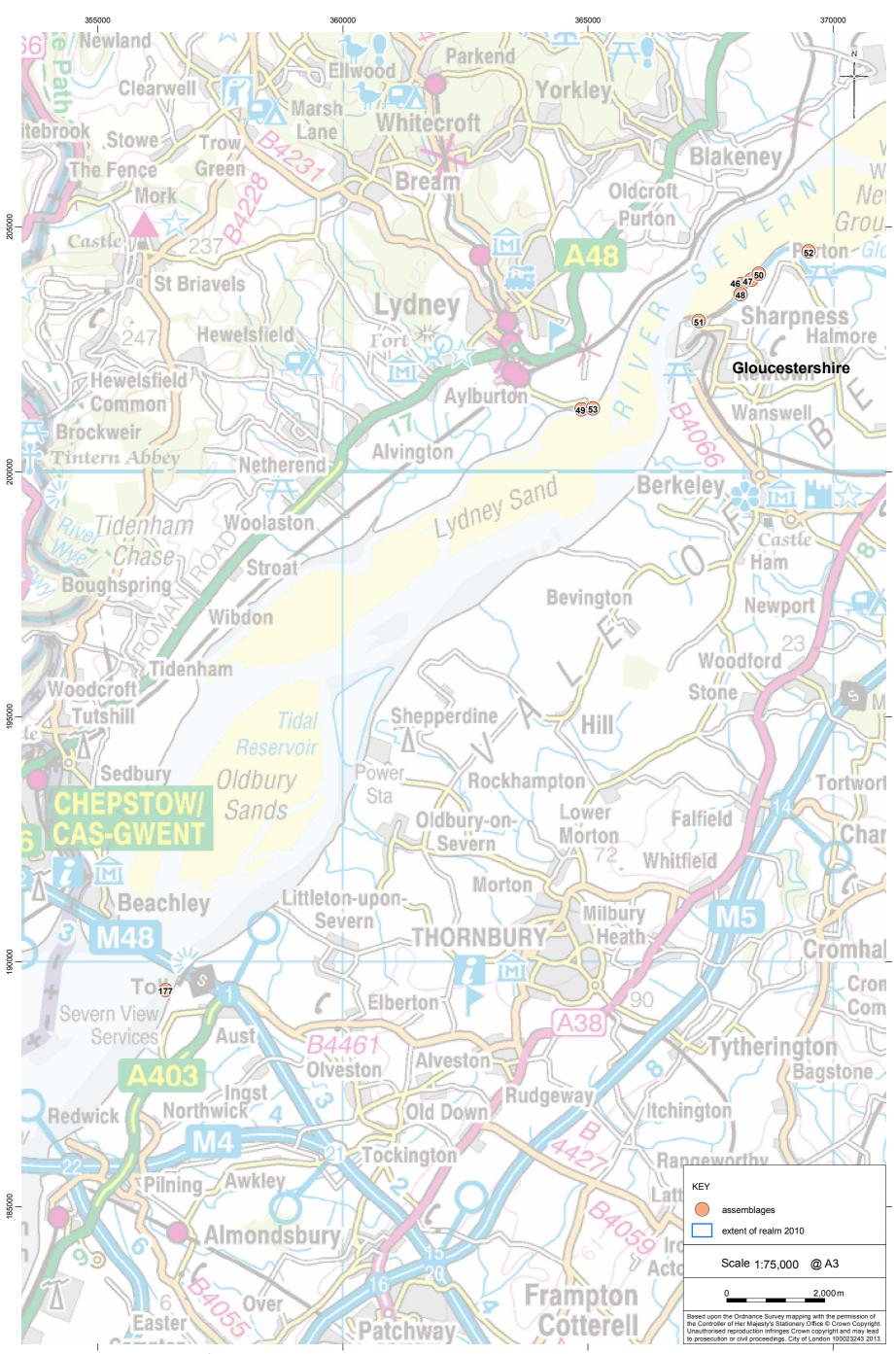


Fig 3j Assemblage distribution: Gloucestershire

MULTI1165HEA11#03j

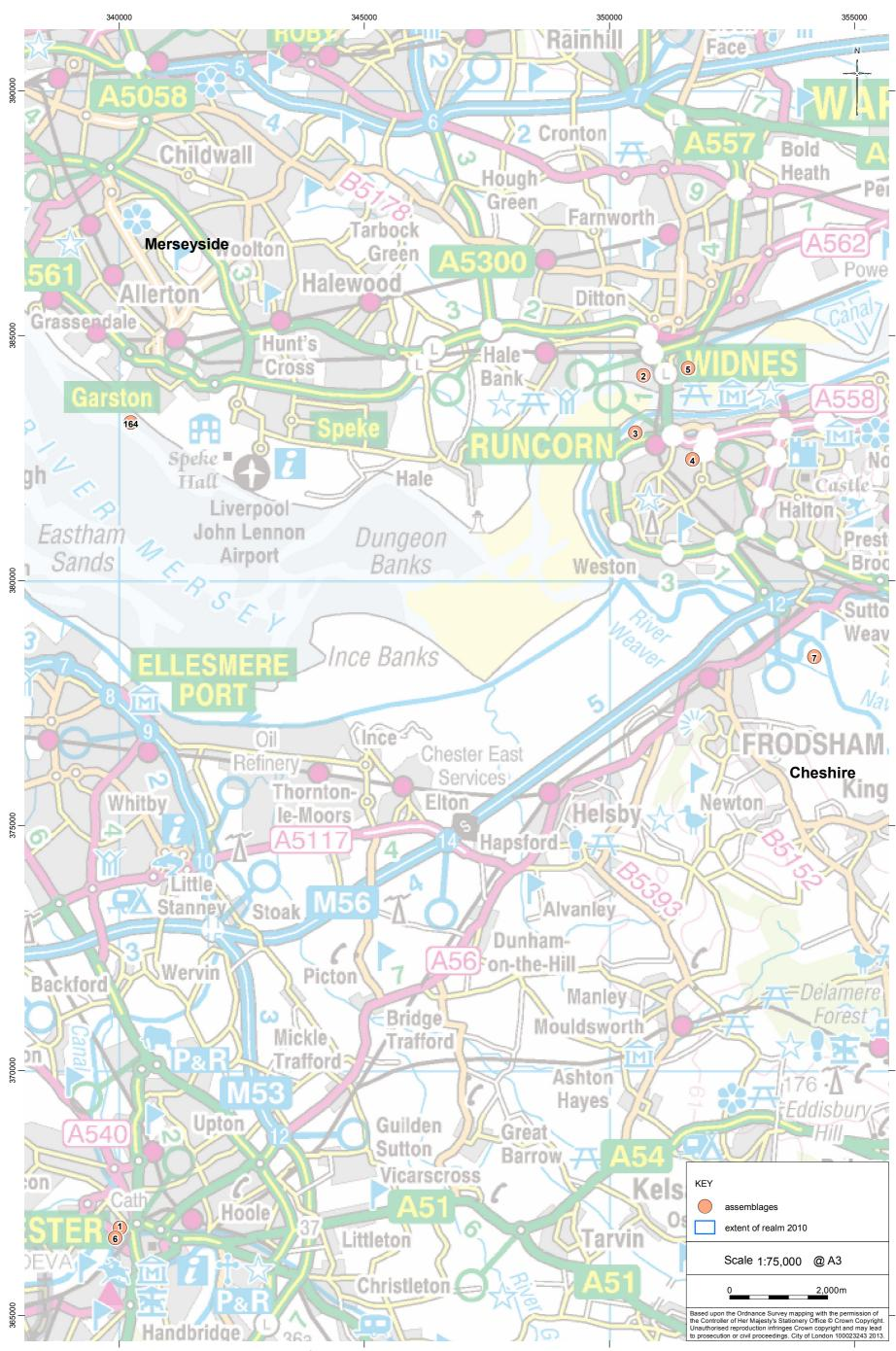


Fig 3k Assemblage distribution: Merseyside and Cheshire

MULTI1165HEA11#03k

Hulk Assemblages: Assessing the national context © MOLA 2013

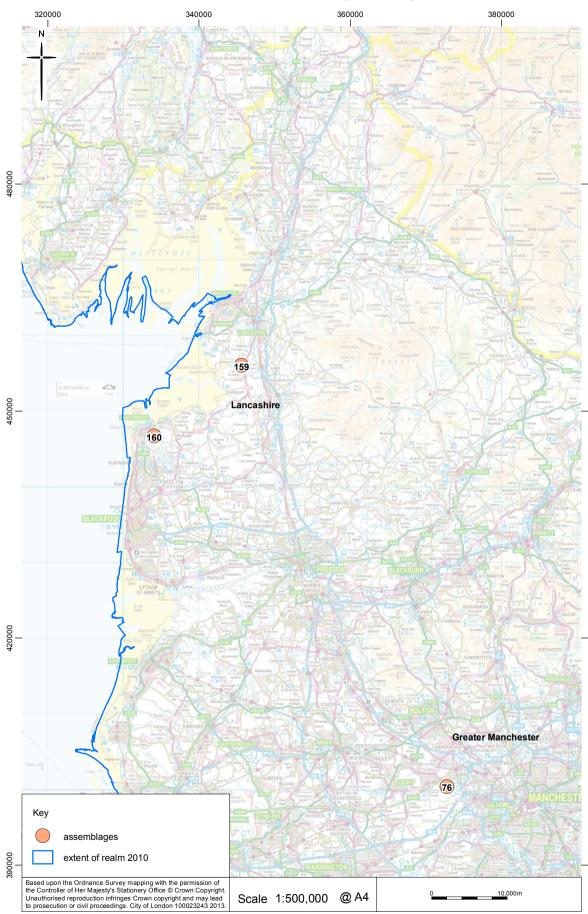
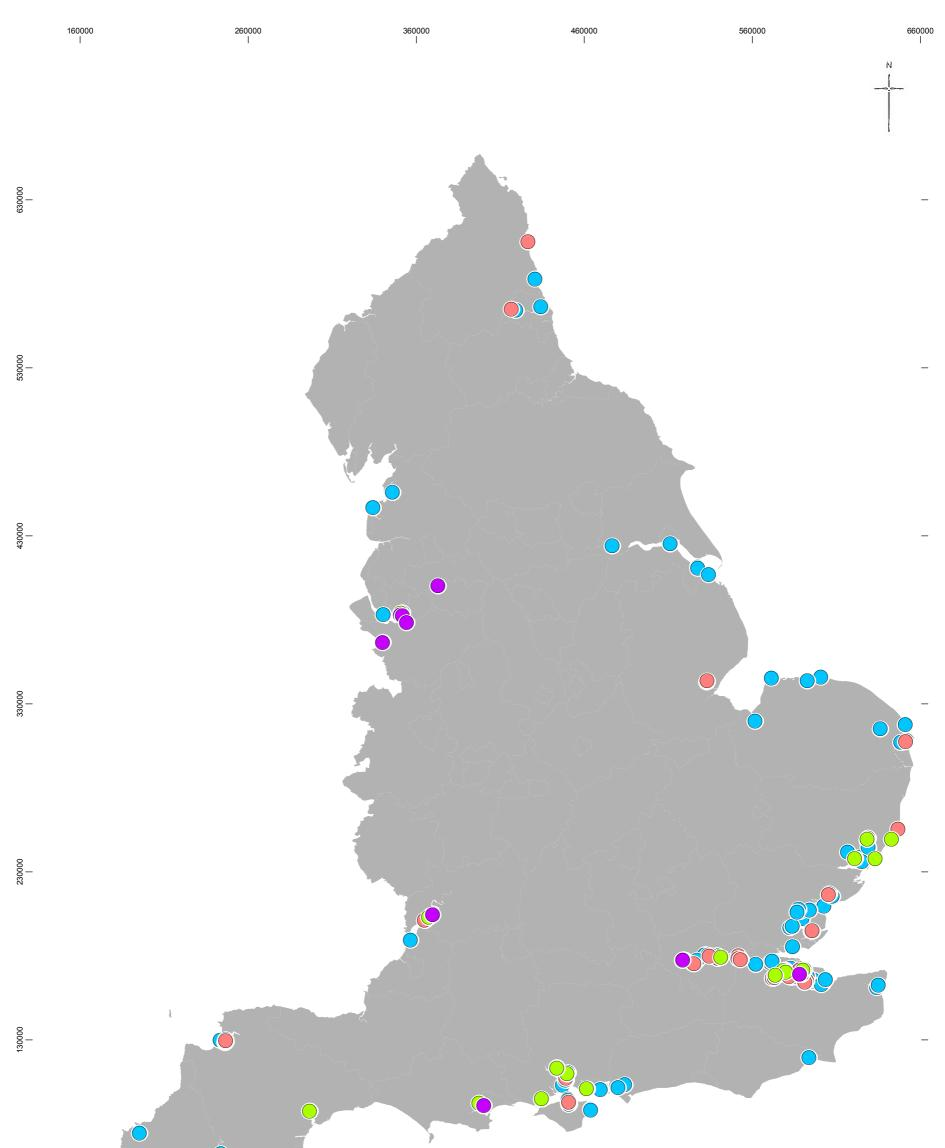



Fig 3I Assemblage distribution: Lancashire and Greater Manchester



L

T





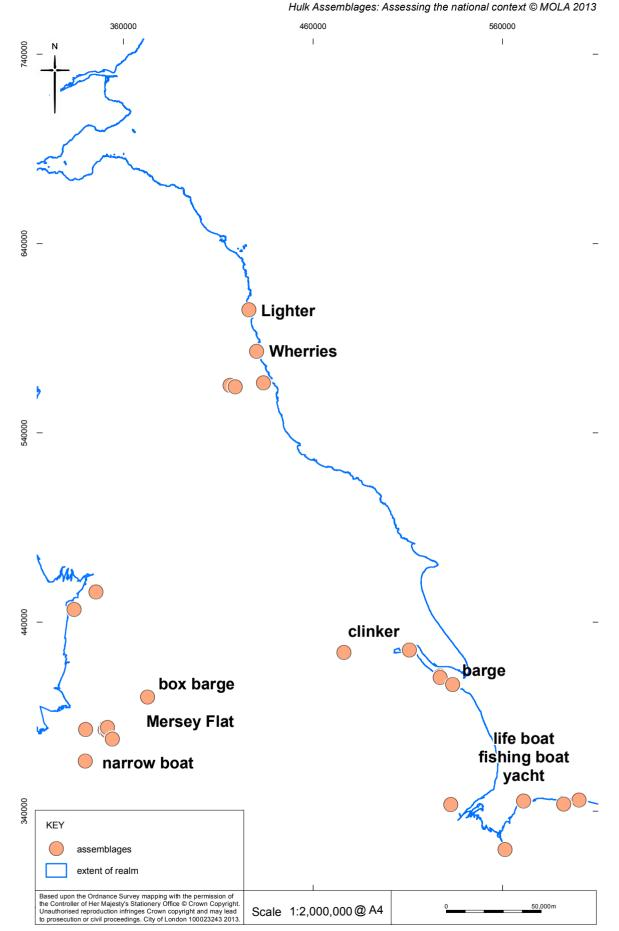


Fig 5a Vessel types

Hulk Assemblages: Assessing the national context  $\textcircled{\mbox{\sc ontext}}$  MOLA 2013

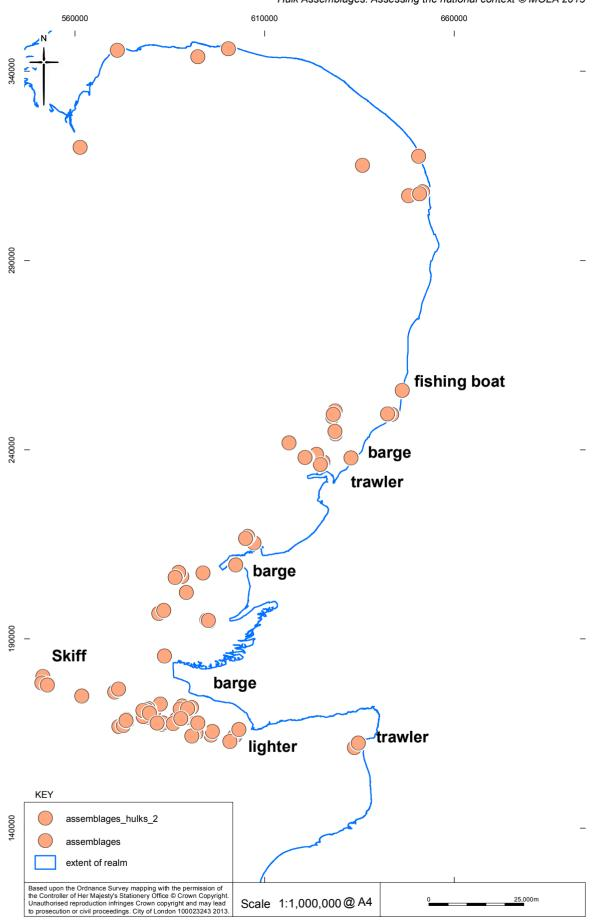
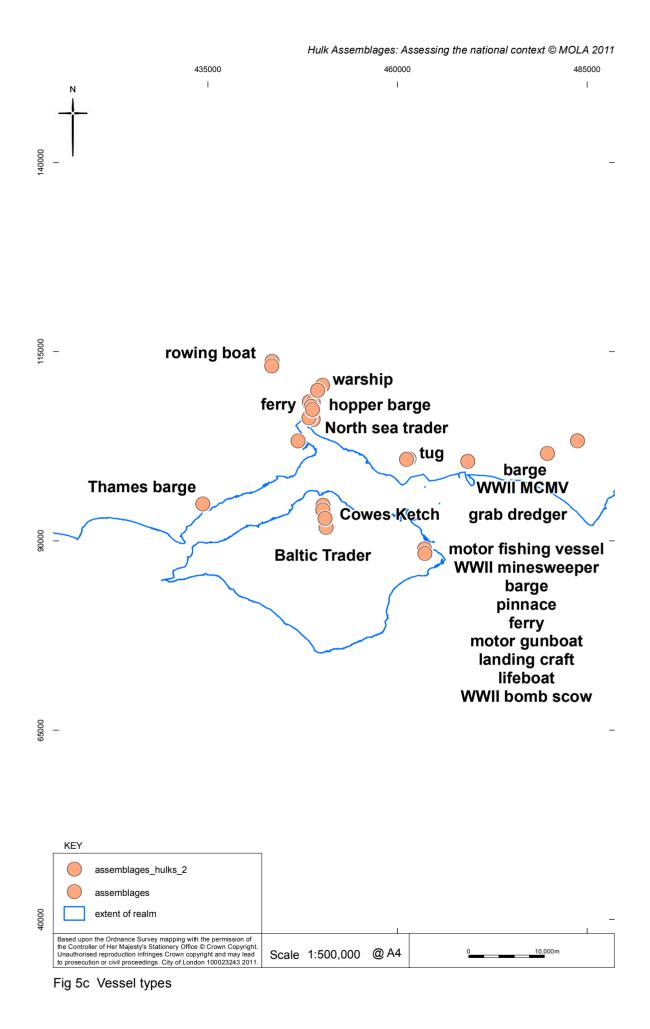


Fig 5b Vessel types



Hulk Assemblages: Assessing the national context © MOLA 2013

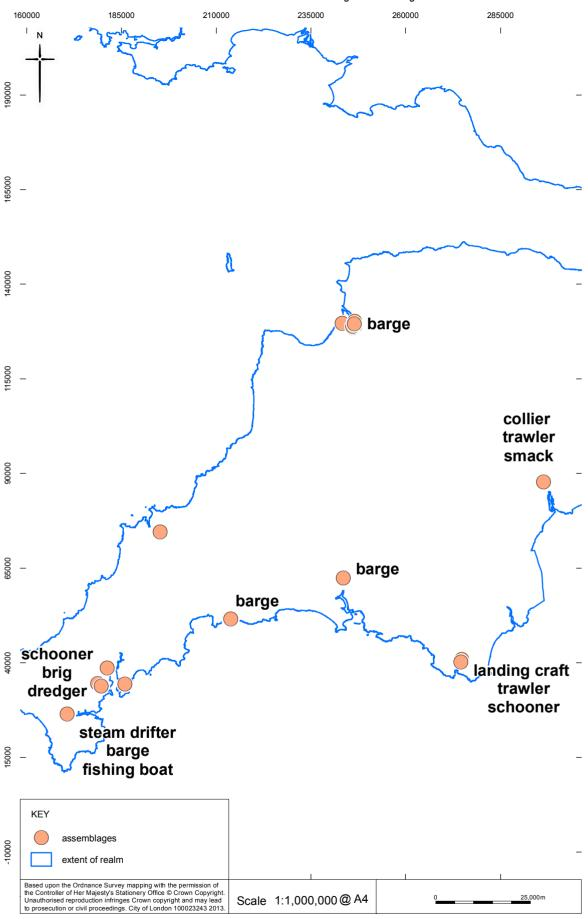


Fig 5d Vessel types

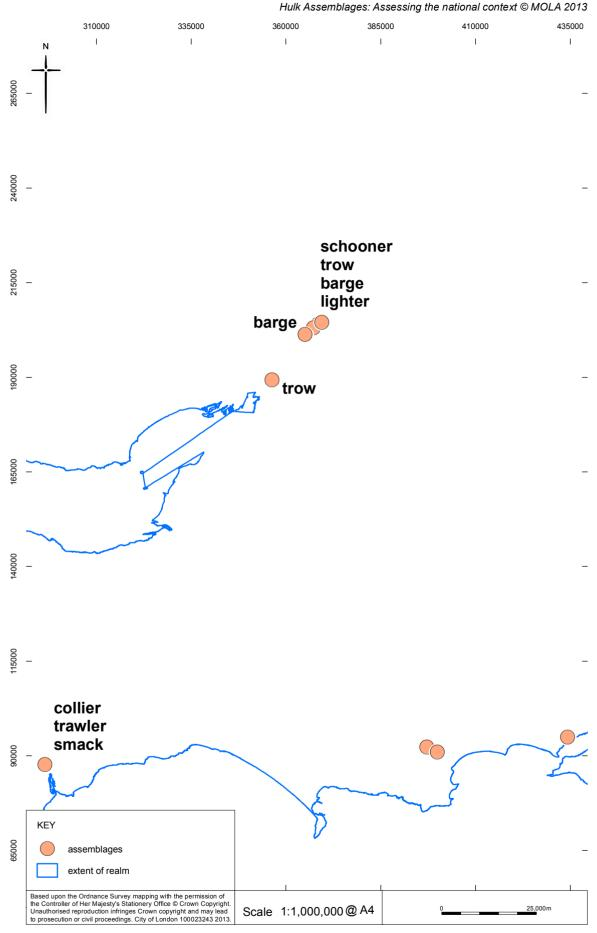


Fig 5e Vessel types

# 7 Appendix 1: Table of assemblages

7.1.1 The table below has the results from both stages of the Hulks assessment (Hulks Parts One and Two combined; results from Part Two are shaded in grey).

Map number	Location/name	No. in assemblage	County	Easting	Northing	NRHE Assemblage No.	HER reference	NRHE vessel records	Broad date of assemblage	Any additional dating/vessel name information	Vessel types	Materials
1	Canal boats in North Basin, Chester	10	Cheshire	340010	366790	1527054	5020; MCH15369		Post Medieval	five of the boats could be dated : Linnet (1835), Coronet (1863), John (1864), Onward (1869), Herbert (1872)	Mersey flats	unknown
2	Mersey Flats at Widnes West Bank Dock	20	Cheshire	350690	384190	1527050	5010; MCH15357		Post medieval	most intact boat: Sir Robert Peel (1843)	Mersey flats	wooden
3	Mersey Flats at Old Basin and Bridgewater Canal locks, Runcorn	37	Cheshire	350530	383020	1527046	5006; MCH15352		Post medieval	19th to 20th C	Mersey flats	wooden
4	Mersey Flats at Big Pool, Runcorn	42	Cheshire	351690	382470	1527042	5003; MCH15350		Post medieval	19th to 20th C	Mersey flats	unknown
5	Mersey Flats at Spike Island	>2	Cheshire	351600	384330	1527038	4843; MCH15343		Modern	the Eustace Carey (1905)	Mersey flats	wooden
6	Hulk assemblage of Mersey Flats at the Old Port basin, Chester	>30	Cheshire	339920	366580	1527060	5035; MCH15386		Post medieval	one of the boats (the Earl) registered in 1804	Mersey flats	wooden
7	Boat graveyard at Sutton Locks, Weaver Navigation	>25	Cheshire	354180	378440	1527027	4842; MCH15342		18th C	the flat Daresbury dated to 1772, still used in 1957	canal narrow boats; Mersey flats	wooden
8	N shore of St Gluvias Creek, Penryn	2	Cornwall	178800	34500	1526871	38979		Post Medieval	steam drifter 'Fisher Girl' broken on beach 1947	steam drifter and possible schooner	wooden
9	Penpol Creek	2	Cornwall	181285	38656	1526877	38883; 38884		Modern	1906	dredger	unknown
10	Percuil River	2	Cornwall	185985	34321	1526880	50717.10; 50717.20;		Post medieval		unknown	wooden
11	Cant Cove, St Minver	3	Cornwall	195300	74650	1526874	50624		Post Medieval		unknown	probably wooden
12	Pont Pill 1 (NE of Pengegon)	3	Cornwall	213640	51570	1526977	39331; 39333; 39334		Post Medieval		barge	one wooden
13	South east of Cargreen, River Tamar	3	Cornwall	243600	62400	1526865	50027		Modern		barge	unclear if wood or metal
14	Pont Pill 2	5	Cornwall	213890	51600	1526981	39335; 39336; 39337; 39338; 39339		Post Medieval		unknown	wooden
15	south-east of Ponsharden	5	Cornwall	179700	33850	1526868	38977		Post Medieval	Louise (1877), Volant (1941), Lord Landsdown, Emma, Lady Margaret	schooner, brigantine, rye ketch, Plymouth barge, Thames Barge	unknown
16	Gweek Quay	2	Cornwall	170715	26530	1526973	140274; 140275		Post Medieval		barge; fishing vessel	unknown
17	Westward Ho!	2	Devon	243260	129760	to add	58099		Post Medieval		unknown	wooden
18	River Torridge, between Northam and Westleigh	3	Devon	246150	128560	1527304	58145	1518356; 1518368; 1518373	unknown		barges	wooden
19	River Torridge, n-w of Westleigh	3	Devon	246640	129090	1527307	58147	1518411; 1518412; 1518416	unknown		barges	wooden
20	Appledore	3	Devon	246520	130260	no ref	54946; 54948		Modern		carvel built	wooden

Map number	Location/name	No. in assemblage	County	Easting	Northing	NRHE Assemblage No.	HER reference	NRHE vessel records	Broad date of assemblage	Any additional dating/vessel name information	Vessel types	Materials
21	Wareham Point	3	Devon	274820	40890	no ref	68097; 68098		Modern		landing craft, trawler	unknown
22	East side of Exe Estuary	3	Devon	296650	87750	no ref	71160		Modern		collier, trawler, smack	unknown
23	River Torridge, north of Snuffy Corner	4	Devon	246050	128845	832360	66189/53865	832360	Modern	19th C	carvel built	wooden
24	River Torridge, Appledore Shipbuilding Yard	5	Devon	246506	129544	832364	53867; 53866	832364	Modern		unknown	wooden
25	Tosnos Point, Kingsbridge Estuary	6	Devon	274550	40280	no ref	68099; 68100; 68101; 68102; 68103; 68104		Post Medieval	Rose of Devon schooner (1869) converted into a yawl 1871; trawler Rulewater (1917) converted into yacht 1950 ; Yawl Cresta (1902); Racing Cutter Lverna (1890)	trawler, schooner, yawl, racing cutter, fibreglass vessel	unknown
26	Exe Estuary	12	Devon	296430	87750	no ref	71159		Modern		keels	unknown
27	Holes Bay, Poole, east of Woodlands Avenue	2	Dorset	399750	91070	1527080	MDO25072; 25073		Modern	1950-2000	unknown	unknown
28	Lytchett Bay, Poole (east)	4	Dorset	397550	92390	1527075	MDO25082; 25184; 25185; 25186		Modern	1950-2000	unknown	unknown
29	Lytchett Bay, Poole (west)	12	Dorset	397170	92440	1527078	MDO25187; 25188; 25191; 25193; 25194; 25195; 25196; 25197; 25198; 25199; 25200; 25202;		Modern		unknown	unknown
30	Holes Bay, Poole	22	Dorset	399925	91015	1527083	MDO25050; 25051; 25052; 25053; 25054; 25055; 25056; 25057; 25058; 25059; 25060; 25061; 25062; 25063; 25064; 25065; 25066; 25067; 25068; 25069; 25070; 25071		Modern		unknown	unknown
31	North east of Bradwell disused airfield	2	Essex	602400	209600	1526645	MEX32621		unknown		unknown	unknown
32	Clementsgreen Creek	2	Essex	582050	196820	1526658	MEX1031598		unknown		unknown	unknown
33	east of overland point, Wallasea Island	2	Essex	595500	194700	1526648	MEX41714		unknown		unknown	unknown
34	Leigh Creek, Southend-on- Sea	2	Essex	583640	185550	832404		832404	unknown		barges	unknown
35	Maylandsea	2	Essex	589400	202300	1526676	MEX1035421		unknown		unknown	unknown
36	Mersea Stone	2	Essex	607240	215470	1526643	MEX31404		unknown		unknown	unknown
37	Northey Island	2	Essex	588200	206600	1526661	MEX1033407		unknown		unknown	unknown
38	Upper Collins	2	Essex	593800	207400	1526655	MEX1031365		unknown		unknown	unknown
39	Wrecks NW of Stow Creek	2	Essex	583400	197600	1526652	MEX41953		unknown		unknown	unknown
40	East of Garndeness point, Wallasea island	3	Essex	594780	195080	1526638	MEX31387		unknown		unknown	unknown
41	Heybridge Basin	3	Essex	587300	207700	1526679	MEX1035424		unknown		unknown	unknown

Map number	Location/name	No. in assemblage	County	Easting	Northing	NRHE Assemblage No.	HER reference	NRHE vessel records	Broad date of assemblage	Any additional dating/vessel name information	Vessel types	Materials
42	East of Maldon Leisure Centre	4	Essex	586400	206300	1526636	37960; 37964; 37968; 37971		unknown	British Lion, Mamgu, Pretoria, William Cleverly	barges	unknown
43	Rat Island	4	Essex	605500	217100	1526669	MEX1035418		unknown		unknown	unknown
44	Pewitt Island	6	Essex	605045	216505		Possible the same as MEX1035420, but incorrect grid ref		unknown			
45	West of Overland point, Wallasea Island	>4	Essex	595200	195000	1526640	MEX31389		unknown		unknown	unknown
46	Marshfield Timber Ponds, Hinton	2	Gloucs	368135	203840	1389853	26100	1389853	Post Medieval		barges	unknown
47	Marshfield Timber Ponds, Hinton	3	Gloucs	368330	203920	1389862	26102	1389862	Post Medieval		barges	unknown
48	S end of Marshfield Timber Pond	5	Gloucs	368110	203625	1389865	26103	1389865	Post Medieval		barges	unknown
49	SE of Lydney Harbour	6	Gloucs	364860	201280	1002183	26111	1002183	Post Medieval		barges	unknown
50	N end of Marshfield timber ponds, Hinton	7	Gloucs	368480	204040	1389860	26101	1389860	Post Medieval		barges	unknown
51	Sharpness Canal	16	Gloucs	367260	203075	1526859	9528		Modern		barges	unknown
52	Purton	>80	Gloucs	369500	204500	1389847	9525	1389847	Post Medieval		boats; barges	unknown
53	South of Lydney Harbour	>2	Gloucs	365100	201300	1526845	9500		Post Medieval	The Canterbury	trows	unknown
54	Brentford, slipway at end of River Brent	2	Greater London	518120	177450	1527219	TAS FHL09 A104; A115		Post Medieval		barge?	unknown
55	Greenwich, Bay Wharf	2	Greater London	539000	179220	1527273	TAS FGW07 A112; A113		Post Medieval		boat	Iron
56	Greenwich, Blackwall Point	2	Greater London	538870	180260	1527270	TAS FGW09 A122; A123		Post Medieval		boat	unknown
57	Greenwich, Ordnance Wharf	2	Greater London	538780	180140	1527267	TAS FGW09 A109; A114		Post Medieval		unknown	wooden
58	Kings Reach, Lambeth	2	Greater London	531300	180560	1527250	TAS FSW10 A106; A107		Post Medieval		unknown	unknown
59	N bank of Thames, east of Blackfriars Bridge	2	Greater London	531920	180800	1527253	TAS FCY01 A102; A104		Post Medieval		boat; barge	clinker;
60	Southwark, Barnard's Wharf	2	Greater London	536680	179560	1527265	TAS FSW08 A118; A120		Post Medieval		barge	unknown
61	Tower Stairs	2	Greater London	533280	180540	1527256	TAS FCY04 A106; A109		Post Medieval		unknown	unknown
62	Brentford, Brentford Ait east	3	Greater London	518640	177820	1527229	TAS FRM22 A117; A118; A119		Post Medieval		boats	unknown
63	Cheyne Walk	3	Greater London	526810	177420	1527245	TAS FKN01 A101; A109; A115		Post Medieval		barges; boat	unknown
64	Oliver's Island, Strand on The Green, Hounslow	3	Greater London	519430	177640	1527232	TAS FHL12 A102; A103; A107		Modern		unknown	metal and wooden
65	Southwark, Hanover Stairs	4	Greater London	535390	180050	1527262	TAS FSW03 A103; A105; A116; A149		Post Medieval		house boat; boats; barge	carvel built
66	Wharfs, Putney	4	Greater London	524460	175500	1527235	TAS FWW04 A105; A106; A109; A110		Post Medieval		boats; barge	wooden
67	Havering, Erith Reach	5	Greater London	551540	180090	1527285	TAS FHV05 A103; A104;		Post Medieval		unknown; barges	unknown; concrete

Map number	Location/name	No. in assemblage	County	Easting	Northing	NRHE Assemblage No.	HER reference	NRHE vessel records	Broad date of assemblage	Any additional dating/vessel name information	Vessel types	Materials
							A105; A108;					
68	Bexley, West Street, Erith	6	Greater London	551270	178360	1527282	A111 GLHER MLO75807		Post medieval	1820-1860	barges	unknown
69	Bexley, The Saltings	7	Greater London	552940	178000	1527293	GLHER MLO98252; 98254; 98261; 98262; 98264; 98265; 98266; FBX15 A101; A102; A103; A113; A114; A115; A116		18th C	end of 18th century to modern	barges; skiffs; boats	unknown
70	Greenwich, Piper's Wharf	7	Greater London	539100	178620	1527276	TAS FGW06 A102; A103; A104; A105; A106; A108; A109		Post medieval		boat; barges	carvel
71	Southwark, Reeds Wharf	8	Greater London	534100	179900	1527259	TAS FSW01 A144; A145; A150; A151; A152; A153; A169; A170		Post medieval		barges; pontoon	unknown; wooded
72	Wandsworth Park	9	Greater London	524890	175370	1527238	TAS FWW05 A110; A111; A112; A113; A114; A115; A120; A121; A125		Post medieval		barges; boats	unknown
73	Broken Campshed, Bexley	10	Greater London	552690	177900	1527290		025339; 1025340; 1025342; 1025345; 1025346; 1025346; 1025347; 1025348; 1025349; 1025350; 1025351	unknown		barges	unknown
74	Greenwich, Durham Wharf	13	Greater London	540950	179180	1527279	TAS FGW14 A305; A306; A308; A313; A315; A316; A318; A319; A325; A329; A330; A331; A333	1020001	Post medieval		barge	wooden and metal
75	Brentford, Lots Ait and western part of Brentford Ait	23	Greater London	518380	177700	1527225	TAS FHL10 A105; A106; A107; A108; A109; A110; A111; A112; A113; FRM22 A120; A123; A124; A125; A126; A127; A128; A129; A130; A131; A132; A133; A134; A135		Post medieval		boats; barges	clinker built; unknown; wooden

Map number	Location/name	No. in assemblage	County	Easting	Northing	NRHE Assemblage No.	HER reference	NRHE vessel records	Broad date of assemblage	Any additional dating/vessel name information	Vessel types	Materials
76	Booth's Hall Road, Boothstown	24	Greater Manchester	372795	400410	to add	883.1.0		Modern	20th C	5 early box barges, 2 inspection boats, 1 narrow boat, 1 narrow or box barge, 14 wide barges	
77	Langstone Harbour	2	Hampshire	469293	100565	1526715	27974; 27976		Modern	1941	tug; grab dredger	unknown
78	Forton Lake, E end	3	Hampshire	461575	100860	1526686	59222; 53065; 59217		Post Medieval		barges; carvel built; Second World War MCMV (Mine Counter Measures Vessel	wooden
79	North of West Itchenor	3	Hampshire	479747	101618	911260	These are in Chichester Harbour. Need survey details from HWTMA.	911260	unknown			
80	Forton Lake, W end	19	Hampshire	461200	100800	1526681	53066; 53067; 53068; 53069; 53070; 53071; 53073; 53074; 57860; 57861; 57862; 57866; 57869; 57872; 57874; 57876; 57878; 57879; 60108		Post Medieval	Post Medieval to Modern; 1939- 45	Motor fishing vessel; WWII minesweeper; barges; pinnaces; ferries; motor gunboats; landing craft; lifeboats; WWII bomb scow;	wooden; iron; steel
81	River Hamble, Bunny Meadows	3	Hampshire	448900	108310	1526729	55491; 55492; 55594		Post Medieval		lifeboat	wooden and iron
82	River Hamble, Hamble Common	3	Hampshire	448365	106250	1526744	55565; 55566; 55569		unknown		unknown	unknown
83	River Hamble, Satchell Marsh	6	Hampshire	448640	107790	1526735	55512; 55514; 55515; 55516; 55517; 56040		Post Medieval		one hospital ship or North Sea trader	wooden
84	River Hamble, Bunny Meadows South	7	Hampshire	448840	107370	1526738	55495; 55595; 55607; 56033; 56034; 60057		Modern	1914-1945	warships; fishing boat; motor minesweeper	iron; wooden
85	Lymington Harbour	12	Hampshire	434340	94907	1526718	27701; 58146		Modern	1960-1980	mooring barges; pontoons; dingy	wooden; metal; aluminium; glass reinforced.
86	River Hamble, Warsash Harbour	2	Hampshire	448910	106060	1526741	55568; 56078		Post Medieval		unknown	wooden
87	Ashlett Creek, Fawley	2	Hampshire	446930	103235	1526721	27889; 27890		Modern		unknown	unknown
88	River Hamble, Badnam Creek	2	Hampshire	448380	108370	1526732	42510		Post Medieval	the Five Sisters (1891-1980) and Sandringham (1900-1969)	Ferry; Thames barge	wooden and metal

Map number	Location/name	No. in assemblage	County	Easting	Northing	NRHE Assemblage No.	HER reference	NRHE vessel records	Broad date of assemblage	Any additional dating/vessel name information	Vessel types	Materials
89	River Hamble, NE of M27, west of Oaken Copse	3	Hampshire	450124	110536	1526726	18094; 56035; 18060		Medieval; 20th C	Grace Dieu 1418-1439; another wreck possibly Holigost (1414)	large ship	wooden; clinker
90	River Hamble, NE of Bursledon Bridge	18	Hampshire	449504	109899	1527144	42536; 55520; 55539; 55540; 55541; 55542; 55543; 55544; 55545; 55546; 55547; 55709; 56045; 56046; 57136; 57138; 57139; 57140	1371138; 1371143; 1371148; 1371149; 1371188; 1371196; 1371197; 1371203	Modern	20th C	hopper barges; crane barge; Thames barge; seaplane towing tender; ordnance barge; landing assault craft	wooden; iron
91	River Medina, near E Cowes Cemetery	2	IOW	450210	94700	1526778	IOW: 5228; 5229		unknown		unknown	unknown
92	River Medina, Wight Marina	2	IOW	450860	91920	1526801	IOW: 4782; 5222; 10692; Hants: 28128; IWSMR 6086;EIW163		Modern	20th C	one Baltic Trader; others unknown	unknown
93	Medina Cement Works	3	IOW	450590	91800	1526797	IOW: 5173; 5174; 5175		unknown		unknown	unknown
94	River Medina, South of Werrar	3	IOW	450610	92230	1526792	IOW: MIW4781; 5165; 5166		Post Medieval		one cowes ketch;	carvel built; iron; clinker
95	River Medina, Somerton	4	IOW	450180	94070	1526783	IOW: 5211; 5212; 5213; 5225		unknown		unknown	carvel
96	River Medina, Pinkmead	5	IOW	450490	92970	1526788	IOW: MIW5168; 5169; 5170; 5171		unknown		unknown	unknown
97	St Helens Duver, Bembridge Harbour	2	IOW	463570	88950	1526805	IOW: 4833; 4834		Modern		unknown	unknown
98	Bembridge Harbour	3	IOW	463640	88360	1526810	IOW: 5066; 5067; 5068		Modern		unknown	unknown
99	Buttercrock Wharf Marina	2	Kent	578730	171250	1526372	17752; 17756		Modern	1910-1980	unknown	unknown
100	Conyer Creek, Conyer	2	Kent	595910	164640	1526369	17800; 17803		Post Medieval	pre 1946	barges	wooden; steel
101	Conyer Creek, creek mouth	2	Kent	596190	165625	1525853	14729; 14728;	1025215; 1025214	Pre 1961		barges	unknown
102	Folly Point, South of Hoo Fort	2	Kent	579690	170220	1526406	17765; 18792		Modern		barge; Barge/lighter	concrete; unknown
103	Higham Creek, Kent	2	Kent	570525	176035	1525610	14886; 14887	1025417; 1025418	Pre 1961		barges	unknown
104	Hoo Flats	2	Kent	579400	171700	1526379	18033; 18034		Post Medieval		barges	wooden; unknown
105	Kemsley Marshes	2	Kent	592410	166860	1025230		1025230	unknown		possible barges	unknown
106	Kemsley Marshes Sewage Works	2	Kent	592250	167130	1025231		1025231	unknown		possible barges	unknown
107	Ladies Hole Point, the Swale	2	Kent	589375	171915	1526009	18744; 18745		Post Medieval	unknown, but pre-2000	barges	unknown
108	Lower Halstow north of Wharf	2	Kent	586030	167620	1526988		1025128; 1025129	unknown		possible barges	unknown
109	Milton Creek, Church Marshes east	2	Kent	591632	164889	1525843	18131;		Post Medieval		barges	wooden
110	Murston Industrial Estate	2	Kent	591580	164790	1025234		1025234	unknown		possible barges	unknown

Map number	Location/name	No. in assemblage	County	Easting	Northing	NRHE Assemblage No.	HER reference	NRHE vessel records	Broad date of assemblage	Any additional dating/vessel name information	Vessel types	Materials
111	Nagden Marshes, Swale	2	Kent	602150	164340	1025250		1025250	unknown		possible barges	unknown
112	North of Hoo Fort	2	Kent	579400	170570	1526367	12938; 14634	900697; 1025120	Pre 1986		barges	iron; unknown
113	North of pontoons, Gillingham	2	Kent	578090	169660	1526365	14828;	1025358; 1025359	Pre 1985		barges	unknown
114	Oare Marshes	2	Kent	601670	163930	1525923	14766; 14768	1025252; 1025254	Pre 1985		barges	unknown
115	Otterham Creek, southern end	2	Kent	582740	167470	1526984		1025175; 1025176	unknown		barges	unknown
116	Shepherds Creek	2	Kent	588530	172460	1525964	14782; 14783;	1025298; 1025299	Pre 1961		barges	unknown
117	Windmill Hill Caravan Park, Otterham Creek	2	Kent	582960	167450	831759		831759; 1025177; 1025178	unknown		craft; barges	unknown
118	Woodgers Wharf	2	Kent	583170	167910	1527090		1025179; 1025180	unknown		possible barges	unknown
119	Cuxton Brickfield	3	Kent	571820	166950	1527103		1025374; 1025375; 1025376	unknown		barges	unknown
120	East of Halstow Creek, Barksore Marshes	3	Kent	586846	168893	900654		900654	unknown		barges	unknown
121	Isle of Harty, Leysdown	3	Kent	603280	166050	1526361	14777;	1025292; 1025293; 1025294	Pre 1961		barges	unknown
122	Milton Creek, Church Marshes west	3	Kent	591472	164856	1525848	18130;		Post Medieval		barges	unknown
123	Oare	3	Kent	600850	162960	1525913	14769; 14771; 14772	1025255; 1025257; 1025258	Pre 1961		barges	unknown
124	Robins Creek, Gravesend	3	Kent	561800	175000	1527138	MKE 14822; 14823; 14824	1025352; 1025353; 1025354	Pre 1961		barges	unknown
125	West of Hoo Marina, Gull Down Plantation	3	Kent	577790	171200	1526335	14637; 14638; 14639;	1025123; 1025124; 1025125	Pre 1961		barges	unknown; one wooden
126	West of pontoons, Gillingham	3	Kent	577930	169600	1527096	14825;	1025355; 1025356; 1025357	Pre 1961		barges	unknown
127	Wouldham Marshes, west of CTRL	3	Kent	572190	166790	1527093		1025295; 1025296; 1025297	unknown	Alan, Pimlico, Violet	barge	unknown
128	Cliffe Creek, Kent	4	Kent	571470	176810	1525830	14893; 14892; 14894; 14895	1025423; 1025424; 1025425; 1025425; 1025426	Pre 1967		barges	unknown;
129	Darnet Ness	4	Kent	580650	170605	1526356	14719; 14720; 14721; 14722	1025205; 1025206; 1025207; 1025208	Pre 1990		lighters; barge	concrete; unknown
130	East of Gillingham Marina	4	Kent	578290	169525	1526054	18816; 14830; 14831; 14832	1025360; 1025361; 1025362	Pre 1985		lighter; barges	concrete; unknown
131	Medway Bridge Marina (end of Manor Lane)	4	Kent	572860	167110	1527107		1025377; 1025378; 1025379; 1025380 (check on	unknown		barges	unknown

Map number	Location/name	No. in assemblage	County	Easting	Northing	NRHE Assemblage No.	HER reference	NRHE vessel records	Broad date of assemblage	Any additional dating/vessel name information	Vessel types	Materials
								GIS).				
132	Oakham Ness Jetty	4	Kent	582490	172790	1527132		900731; 1025334; 1025335	unknown	Silica, Miranda	barges	unknown
133	Sharp's Green	4	Kent	580670	168700	1526089	17771; 14671; 14672; 14673	1025157; 1025158; 1025159	Pre 1985		sailing yacht; barges	unknown
134	Shepherds Creek, Chetney Marshes	4	Kent	588254	172408	900724		900724	unknown		craft	unknown
135	Cuxton Industrial Estate	5	Kent	571590	166830	1527099		1025370; 1025372; 1025366; 1025367; 1025369 (check this on GIS).	unknown		barges	unknown
136	Gillingham Marshes	5	Kent	578850	169265	1526099	19187; 19188; 19189; 19191; 19192	900674; 1025363; 1025363; 1025363; 1025363; 1025363; 1025363	Pre 1961		lighters; barge	unknown
137	Loading Hope Reach	5	Kent	590020	171500	1525977	14707; 14708; 14808; 14809; 14756;	1025193; 1025194; 1025324; 1025325; 1025242	Pre 1990		barges	unknown
138	Lower Halstow	5	Kent	585930	167720	1526343	18242;	1025126;	Post Medieval		barges	unknown
139	Milton Creek (west end), Sittingbourne	5	Kent	590650	164380	1526119	14751; 14754; 14749; 14750; 14755;	1025235; 1025236; 1025237; 1025240; 1025241	Pre 1961		barges	unknown
140	Near Sewage Works, Hoo Flats	5	Kent	579260	171660	1526376	18035;		Post Medieval		barges	wooden
141	Rochester Hathaway Court	5	Kent	573820	168240	1527118		1025393; 1025394; 1025395; 1025397; 1025398	unknown		barges	unknown
142	West of Gillingham Marina	6	Kent	578040	169500	1526081	18196; 18197		Post Medieval		barges	unknown;
143	Medway Bridge Marina	7	Kent	572740	167170	1527113		1025381; 1025382; 1025383; 1025385; 1025386; 1025387; 1025388	unknown		barges	unknown
144	Milton Creek, Church Wharf	8	Kent	591940	165180	1525850	14732; 14733; 14734; 14736; 14737; 14738; 14735; 18108	1025218; 1025219; 1025220; 1025221; 1025222; 1025223; 1025223; 1025224; 900610	Pre 1946		barges	unknown

Map number	Location/name	No. in assemblage	County	Easting	Northing	NRHE Assemblage No.	HER reference	NRHE vessel records	Broad date of assemblage	Any additional dating/vessel name information	Vessel types	Materials
145	Rochester north of Yacht Club	8	Kent	573550	168760	1527135		1025408; 1025409; 1025410; 1025411; 1025412; 1025413; 1025414	unknown		barges	unknown
146	Stangate Creek	9	Kent	587720	171490	1525940	14797; 14798; 14799; 14792; 14791; 14790; 14793; 14794; 19875;	1025306; 1025307; 1025308; 1025309; 1025310; 1025313; 1025314; 1025315	Post medieval	remains of Kingfisher barge built in 1899	barges	one wood and iron
147	east of Buttercrock Wharf Marina	10	Kent	578880	171350	1526429	17754 (2); 17755; 19713; 19722; 19728; 19729; 19732; 19734; 19735		Post Medieval		barges; lighter	unknown; wooden; iron
148	Milton Creek, Sittingbourne	10	Kent	590840	164430	1526106	18261; 18265		Post Medieval		barges	unknown
149	Breakwater, by Short Reach, Hoo	11	Kent	577940	171080	1526410	17751;		Modern		lighter	concrete
150	Queenborough	11	Kent	590730	171925	1525619	18065; 19818; 18066; 19817; 18067; 18070; ; 18068; 14497; done: 18069; 14757; 14758	971015; 1025243; 1025244	Pre 1961	possibly includes Spritsail barge, built in 1879	barges; boat	unknown; wooden; iron
151	East of Hoo Fort	12	Kent	579630	170490	1527141	12932; 14625; 14626; 14627; 14629; 14630; 14631; 14632; 14896; 14897; 18795; 19681;	900691; 1025111; 1025112; 1025113; 1025115; 1025116; 1025116; 1025118; 1025118; 1025427; 1025428	Pre 1985	pre 1990, pre 1985; Post Medieval	unknown; barges; lighter	wooden; unknown; concrete
152	Bedlams Bottom, Kent	17	Kent	589120	169150	1525841	14654; 14655; 14656; 14657; 14658; 14659; 14660; 14661; 14662; 14663; 14646; 14647; 14648; 14650; 14651; 14652; 14653	1025140; 1025141; 1025142; 1025143; 1025144; 1025145; 1025146; 1025146; 1025147; 1025148; 1025132; 1025133; 1025134; 1025136; 1025137; 1025138; 1025139	Pre 1961		barges	unknown

Map number	Location/name	No. in assemblage	County	Easting	Northing	NRHE Assemblage No.	HER reference	NRHE vessel records	Broad date of assemblage	Any additional dating/vessel name information	Vessel types	Materials
153	Rochester Yacht Club	19	Kent	573420	168520	1527126		1025399; 1025400; 1025401; 1025402; 1025403; 1025404; 1025405; 1025406	unknown		barges	unknown
154	Shipbreakers Yard, w of Queenborough	19	Kent	589700	171645	1527321	14700; 14701; 14702; 14703; 14709; 14711; 14712; 14713; 14714; 14715; 14801; 14802; 14803; 14804; 14811; 14812; 14814; 14815; 14816;	1025186; 1025187; 1025187; 1025188; 1025195; 1025197; 1025197; 1025199; 1025200; 1025201; 1025301; 1025317; 1025318; 1025320; 1025320; 1025320; 10253231; 1025331; 1025332	Pre 1967		barges	unknown
155	Barksore Marshes	26	Kent	587900	169010	1526019	14664; 14665	900655; 1025150; 1025151; 1025152; 1025152; 1025153	Pre 1961		barges	concrete
156	Bloors Wharf, Lower Rainham	10	Kent	581640	167830	1526350	14675; 14676; 14677; 14678; 14679; 14680; 14681; 14682; 14683; 14684	1025161; 1025162; 1025163; 1025164; 1025165; 1025166; 1025166; 1025167; 1025168; 1025169; 1025169; 1025170	Pre 1961		barges	unknown
157	south-eastern edge of the Isle of Harty	>2	Kent	603203	166086	900618		900618	unknown		craft	
158	Swale, on the western bank at Clay Reach	>2	Kent	592388	167909	900635		900635	unknown		craft	unknown
159	Conder Green	2	Lancs	345640	456040	to add	MLA13384; 30100	909265; 909266;	unknown		unknown	unknown
160	S of Fleetwood Dock	2	Lancs	334045	446727	to add	25231	909256; 1483590	Post Medieval		unknown	unknown
161	Smiths Wharf, Boston	4	Lincs	532830	343450	1527315	MLI97540		Post Medieval		fishing boats	clinker
162	Quay, Boston	5	Lincs	532670	343220	1527318	MLI97538; 97539		Modern		yacht; fishing boats	steel; clinker
163	Haven Bridge, Boston	8	Lincs	532800	343730	1527312	MLI97534; 97536; 97537		Post Medieval		life boats; fishing boat	clinker; wooden
164	Garston Docks	3	Merseyside	340234	383219	to add		892680	unknown			
165	Hemsby Beach	2	Norfolk	650650	317580	1526594	48298; 22884; 46223		Post Medieval	pre 1940	unknown	unknown

Map number	Location/name	No. in assemblage	County	Easting	Northing	NRHE Assemblage No.	HER reference	NRHE vessel records	Broad date of assemblage	Any additional dating/vessel name information	Vessel types	Materials
166	Holme Beach	2	Norfolk	571170	345510	1526588	21961; 21962		Post Medieval		unknown	unknown
167	Breydon Bridge, River Yare	2	Norfolk	651623	308163	1526604	46602; 49128		Modern		unknown	unknown
168	Breydon North Flats	2	Norfolk	648310	307250	1526629	47458; 47459		Post Medieval		unknown	unknown
169	Pinchens Creek, Blakeney Point	2	Norfolk	600450	345960	1526579	46103; 46124		Post Medieval		unknown	unknown
170	Wells-next-the-sea	2	Norfolk	592400	343800	1526591	46059; 46060		unknown		unknown	unknown
171	Lockgate Windmill	3	Norfolk	648040	307090	1526626	47457; 47802; 47803		Post Medieval		unknown	unknown
172	West Lynn	>2	Norfolk	561330	319840	1526583	44526		Modern		unknown	unknown
173	Breydon South Flats, River Yare	>5	Norfolk	650870	307560	1526600	46240; 46241; 46587; 49125; 49298		Post Medieval		unknown	unknown
174	Ranworth Broad	>2	Norfolk	635798	315158	to add	MNF48907		Modern	Modern, post 1960	unknown	unknown
175	Walkworth Harbour	9	Northumber land	426310	605070	to add	23824; 23826; 23827; 23829; 23831; 23832; 23833; 23834; 23835	907647; 907649; 1469582	Modern		boats or lighters	wooden
176	Blyth	3	Northumber land	430456	583073	to add	24130	907643	Pre 1947		unknown	unknown
177	Old Passage, Severn	2	South Gloucs	356380	189420	to add	17038		Pre 1946		trows	unknown
178	River Itchen (west of railway bridge)	8	Southampt on	443500	113700	1526747	S'hants: 2964; 2975		Post Medieval	1850-1945;Post Medieval to Modern	barges	wooden; unknown
179	River Itchen (Northam Bridge)	13	Southampt on	443440	113114	1527324	Hants: 55524; 55526; 55527; 55528; 55529; 55530; 55531; S'hants: 1635; 1725; 1726; 1728; 1729; 1730; 1769; 1770; 1771; 1772; 1773; 1774; 1775; 1776; 2622		Post medieval	19th C; 1920-39; 1901-97; post 1945	barges, rowing boat	wooden; iron; steel
180	Levington Creek	2	Suffolk	623740	238820	1526528	20853		unknown		unknown	unknown
181	Orford Ness west	2	Suffolk	643340	249330	1526487	20822		Modern		unknown	clinker, wood
182	Sleighton Hill	2	Suffolk	625450	236870	1526532	20846		Modern		unknown	wood and others
183	South of Waldringfield	2	Suffolk	628710	244190	1526509	20693; 20694		unknown		boat	unknown
184	Bourne Bridge, River Orwell	3	Suffolk	616420	241850	1526526	20279		unknown		unknown	unknown
185	Orford Ness	3	Suffolk	643500	249400	1526493	20818; 20819		unknown		unknown	wooden and clinker
186	Woodbridge, Ferry Cliff	3	Suffolk	627990	248690	1526445	17226; 20621; 20622		Post Medieval	The Dover Castle 1872; others Post Medieval	barge; boat	wooden
187	Crane's Creek	4	Suffolk	624750	236120	1526443	20886; 19586		Post Medieval	pre 1945	unknown	metal
188	Melton, south of River Deben	4	Suffolk	628500	250020	1526469	19630; 20649		Post Medieval		boat; others unknown	wooden
189	Waldringfield	4	Suffolk	628530	244880	1526519	20706; 20710; 20711		unknown		unknown; boat; cruiser	wooden; carvel; metal
190	Melton, north of River Deben	7	Suffolk	628660	250190	1526476	20650; 20651		Post Medieval		unknown	unknown
191	Slaughden Yacht Club	7	Suffolk	646290	255610	1526498	20401; 20402; 20404; 20405		Modern		fishing boats	clinker built; concrete
192	East of Pinmill,	11	Suffolk	621010	238050	1526438	20912; 20913;		Modern		fishing boats	wood and iron

Map number	Location/name	No. in assemblage	County	Easting	Northing	NRHE Assemblage No.	HER reference	NRHE vessel records	Broad date of assemblage	Any additional dating/vessel name information	Vessel types	Materials
	Chelmondiston						20914					
193	Felixstowe Ferry	12	Suffolk	632740	237830	1526524	20670		Post Medieval		house boat	unknown
194	Pinmill, Chelmondiston	16	Suffolk	620670	237990	1526441	20915; 20916; 20917; 20918		Modern		barges; boats; steamer; motor launch	Iron; wooden
195	Woodbridge, Sun Wharf/Sewage Works	16	Suffolk	628120	249390	1526564	17227; 20626; 20627; 20629; 20632; 20633; 20639; 20641; 20643; 20645; 19631; 19674		Post Medieval		barges; boat	wooden; metal
196	Orford Harbour	>10	Suffolk	642440	249480	1526481	20807		Post Medieval		unknown	unknown
197	Ryton side, Newburn bridge, S side of Tyne	5	Tyne and Wear	416360	565170	EH to add	11986		Modern		wherries	clinker built
198	Northumberland Dock near to Royal Quays	>3	Tyne and Wear	433930	566340	EH to add	12693		Modern		boat	unknown
199	Lemington Gut	>3	Tyne and Wear	419020	564290	EH to add	4959		unknown		boat	Unknown
200	On east bank of river Stour	2	Kent	633,677 .000000	161,287.0 00000	EH to add	MWX43286					unknown
201	At mouth of River Stour	2	Kent	634,743 .000000	162,547.0 00000	EH to add	TR 36 SW 84; TR 36 SW 85			Harvest Moon; Alfred Colebrook	trawler; unknown	
202	On saltings on the edge of the River Rother	2 to 4	East Sussex	593,330 .000000	119,610.0 00000	EH to add	1340205		Modern	river barge Primrose; 20th Century	barge	unknown
203	Chichester	2	West Sussex	483,778 .000000	103,283.0 00000	EH to add	MKM1860; MKM1858		Modern	19th-20th Century	unknown	unknown
204	North of West Itchenor	>5	West Sussex	479,799	101,585.0 00000	Same as No. 79 plus extra vessels	MKM1543; MKM1544; MKM1565		Modern	19th-20th Century	unknown	unknown
205	Goxhill Foreshore			510,926	425,309.0			MLS22406; MLS22407; MLS22408;				
		4 to 7	North Lincs		00000	EH to add		MLS22409	unknown		unknown	unknown
206	By entrance londge of Sandhall Park on foreshore	2	East Riding of	476,400	424,100.0		19544		Madara	20th contury	aliakar	
207	of Rver Ouse WNW of Grimsby Royal Dock	3	Yorkshire North East Lincs	.000000 527,233 .000000	00000 411,567.0 00000	EH to add EH to add	1000/10/0; 1000/09/0	1532769; 908333	Modern	20th century Post Medieval to 20th Century	clinker	unknown
208	Rennie's Lock, possible Ship Graveyard	2	North East	527,194	410,783.0		1000/09/0 1000/0/0; 1000/35/0; 1000/36/0; 1000/37/0;100	00000		late Post Medieval to 20th	UIKIOWI	UINIOWI
200	Off Cleathornes Desch	>5	Lincs	.000000	00000	EH to add	0/38/0		Modern	Century	unknown	unknown
209	Off Cleethorpes Beach	2	North East Lincs	533,814 .000000	407,033.0 00000	EH to add	1000/20/0- 1000/21/0		Modern	late Post Medieval to 20th Century	barge; craft	wood; wood

### Appendix 2: Assemblages located on protected land 8

The table below has the results from both stages of the Hulks assessment (Hulks Parts One and Two combined; results from Part Two are shaded in grey).

Map number	Location/name	County	Site of Special Scientific Interest	Special Protection Area	Ramsar site	Special Area of Conservation	Area of Outstanding Natural Beauty	Environmentally Sensitive Area	Local Nature Reserve	Heritage Coast	National Nature Reserve	Na F
1	Canal boats in North Basin, Chester	Cheshire										
2	Mersey Flats at Widnes West Bank Dock	Cheshire										
3	Mersey Flats at Old Basin and Bridgewater Canal locks, Runcorn	Cheshire										
4	Mersey Flats at Big Pool, Runcorn	Cheshire										
5	Mersey Flats at Spike Island	Cheshire										
6	Hulk assemblage of Mersey Flats at the Old Port basin, Chester	Cheshire										
7	Boat graveyard at Sutton Locks, Weaver Navigation	Cheshire										
8	N shore of St Gluvias Creek, Penryn	Cornwall										
9	Penpol Creek	Cornwall					AONB					
10	Percuil River	Cornwall	SSSI			SAC	AONB			HC		
11	Cant Cove, St Minver	Cornwall					AONB					
12	Pont Pill 1 (NE of Pengegon)	Cornwall					AONB			HC		
13	South east of Cargreen, River Tamar	Cornwall	SSSI	SPA		SAC	AONB					
14	Pont Pill 2	Cornwall					AONB			HC		
15	south-east of Ponsharden	Cornwall										
16	Gweek Quay	Cornwall					AONB					
17	Westward Ho!	Devon	SSSI				AONB					
18	River Torridge, between Northam and Westleigh	Devon	SSSI									
19	River Torridge, n- w of Westleigh	Devon	SSSI									
20	Appledore	Devon	SSSI									
21	Wareham Point	Devon	SSSI				AONB		LNR			
22	East side of Exe Estuary	Devon	SSSI	SPA	Ramsar							
23	River Torridge, north of Snuffy Corner	Devon	SSSI									
24	River Torridge,	Devon	SSSI									

lational Park	World Heritage Site	NMR Protected Wreck	No designation
			No designation
			No
			designation

Map number	Location/name	County	Site of Special Scientific Interest	Special Protection Area	Ramsar site	Special Area of Conservation	Area of Outstanding Natural Beauty	Environmentally Sensitive Area	Local Nature Reserve	Heritage Coast	National Nature Reserve	Nat P
	Appledore Shipbuilding Yard											
25	Tosnos Point, Kingsbridge Estuary	Devon	SSSI				AONB		LNR			
26	Exe Estuary	Devon	SSSI	SPA	Ramsar							
27	Holes Bay, Poole, east of Woodlands Avenue	Dorset	SSSI	SPA	Ramsar							
28	Lytchett Bay, Poole (east)	Dorset	SSSI	SPA	Ramsar							
29	Lytchett Bay, Poole (west)	Dorset	SSSI	SPA	Ramsar							
30	Holes Bay, Poole	Dorset	SSSI	SPA	Ramsar							
31	North east of Bradwell disused airfield	Essex	SSSI	SPA	Ramsar	SAC					NNR	
32	Clementsgreen Creek	Essex	SSSI	SPA	Ramsar	SAC		ESA				
33	east of overland point, Wallasea Island	Essex	SSSI	SPA	Ramsar	SAC						
34	Leigh Creek, Southend-on-Sea	Essex	SSSI	SPA	Ramsar						NNR	
35	Maylandsea	Essex	SSSI	SPA	Ramsar	SAC		ESA				
36	Mersea Stone	Essex	SSSI	SPA	Ramsar	SAC					NNR	
37	Northey Island	Essex	SSSI	SPA	Ramsar	SAC						
38	Upper Collins	Essex	SSSI	SPA	Ramsar	SAC					NNR	
39	Wrecks NW of Stow Creek	Essex	SSSI	SPA	Ramsar	SAC		ESA				
40	East of Garndeness point, Wallasea island	Essex	SSSI	SPA	Ramsar	SAC						
41	Heybridge Basin	Essex	SSSI	SPA	Ramsar	SAC		ESA				
42	East of Maldon Leisure Centre	Essex	SSSI	SPA	Ramsar	SAC						
43	Rat Island	Essex	SSSI	SPA	Ramsar	SAC						
44	Pewitt Island	Essex	SSSI	SPA	Ramsar	SAC						
45	West of Overland point, Wallasea Island	Essex	SSSI	SPA	Ramsar	SAC						
46	Marshfield Timber Ponds, Hinton	Gloucs	SSSI	SPA	Ramsar	SAC						
47	Marshfield Timber Ponds, Hinton	Gloucs	SSSI	SPA	Ramsar	SAC						
48	S end of Marshfield Timber Pond	Gloucs	SSSI	SPA	Ramsar	SAC						
49	SE of Lydney Harbour	Gloucs	SSSI	SPA	Ramsar	SAC						
50	N end of Marshfield timber ponds, Hinton	Gloucs	SSSI	SPA	Ramsar	SAC						
51	Sharpness Canal	Gloucs	SSSI	SPA	Ramsar	SAC						
52	Purton	Gloucs	SSSI	SPA	Ramsar	SAC						
53	South of Lydney Harbour	Gloucs	SSSI	SPA	Ramsar	SAC						

lational Park	World Heritage Site	NMR Protected Wreck	No designation

Map number	Location/name	County	Site of Special Scientific Interest	Special Protection Area	Ramsar site	Special Area of Conservation	Area of Outstanding Natural Beauty	Environmentally Sensitive Area	Local Nature Reserve	Heritage Coast	National Nature Reserve	National Park	World Heritage Site	NMR Protected Wreck	No designation
54	Brentford, slipway at end of River Brent	Greater London													No designation
55	Greenwich, Bay Wharf	Greater London													No designation
56	Greenwich, Blackwall Point	Greater London													No designation
57	Greenwich, Ordnance Wharf	Greater London													No designation
58	Kings Reach, Lambeth	Greater London													No designation
59	N bank of Thames, east of Blackfriars Bridge	Greater London													No designation
60	Southwark, Barnard's Wharf	Greater London													No designation
61	Tower Stairs	Greater London													No designation
62	Brentford, Brentford Ait east	Greater London											WHS		No designation
63	Cheyne Walk	Greater London													No designation
64	Oliver's Island, Strand on The Green, Hounslow	Greater London													No designation
65	Southwark, Hanover Stairs	Greater London													No designation
66	Wharfs, Putney	Greater London													No designation
67	Havering, Erith Reach	Greater London													No designation
68	Bexley, West Street, Erith	Greater London													No designation
69	Bexley, The Saltings	Greater London													No designation
70	Greenwich, Piper's Wharf	Greater London													No designation
71	Southwark, Reeds Wharf	Greater London													No designation
72	Wandsworth Park	Greater London													No designation
73	Broken Campshed, Bexley	Greater London													No designation
74	Greenwich, Durham Wharf	Greater London													No designation
75	Brentford, Lots Ait and western part of Brentford Ait	Greater London											WHS		No designation
76	Booth's Hall Road, Boothstown	Greater Mancheste r													No designation
77	Langstone Harbour	Hampshire	SSSI	SPA	Ramsar	SAC									
78	Forton Lake, E end	Hampshire	SSSI	SPA	Ramsar										
79	North of West Itchenor	Hampshire	SSSI	SPA	Ramsar	SAC	AONB								

Map number	Location/name	County	Site of Special Scientific Interest	Special Protection Area	Ramsar site	Special Area of Conservation	Area of Outstanding Natural Beauty	Environmentally Sensitive Area	Local Nature Reserve	Heritage Coast	National Nature Reserve	Nat P
80	Forton Lake, W end	Hampshire	SSSI	SPA	Ramsar							
81	River Hamble, Bunny Meadows	Hampshire	SSSI	SPA	Ramsar	SAC						
82	River Hamble, Hamble Common	Hampshire	SSSI	SPA	Ramsar	SAC						
83	River Hamble, Satchell Marsh	Hampshire	SSSI	SPA	Ramsar	SAC			LNR			
84	River Hamble, Bunny Meadows South	Hampshire	SSSI	SPA	Ramsar	SAC			LNR			
85	Lymington Harbour	Hampshire	SSSI	SPA	Ramsar	SAC			LNR			1
86	River Hamble, Warsash Harbour	Hampshire	SSSI	SPA	Ramsar	SAC			LNR			
87	Ashlett Creek, Fawley	Hampshire	SSSI	SPA	Ramsar	SAC						1
88	River Hamble, Badnam Creek	Hampshire	SSSI	SPA	Ramsar	SAC						
89	River Hamble, NE of M27, west of Oaken Copse	Hampshire	SSSI	SPA	Ramsar	SAC						
90	River Hamble, NE of Bursledon Bridge	Hampshire				SAC						
91	River Medina, near E Cowes Cemetery	IOW				SAC						
92	River Medina, Wight Marina	IOW	SSSI	SPA	Ramsar	SAC						
93	Medina Cement Works	IOW	SSSI	SPA	Ramsar	SAC						
94	River Medina, South of Werrar	IOW	SSSI	SPA	Ramsar	SAC						
95	River Medina, Somerton	IOW				SAC						
96	River Medina, Pinkmead	IOW	SSSI	SPA	Ramsar	SAC						
97	St Helens Duver, Bembridge Harbour	IOW	SSSI	SPA	Ramsar							
98	Bembridge Harbour	IOW	SSSI	SPA	Ramsar	SAC						
99	Buttercrock Wharf Marina	Kent	SSSI	SPA	Ramsar							
100	Conyer Creek, Conyer	Kent	SSSI	SPA	Ramsar			ESA				
101	Conyer Creek, creek mouth	Kent	SSSI	SPA	Ramsar			ESA				
102	Folly Point, South of Hoo Fort	Kent	SSSI	SPA	Ramsar							
103	Higham Creek, Kent	Kent	SSSI	SPA	Ramsar							
104	Hoo Flats	Kent	SSSI	SPA	Ramsar							
105	Kemsley Marshes	Kent	SSSI	SPA	Ramsar							
106	Kemsley Marshes Sewage Works	Kent										
107	Ladies Hole Point,	Kent	SSSI	SPA	Ramsar							

lational Park	World Heritage Site	NMR Protected Wreck	No designation
NP			
NP			
		NMR Protected Wreck	
			No designation

Map number	Location/name	County	Site of Special Scientific Interest	Special Protection Area	Ramsar site	Special Area of Conservation	Area of Outstanding Natural Beauty	Environmentally Sensitive Area	Local Nature Reserve	Heritage Coast	National Nature Reserve	Na P
	the Swale											
108	Lower Halstow north of Wharf	Kent	SSSI	SPA	Ramsar							
109	Milton Creek, Church Marshes east	Kent										
110	Murston Industrial Estate	Kent										
111	Nagden Marshes, Swale	Kent	SSSI	SPA	Ramsar			ESA	LNR			
112	North of Hoo Fort	Kent	SSSI	SPA	Ramsar							
113	North of pontoons, Gillingham	Kent										
114	Oare Marshes	Kent	SSSI	SPA	Ramsar			ESA	LNR			
115	Otterham Creek, southern end	Kent	SSSI	SPA	Ramsar							
116	Shepherds Creek	Kent	SSSI	SPA	Ramsar							
117	Windmill Hill Caravan Park, Otterham Creek	Kent	SSSI	SPA	Ramsar							
118	Woodgers Wharf	Kent	SSSI	SPA	Ramsar							
119	Cuxton Brickfield	Kent										
120	East of Halstow Creek, Barksore Marshes	Kent	SSSI	SPA	Ramsar							
121	Isle of Harty, Leysdown	Kent	SSSI	SPA	Ramsar							
122	Milton Creek, Church Marshes west	Kent										
123	Oare	Kent	SSSI	SPA	Ramsar			ESA				
124	Robins Creek, Gravesend	Kent										
125	West of Hoo Marina, Gull Down Plantation	Kent	SSSI	SPA	Ramsar							
126	West of pontoons, Gillingham	Kent										
127	Wouldham Marshes, west of CTRL	Kent					AONB					
128	Cliffe Creek, Kent	Kent	SSSI	SPA	Ramsar			ESA				
129	Darnet Ness	Kent	SSSI	SPA	Ramsar							
130	East of Gillingham Marina	Kent	SSSI									
131	Medway Bridge Marina (end of Manor Lane)	Kent							LNR			
132	Oakham Ness Jetty	Kent	SSSI	SPA	Ramsar							
133	Sharp's Green	Kent	SSSI	SPA	Ramsar							
134	Shepherds Creek, Chetney Marshes	Kent	SSSI	SPA	Ramsar							
135	Cuxton Industrial Estate	Kent										
136	Gillingham Marshes	Kent	SSSI	SPA	Ramsar							

lational Park	World Heritage Site	NMR Protected Wreck	No designation
			No designation
			No designation
			No
			designation
			No designation
			No designation
			No designation
			No designation
			No designation

Map number	Location/name	County	Site of Special Scientific Interest	Special Protection Area	Ramsar site	Special Area of Conservation	Area of Outstanding Natural Beauty	Environmentally Sensitive Area	Local Nature Reserve	Heritage Coast	National Nature Reserve	Na P
137	Loading Hope Reach	Kent	SSSI	SPA	Ramsar							
138	Lower Halstow	Kent	SSSI	SPA	Ramsar							
139	Milton Creek (west end), Sittingbourne	Kent										
140	Near Sewage Works, Hoo Flats	Kent	SSSI	SPA	Ramsar							
141	Rochester Hathaway Court	Kent										
142	West of Gillingham Marina	Kent										
143	Medway Bridge Marina	Kent										
144	Milton Creek, Church Wharf	Kent										
145	Rochester north of Yacht Club	Kent										
146	Stangate Creek	Kent	SSSI	SPA	Ramsar			ESA				
147	east of Buttercrock Wharf Marina	Kent	SSSI	SPA	Ramsar							
148	Milton Creek, Sittingbourne	Kent										
149	Breakwater, by Short Reach, Hoo	Kent	SSSI	SPA	Ramsar							
150	Queenborough	Kent	SSSI	SPA	Ramsar							_
151	East of Hoo Fort	Kent	SSSI	SPA	Ramsar			F04				
152	Bedlams Bottom, Kent	Kent	SSSI	SPA	Ramsar			ESA				
153	Rochester Yacht Club	Kent										
154	Shipbreakers Yard, w of Queenborough	Kent										
155	Barksore Marshes	Kent	SSSI	SPA	Ramsar							
156	Bloors Wharf, Lower Rainham	Kent	SSSI	SPA	Ramsar							
157	south-eastern edge of the Isle of Harty	Kent	SSSI	SPA	Ramsar						NNR	
158	Swale, on the western bank at Clay Reach	Kent	SSSI	SPA	Ramsar							
159	Conder Green	Lancashire	SSSI	SPA	Ramsar	SAC						
160	S of Fleetwood Dock	Lancashire	SSSI	SPA	Ramsar							
161	Smiths Wharf, Boston	Lincolnshir e										
162	Quay, Boston	Lincolnshir e										
163	Haven Bridge, Boston	Lincolnshir e										
164	Garston Docks	Merseyside	SSSI	SPA	Ramsar							
165	Hemsby Beach	Norfolk										
166	Holme Beach	Norfolk	SSSI	SPA	Ramsar	SAC	AONB			HC		
167	Breydon Bridge,	Norfolk	SSSI	SPA	Ramsar		1	ESA	LNR			

lational Park	World Heritage Site	NMR Protected Wreck	No designation
			No designation
			No designation No
			designation
			No designation
			No designation
			No designation
			No designation
			No designation
			No designation
			No designation No
			designation
			No designation
			No designation
NP			
INF"			

Map number	Location/name	County	Site of Special Scientific Interest	Special Protection Area	Ramsar site	Special Area of Conservation	Area of Outstanding Natural Beauty	Environmentally Sensitive Area	Local Nature Reserve	Heritage Coast	National Nature Reserve	Nat P
	River Yare											
168	Breydon North Flats	Norfolk	SSSI	SPA	Ramsar			ESA	LNR			
169	Pinchens Creek, Blakeney Point	Norfolk	SSSI	SPA	Ramsar	SAC	AONB			HC	NNR	
170	Wells-next-the- sea	Norfolk	SSSI	SPA	Ramsar	SAC	AONB			HC	NNR	
171	Lockgate Windmill	Norfolk	SSSI	SPA	Ramsar			ESA	LNR			
172	West Lynn	Norfolk										
173	Breydon South Flats, River Yare	Norfolk	SSSI	SPA	Ramsar			ESA	LNR			
174	Ranworth Broad	Norfolk	SSSI					ESA			NNR	
175	Walkworth Harbour	Northumbe rland	SSSI			SAC	AONB			HC		
176	Blyth	Northumbe rland	SSSI									
177	Old Passage, Severn	South Gloucs	SSSI	SPA	Ramsar	SAC						
178	River Itchen (west of railway bridge)	Southampt										
179	River Itchen (Northam Bridge)	Southampt on	SSSI	SPA	Ramsar							
180	Levington Creek	Suffolk	SSSI	SPA	Ramsar		AONB	ESA				
181	Orford Ness west	Suffolk	SSSI	SPA	Ramsar	SAC	AONB	ESA		HC	NNR	
182	Sleighton Hill	Suffolk	SSSI	SPA	Ramsar		AONB	ESA				
183	South of Waldringfield	Suffolk	SSSI	SPA	Ramsar		AONB	ESA				
184	Bourne Bridge, River Orwell	Suffolk	SSSI	SPA	Ramsar		AONB					
185	Orford Ness	Suffolk	SSSI	SPA	Ramsar	SAC	AONB	ESA		HC	NNR	
186	Woodbridge, Ferry Cliff	Suffolk	SSSI	SPA	Ramsar		AONB	ESA				
187	Crane's Creek	Suffolk	SSSI	SPA	Ramsar		AONB					
188	Melton, south of River Deben	Suffolk	SSSI	SPA	Ramsar		AONB					
189	Waldringfield	Suffolk	SSSI	SPA	Ramsar		AONB	ESA				
190	Melton, north of River Deben	Suffolk	SSSI	SPA	Ramsar		AONB	ESA				
191	Slaughden Yacht Club	Suffolk	SSSI	SPA	Ramsar	SAC	AONB	ESA		HC		
192	East of Pinmill, Chelmondiston	Suffolk	SSSI	SPA	Ramsar		AONB	ESA				
193	Felixstowe Ferry	Suffolk	SSSI	SPA	Ramsar		AONB			HC		
194	Pinmill, Chelmondiston	Suffolk	SSSI	SPA	Ramsar		AONB	ESA				
195	Woodbridge, Sun Wharf/Sewage Works	Suffolk	SSSI	SPA	Ramsar		AONB	ESA				
196	Orford Harbour	Suffolk	SSSI	SPA	Ramsar	SAC	AONB	ESA		HC		
197	Ryton side, Newburn bridge, S side of Tyne	Tyne and Wear										
198	Northumberland Dock near to Royal Quays	Tyne and Wear										
199	Lemington Gut	Tyne and										

lational Park	World Heritage Site	NMR Protected Wreck	No designation
NP			
NP			
			No designation
NP			designation
NP			
			No designation
			designation
			No designation
			No designation
			No
		L	INU

Map number	Location/name	County	Site of Special Scientific Interest	Special Protection Area	Ramsar site	Special Area of Conservation	Area of Outstanding Natural Beauty	Environmentally Sensitive Area	Local Nature Reserve	Heritage Coast	National Nature Reserve	National Park	World Heritage Site	NMR Protected Wreck	No designation
		Wear													designation
200	On east bank of river Stour	Kent	SSSI	SPA	Ramsar	SAC									
201	At mouth of River Stour	Kent	SSSI	SPA	Ramsar	SAC					NNR				
202	On saltings on the edge of the River Rother	East Sussex													No designation
203	Chichester	West Sussex	SSSI	SPA	Ramsar	SAC	AONB								
204	North of West Itchenor	West Sussex	SSSI	SPA	Ramsar	SAC	AONB								
205	Goxhill Foreshore	North Lincs	SSSI	SPA	Ramsar	SAC									
206	By entrance londge of Sandhall Park on foreshore of Rver Ouse	East Riding of Yorkshire	SSSI	SPA	Ramsar	SAC									
207	WNW of Grimsby Royal Dock	North East Lincs	SSSI	SPA	Ramsar	SAC									
208	Rennie's Lock, possible Ship Graveyard	North East Lincs	SSSI	SPA	Ramsar	SAC									
209	Off Cleethorpes Beach	North East Lincs	SSSI	SPA	Ramsar	SAC			LNR						

# 9 Appendix 3: Satellite imagery survey of the River Humber

# 9.1 Introduction

- 9.1.1 The Hulks Part Two project included a pilot study comprising an assessment of readily and freely available online satellite imagery provided by the two main providers of such information, Google Earth and Bing Maps, of the Humber estuary. The aim of the study was to determine if it was possible to confidently identify hulks and hulk assemblages using freely available satellite imagery alone. The Humber estuary was selected as it was the only part of the Hulks Part Two project area which had not been subject to the National Mapping Programme (NMP) aerial survey in its entirety and there were very few records of hulks in the HER.
- 9.1.2 The scope and methodology for the pilot study was set out in the Project Design (MOLA 2012) and is detailed in this section.

# 9.2 Study area

- 9.2.1 The study area comprises the whole of the Humber estuary, from Donna Nook on the south side of the estuary, all the way round to Spurn Head on the north, a distance of *c* 175km. This included some distance up the major tributary rivers; the Rivers Hull (2km upstream surveyed), Ouse (14km upstream surveyed) and Trent (11km upstream surveyed). Given the variable nature of the NMP coverage of survey along the Humber it was decided to subject the whole of the Humber area to the survey. This would allow for the effectiveness of the method to be tested by seeing if the survey would identify vessels and assemblages that were already identified in the HER along the north and north east Lincolnshire coast.
- 9.2.2 The west end of the north side of the Humber estuary was covered in the Hull Valley NMP and the Vale of York NMP. But revealed no hulk assemblages as part of the main project.
- 9.2.3 The remainder of the north side of the Humber estuary (*c* 35km long) has not been subject to NMP. The south side of the Humber (on the northern edge of North East Lincolnshire) was not included in the Lincolnshire NMP. The length of the south side of the Humber, excluded from past NMP, is *c* 55km long.

### 9.3 Survey tools

9.3.1 Google Earth (downloadable from www.google.co.uk/intl/en\_uk/earth/index.html) and Bing Maps (www.bing.com/maps) were used to identify previously unrecorded hulk assemblages and assemblages already noted on the HER. The tools are described in detail below, followed by the pilot study methodology.

#### Google Earth


9.3.2 The initial survey was done using Google Earth. This allowed for the comparison of satellite images from different dates that can be accessed through the "history" tab. This feature was introduced in Google Earth version 5.0.


Google Earth feature	Strengths	Weaknesses
Historical imagery function	Google Earth provides a sliding bar that can adjust the date of the satellite imagery (usually from c AD 2000 onwards) and in some in some areas of the country this includes georeferenced aerial	Historical imagery coverage is patchy; at the time of the survey it did not extend to the Humber pilot study area.

Table 9.1 Summary of Google Earth features

Google	Strengths	Weaknesses
Earth feature		
	<ul> <li>photography extending in some cases back to 1945.</li> <li>Imagery that has been acquired in different years can be easily navigated.</li> <li>This makes it possible to look at features over a period of perhaps 7-8 years The exact year of each image, is shown and it is possible to flip between the images in consecutive order. This temporal aspect means that a date at which a feature was last or first visible can be assigned.</li> <li>Because there is a range of images there is higher potential that the study area will be shown at low tide, which is of particular importance for foreshore survey.</li> <li>The range of images over time can also increase the probability of identifying features that may be covered in silt or sand one year, but not the next.</li> </ul>	No guarantee that you have full coverage of the extent of realm, that there is an example of all area at mean low water. Some images even when at comparable low tide show that the silt/sand on the foreshore is variable and in some years vessels are visible that are then invisible on surrounding years (see Fig 1 below).
	When trying to identify abandoned vessels the historical imagery allows differentiation between vessels that have been abandoned for perhaps 6 months and then disappear from the foreshore, to those that are in place for 7-8 years.	Some areas have less coverage over time, and even a vessel that may have been abandoned for 5 years may not qualify as a historic hulked vessel.
Image resolution	The resolution can be incredibly detailed, to the point where it could be possible to identify vessel types.	There is variable resolution meaning some areas are very detailed, while others are blurred and indistinct. This could make it difficult or impossible to identify smaller vessels or very broken up vessels.
Data manipulation and transfer	It is possible to draw placemarks, paths, and polygons in Google Earth and save as .kml files, which can then be converted into shapefiles/GIS points The points were accurate in relation to each other. This is important in terms of Hulk assemblage identification because it means that they are the correct distance apart – ie the 50m buffer would be accurate.	Conversion to GIS point and locations from satellite imagery in this case produced a consistent error of about 120m. The points seem to be approx. 120m to the WNW of their true location.
	Because of the ease of translating placemarks in Google Earth into shapefiles in GIS, during the initial Google Earth survey it is possible to be quite indiscriminate about potentially identifying vessels. A placemark was added to even quite unlikely looking points, which could then be interrogated in further detail later with Bing Maps and the Bird's Eye tool. This increases the likelihood of recognising archaeological features.	Where the identification is tenuous and there is not good coverage in Bing maps Bird's Eye view it can be impossible to say with any certainty that some potential vessels have been correctly identified

Fig 9.1: Showing four different years at the same spot. Vessel is only clearly visible in most recent image. (Example from near Hartlepool (452872, 529552) top row: 31/12/2000; 31/12/2005 bottom row: 31/12/2007; 25/7/2012)





### Bing Maps

- 9.3.3 MOLA has Bing maps imagery incorporated into a GIS, but it was too slow to use as an initial survey tool as the software responded slowly to attempts to navigate around the image. Also often it was clear that it only held the same images as Google earth.
- 9.3.4 Using the online Bing Maps data it was found to be quicker to navigate than in MOLA GIS, but more difficult to navigate both in space and time than the Google Earth maps. For example, Bing maps automatically changes the satellite image displayed when zooming in. This means that it can be impossible to closely interrogate potential features in some images as when zoomed in the satellite image that shows the feature may disappear. Bing maps was also less useful for the purposes of this survey than Google Earth as there was no dating information attached to the images, so there is no way of telling when features were last known and visible on the foreshore..
- 9.3.5 Bing maps also have no facility for adding markers to the map, which would make translating points to GIS time consuming.
- 9.3.6 It was noted that when the points were imported from Google Earth into the MOLA GIS that they matched the location of those features that were also visible in the Bing Maps satellite images. This means that the Bing Maps layer in the MOLA GIS has the same error as Google Earth when transferred to a GIS using OSGB. However it does mean that using known points that are shared between the satellite imagery and the OS 10k mapping it was possible to correct the error. Once corrected it is estimated that there would be a resulting error of perhaps 5-10m. If there was OS Mastermap data for the project area this error could probably be further reduced.
- 9.3.7 So the greatest value of the Bing satellite imagery was having it incorporated into the MOLA GIS which allowed for the 120m error to be corrected.

#### Bird's Eye in Bing

- 9.3.8 One strength of the online Bing maps is their 'Bird's Eye' viewing tool. The coverage is highly variable but where good comprises detailed high resolution aerial photographs taken at an oblique angle. In areas without this coverage a flat satellite image is used instead, which is often of poor quality.
- 9.3.9 Where the coverage is good and detailed this allows for a very clear picture of the foreshore and can make identification of vessels more accurate. It is even possible that types of vessel could be identified from these images.
- 9.3.10 The coverage is quite variable on this service at the moment, which is why it was not used for initial survey of the foreshore, but only as a tool to confirm or refute possible vessel identification made in Google Earth.
- 9.3.11 It is possible to look at an area from the four cardinal directions; essentially four photos of each location, the view can be rotated 90 degrees around a central point by using the arrow in the top right corner of the map.
- 9.3.12 Confirming the identification of vessels in Bing Bird's Eye meant that the assemblages in the results are confidently identified. Although it may be possible to identify individual vessel types using the Bing Bird's Eye imagery this was not attempted as part of this trial survey.

Bing Maps	Strengths	Weaknesses
feature (online)		
Automatically selects best image resolution when zoomed in or out	Allows for very quick navigation and the clearest resolution for visual survey. On occasion resolution was better than similar areas in Google Earth, but usually the resolution was of at least a comparable level of resolution as Google Earth and occasionally lower.	The images in Bing Maps have no dating information attached to them. Although there clearly are different images taken at different times it is not possible to navigate chronologically.
		There is no control over which image is being viewed depending on the level of zoom. Features may be visible in one image but closer inspection may be necessary to confirm, however when the relevant image is zoomed into it could be replaced with one in which the tide may be higher and therefore obscure the area, or silt may have obscured the relevant area.
Spatial accuracy	The inclusion of Bing Maps satellite imagery in the MOLA GIS allowed for comparison of satellite imagery with OS mapping and meant that the location hulk assemblages could be referenced in relation to OS mapping allowing for accurate location of identified hulks.	
Bird's Eye View	With Bing Maps Bird's Eye view it is sometimes possible to verify features that may have been only tentatively identified on satellite imagery. Where oblique aerial photography exists the resolution is excellent and it is possible to see some hulks in great detail.	The coverage is very variable. Where there are no oblique aerial photos available in an area then the same satellite image as in the usual Bing Maps view but of poorer resolution.

Table 9.2 Summary of Bing Maps features

Fig 9.2: This image, looking east, is an example of how clear a picture the Bird's Eye view can present with the outline of a boat clearly visible on the foreshore adjacent to a possible groyne or jetty structure.



Figure 9.3 This image is of the same potential hulk, but viewed in Bing Bird's Eye looking south. This view only shows part of the same vessel as the coverage is patchy and distorted.

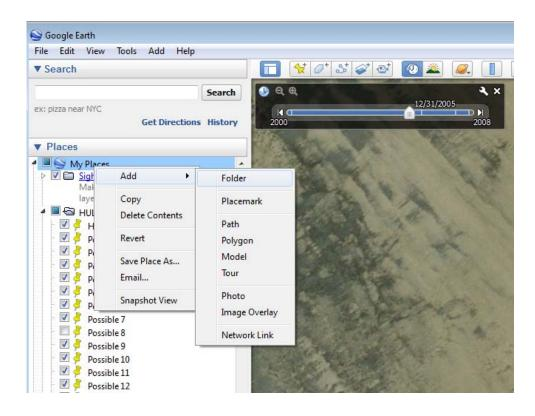


## 9.4 Methodology

- 9.4.1 Taking into account the strengths and weaknesses of each of the programs and websites with freely accessible satellite data the following method was developed. Essentially this entailed a quick visual survey of the study area using the downloaded version of Google Earth, navigating in space by clicking and dragging through the satellite images, and through time by using the historical imagery slider. Where potential hulks are identified a marker can be placed in Google Earth that can later be imported into GIS.
- 9.4.2 The initial feature identifications can then be cross-referenced using the satellite imagery held in the online version of Bing Maps, and where possible also with oblique aerial photographs held in the online Bing Maps Bird's Eye view function. The locations need to be checked by comparing the Bing maps imagery in GIS and the OS 10k map and any errors rectified. Each point identified during the visual survey was buffered with a 50m radius buffer. Areas of the study area were then zoomed to and examined in detail to see where buffers clustered. Where two or more buffers were found to touch, i.e. where points were located 100m or less from each other, this was classed as an assemblage of hulks. In all cases screenshots of the identified assemblages as seen in high resolution in Bing Maps Bird's Eye view were taken to support their identification (see Figs 5–10).

#### Detailed method

1) Create a sub-folder in the My Places section of Google Earth



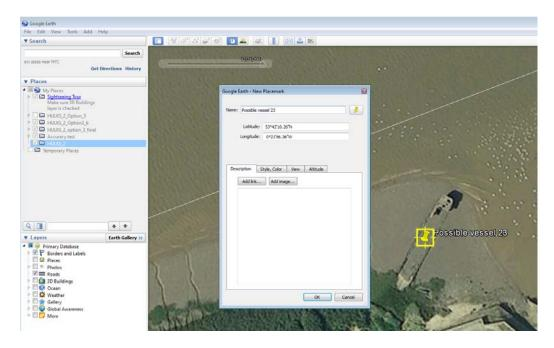
2) Visually survey along the foreshore in Google Earth. The bottom right hand corner displays the view altitude. Keep between 150-350m "Eye alt" for consistency, occasionally zooming further out to gain perspective of location if necessary.



3) At each area use the History slider bar to switch between different imagery.



4) Add 'Placemarks' at possible locations for Hulks. It is possible to add labels to the place marks to help with identification.



56 P:\MULTI\1165\na\Assessments\Hulks2\Report\Hulks\_2\_Report\_12-11-2013.docx

- 5) When all potential vessels have been identified 'Save As' the sub-folder with the placemarks in the project folder as a .kml file.
- 6) Import the .kml file into GIS project using "from KML" conversion tool.
- 7) Once points are added, select and export the data points instructing GIS to use the project data frame, this will convert the points from being located by longtitude and latitude in the World Geodetic System of 1984 (WGS84) locations into Great British Ordnance Survey Grid (OSGB).
- Double check each point using the Bing Maps imagery held in the GIS. Cross reference with the online Bing Maps tool – specifically Bird's Eye imagery.
- 9) When location and vessel is located using Bird's Eye imagery check location from all 4 available cardinal views.
- 10) Refine vessels identification, by removing points that seem unlikely given the survey of Bing Bird's Eye imagery. Label remaining points with a 'H' number, taking screen shots of the satellite imagery or Bird's Eye imagery to support identification. At this point record level of confidence in vessel identification (High – completely certain; Medium – probable/likely vessel; Low – possible/tenuous).
- 11) Converting the data points from being located by longtitude and latitude in the World Geodetic System of 1984 (WGS84) locations into Great British Ordnance Survey Grid (OSGB) results in an error. The GIS system used for this survey had a Bing Maps satellite image layer within it that also has the same error. It was possible therefore to correct the 120m error by relocating the survey data points in relation to features that are shown in both the Bing Maps and OS map data layers, eg corners of nearby buildings.
- 12) Buffer remaining points with 50m buffer, and analyse data to identify assemblages (as per Hulks Part One method).
- 13) Add assemblage point and record screenshot from online source.

#### 9.5 Results

9.5.1 The survey area was approximately 175km in length based on the edge of the Humber estuary and the north east Lincolnshire coast. In total the survey identified a potential 51 individual vessels with varying levels of confidence (low–high) which resulted in the identification of **six potential assemblages** with high confidence. This included the identification of one assemblage that is already recorded in the HER at Goxhill foreshore, but identified perhaps an extra three potential vessels as part of that assemblage.

Assemblage No.	Location / Name	No. in assemblage	Authority	x ref	y ref	Fig no.
A001	Goxhill Foreshore (assemblage identified in HER as 4 vessels)	7	North and North-East Lincolnshire	510953	425243	Fig 9.5
A002	New Holland Slipway	2	North and North-East Lincolnshire	508569	424689	Fig 9.6
A003	Pasture Wharf Dock	2	North and North-East Lincolnshire	504838	423499	Fig 9.7
A004	Hedon Haven	4	East Riding	516507	426515	Fig

Table 9.3 Assemblages	identified through	Google Earth a	and Bing Maps

Hulk Assemblages: asssessing the national context (Part Two) @ MOLA 2013

Assemblage No.	Location / Name	No. in assemblage	Authority	x ref	y ref	Fig no.
			of Yorkshire			9.8
A005	Kingston upon Hull, south of Corinthian Way	3	East Riding of Yorkshire	511506	428499	Fig 9.9
A006	Graving Dock, Paull	7	East Riding of Yorkshire	516665	427706	Fig 9.10

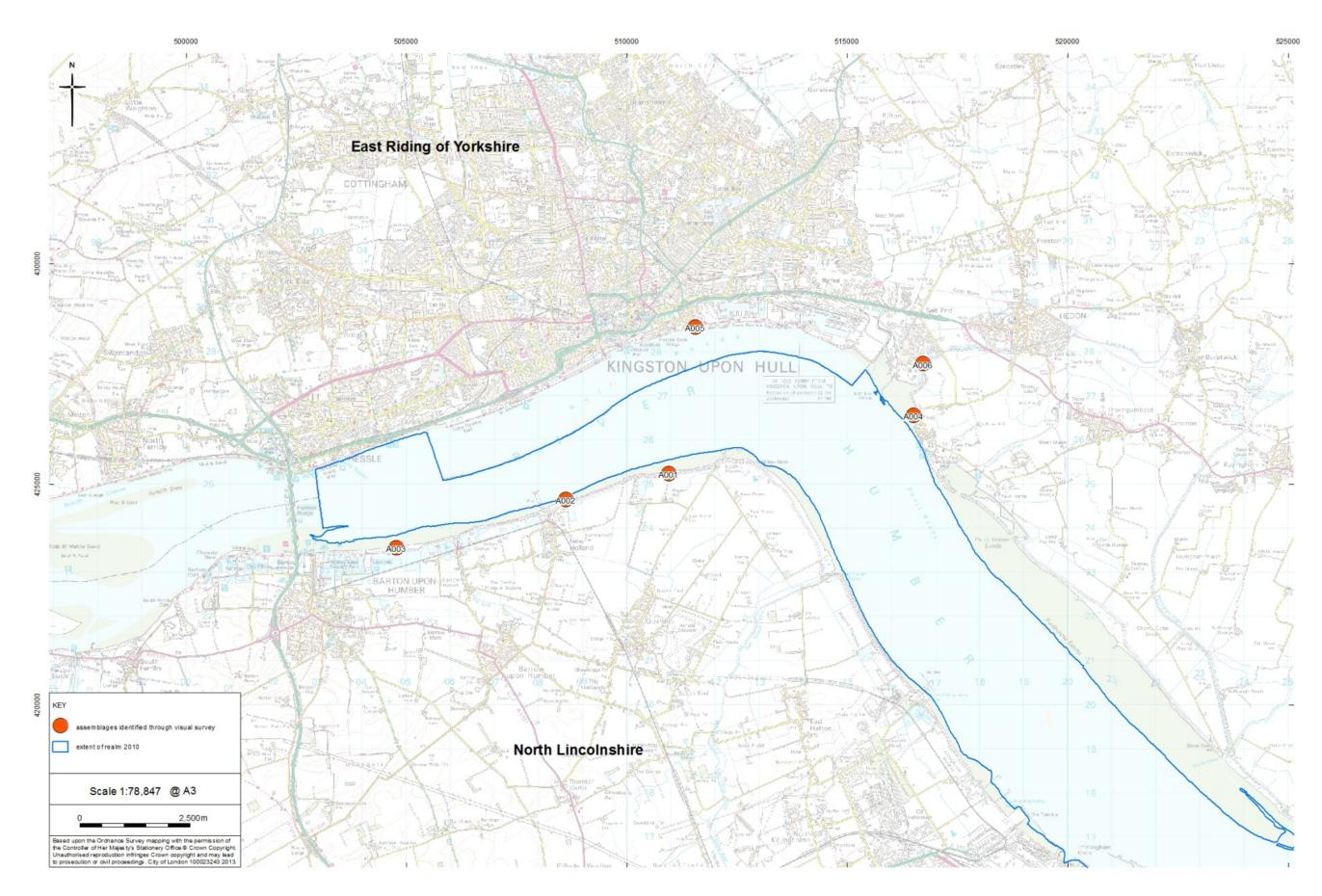


Figure 9.4 Results of the Google Earth and Bing Maps satellite and aerial imagery visual survey in the Humber region.

#### Evidence of assemblages in Bing Maps Bird's Eye view

9.5.2 The following figures are the supporting screenshots taken from Bing Maps Bird's Eye view of the hulk assemblages identified as a result of the visual survey.

*Fig 9.5: A001: Goxhill Foreshore, looking south, showing a possible seven vessels. An assemblage of four vessels is recorded in the HER at this location.* 



Fig 9.6: A002: New Holland Slipway looking north, possible two vessels






Fig 9.7: A003: Pasture Wharf Dock looking west, possible two vessels

Fig 9.8: A004: Hedon Haven looking east, possible four vessels



Fig 9.9: A005: Kingston upon Hull, south of Corinthian Way looking north, possible three vessels



Fig 9.10: A006: Graving Dock, Paull looking north, possible seven vessels



# 9.6 Conclusion

- 9.6.1 The pilot study demonstrated that the use of satellite imagery as a preliminary means of identifying the presence of previously unrecorded hulk assemblages over a large survey area was quick and effective for identifying relatively recent craft not deeply buried. It could be used to identify individual vessels, but there is greater certainty when used as in this case to identify larger assemblages.
- 9.6.2 This method has the greatest strength when coverage on both Google Earth and Bing maps Bird's Eye is good. These two types of imagery complement each other. It remains a problem that the Bing maps images are not dated.
- 9.6.3 This method may be of value in other areas of the country that have not undergone NMP, or which have returned fewer than expected examples of hulks. It could also be of use to audit HER data. For example during the course of this survey it was noted that one of the HER points records a hulk in the docks at Grimsby in 2006 that has potentially since been removed based on the most recent Google Earth images.
- 9.6.4 Depending on the geology or the coastline this method could be less useful. In the Humber estuary it was good as the examples showed up clearly on the sand/silt of a wide foreshore. Identification may be more difficult on a rocky or narrow foreshore, and more completely buried vessels would almost certainly be missed.

### Cost effectiveness

9.6.5 It took a while to evaluate all the sources of satellite imagery, and to work out a method. It is likely that as the data and software are updated then the method will also need to evolve. However this is a swift method for covering a large area for visual survey and using multiple sources that most importantly have a historic element of data means that the identification can be quite confident. Particularly on areas like the foreshore it is useful as remains are likely to show up better against sand/silt than potential buried remains inland.

### Time breakdown

9.6.6 This was a linear survey, focussed as it was on the foreshore – 10km per day of foreshore to do the initial survey of Google Earth, transfer to GIS, check against Bing and Bird's Eye imagery, and extra 0.5 days per 10 points to label the points, take screenshots from online images and assess for assemblages.

# 9.7 Recommendations

- 9.7.1 This method is a swift and effective way of identifying potential archaeological features on the foreshore. As Bing Maps increases their Bird's Eye imagery coverage this will be even more useful. It would be worth keeping a close eye on the development of these free and easily accessible resources and their potential application in archaeology.
- 9.7.2 The assemblages identified were often concentrated in areas where it would be expected that vessels would be anchored or tied up, such as bays, docks, slipways or even next to groynes. Recognising these patterns means it is possible to predict areas that may have assemblages. It is possible that future work could include identifying former docks or slipways from historic Ordnance Survey maps that are no longer visible or obvious and concentrating on looking at these areas for potential assemblages or vessels.
- 9.7.3 Quite a few vessels that were tenuously identified during the initial Google Earth survey were later judged to be too tenuous to include as potential vessels or assemblages. Particularly areas that were initially thought to be examples of where vessels had been used to shore up the land. However closer observations using the Bing maps Bird's Eye imagery established that the evidence was not strong enough for a positive identification of an assemblage to be made. There was a danger that

during the survey quite natural curved geological shapes started to form themselves into boat shapes. This became more prevalent after a particularly long stretch of foreshore had revealed no examples.

- 9.7.4 A known example of a potential boat graveyard within the study area was checked in Google Earth, Bing Maps and Bird's Eye view, and was not identifiable as a hulk assemblage using these sources. However, if in future there was some way of having even tenuous identifications checked in person there is potential for the use of this type of survey to reveal more previously unidentified sites, particularly of the ship graveyard type which are likely to consist of partially buried vessels.
- 9.7.5 Initial identification could be guided by the professional judgement of a qualified archaeologist, but could be confirmed or denied by a site visit. This approach could use local English Heritage officers, or even volunteers. Perhaps an online interface could publish potential sites and ask for volunteers to check for any physical evidence of hulked vessels.
- 9.7.6 It is recommended that this method be used in other areas that continue to have significant gaps in the data. For example Cumbria, Merseyside, Dorset and Somerset.
- 9.7.7 It was recommended during the Steering Group Meeting of 12th December 2012 that the development and results of this Option should be written up as a note perhaps for inclusion in the IfA publication The Archaeologist, and to be circulated to English Heritage Aerial Survey Teams.
- 9.7.8 It was agreed that English Heritage may want to undertake further evaluation of this method before the potentially new results are entered into the NHRE.