DESCRIPTIVE NOTES ON THE STONE CIRCLES OF STRATHNAIRN AND NEIGHBOURHOOD OF INVERNESS,—WITH PLANS, &c. By JAMES FRASER, M. Inst. C.E., Inverness.

Stone circles (locally known as "Druidical circles") are found in various states of preservation, from the lower end of Strathnairn to a point twenty-five miles up the river. There are, or rather, there were, twenty-five of these circles within the drainage area of the River Nairn, and twelve or fourteen between the western watershed of the Nairn and the River Ness.

List of Circles.—Beginning at the upper end of the Strath, the following are the localities of the circles in this district:—

- 1. Duhallow of Aberarder, -now entirely removed.
- 2. Tordarroch,—five miles farther down.
- 3. Croftcroy, near Tordarroch.
- 4. Gask,—a mile and a half farther down.
- 5. Midlairg,--a mile and a half still farther down.
- 6. Daviot,-about midway of the Strath.
- 7. Culdoich of Clava.

- 8. Milltown of Clava.—with site of ancient chanel.
- 9. Milltown of Clava,—near the same place.
- 10. Balnuaran of Clava.—with chambered cairn.
- 11. The same place,—with central cairn and radiating causeways.
- 12. The same place,—with chambered cairn.
- 13. Mains of Clava,—one stone only left.
- 14. Mains of Clava,—traces only remaining.
- 15. Culchuinneig.
- 16. Leanach,—near Culchuinneig Circle.
- 17. Cantraybruich,—on bank of river.
- 18. Cantraybruich,—in centre of field,—now entirely removed.
- 19. Dalgrambich of Cantray,—one stone left.
- 20. Balanrait, Cawdor,—one stone left.
- 21. Little Urchany, Cawdor,
- 22. Little Urchany, close to No. 21,-now entirely removed.
- 23. Auldearn,—a quarter of a mile east of the village.
- 24. Mains of Movness.
- 25. Golford of Moyness,-now removed.

The following are the circles between the watershed of the Nairn and the River Ness:—

- 26. Aldourie, near Loch Ness,—shifted.
- 27. Kinchyle of Dores,—near Scaniport.
- 28. Torbreck.
- 29. Culduthel.
- 30. Druid Temple Farm of Leys.
- 31. Stoneyfield of Raigmore.
- 32. Allanfearn,—near Culloden Railway Station.
- 33. Culloden Tile Works.
- 34. East end of Cullearnie of Culloden.
- 35. Newton of Petty.
- 36. Mains of Dalcross.
- 37. Balnabual of Dalcross.
- 38 and 39 (?). Flemington,—entirely removed.

General Description of Circles.—Wherever the structures are sufficiently preserved, they exhibit the following characteristics in common:—

1. They consist of three concentric, or nearly concentric, rings of boulder stones, or of flag stones, fixed on end in the ground, and without hewing or dressing of any kind.

- 2. There is an outer ring of stones, varying from 60 to 126 feet in diameter, outside, and consisting of long stones, from nine to twelve in number, standing at nearly regular intervals,—the tallest being on the south side, and their size gradually diminishing towards the north.
- 3. A smaller interior, and concentric, or nearly concentric ring, varying from 32 to 88 feet in diameter outside, made of smaller boulders (very few, if any flags being used in this ring), the stones being set on end, close together, with a slight slope inward, and with the best, or flattest and broadest, face outward. As in the outer ring, the large stones are on the south side, and the smaller stones to the north.
- 4. A third, and still smaller concentric ring, from 12 to about 32 feet in diameter inside, and consisting of stones set on end, close together.
- 5. They are all built on flat or low-lying ground, sometimes in a slight hollow or amphitheatre (with perhaps some not very decided exceptions on slight eminences).

As a rule the circles are found where stones are plentiful. It is also a general characteristic of the structures that the standing stones are only slightly sunk into the ground.

Drawings and Details.—Such peculiarities of structure as do not appear to be common to the whole will be understood from the following particulars, and from the drawings, which are all constructed from actual measurements, and on a uniform scale of 30 feet to the inch.

Referring to the drawings, it will be seen that the standing stones are shaded dark, while the fallen stones are simply in outline without shading. The dotted circular lines are the outlines of exact circles, and show how far the rings of stones correspond with true circles. The ground plans of the circles are so placed on the pages that, as in a map, a vertical line through the centre points to the north. The developed views of the outer or intermediate rings are constructed from continuous horizontal measurements taken around the outside of the circles, the height or outline of each stone being taken at the same time. Where the developed views are divided into separate sections or pieces, the highest section, it will be understood, forms the left hand end of the developed view; and the sections below it should be placed, successively, end to end to the right hand of it, to form the complete developed view.

Circle No. 1.—The circle at Aberarder was entirely cleared away by agricultural improvements about twenty-five years ago. So far as I have been able to learn, it showed indications of a small internal chamber and cairn, built on the inner circle. But no dimensions can now be got.

Circle No. 2.—The Tordarroch circle (fig. 1) is remarkable for the large size of the stones, and in other respects. It has a complete outer ring 115 feet in diameter outside, and consisting of nine immense blocks of gneiss, two of which are prostrate on the ground—one indeed slightly buried, but still in place. The greater part of the intermediate ring, 70 feet in diameter outside, still remains; but most of the stones are fallen, or almost fallen, inward, and a few are fallen outward. years ago five stones, indicating an interior ring 24 feet in diameter inside, could be seen in place; but every trace of it has now disappeared. It must be specially remarked of this circle that it was constructed in a flattish hollow or low-lying ground, overlooked on two or three sides, especially on the south and west, by higher ground, which one would suppose to be more suitable sites for such an imposing structure. or two stones of the outer ring, indeed, are standing in a willowy marsh; but from excavations for agricultural purposes that have been recently made within the circle, it would appear the marshiness is of The fact remains, however, that the circle is in lowrecent origin. lying ground, and without anything like the broad outlook over the surrounding country that is sometimes supposed to be a special feature of these circles. In the circumference of the intermediate ring, at a point S. 25° W. from the centre of it, there is a large flat stone from 5 to 6 feet in diameter, and from 2 to 2½ feet thick, with a considerable number of "cup-markings" on the top of it. It seems to have fallen outward from the ring, in which it would just fill the gap opposite to If that is the case, and if the space between the two inner rings was filled with stones, as is the case at Balnuaran of Clava, then it would appear that the cup-markings were made since the loose stones were removed, and also most probably, since the stone was laid flat, as it is now,—for the cup-marks are so much spread over the surface of the stone that some of them could not be made while it was partially sunk into the ground, even if there were no loose stones heaped up against the inside of it.

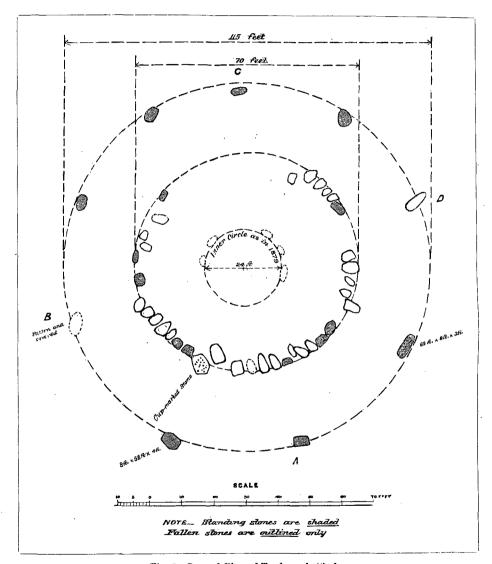


Fig. 1. Ground Plan of Tordarroch Circle.

Circle No. 3.—The Crofteroy circle (fig. 3) is near the county road, about a quarter of a mile east of the Tordarroch circle, but not within view of it. Of the outer ring, which was about 63 feet in diameter outside, only three large stones, from 8 to  $12\frac{1}{2}$  feet long, are now found; and these are lying prostrate on the ground. A considerable number of the

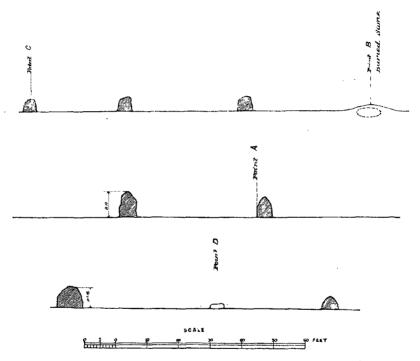


Fig. 2. Developed View of Outer Ring of Tordarroch Circle, in the direction C, B, A, D on Plan.
(See Note to Fig. 1.)

stones forming the intermediate ring, which is 35 feet in diameter outside, are still standing; and others are sloping inward or outward or fallen flat. An entrance passage, from 2 to  $2\frac{1}{2}$  feet wide, is indicated by a double line of stones extending from the south side of the intermediate ring, just described, to the centre, and turning slightly to the

left; and as the intermediate ring is one of the smallest, there appaers to be no space for an inner chamber, unless of a very small size, nor for an inner ring, unless more than usually excentric. No indications of an inner ring can now be seen. In these particulars this circle appears to be exceptional. It may be also noted that, although not in so low a situation as the one at Tordarroch, the view from it, generally speaking, is confined to the valley of the Fearnaig branch of the river.

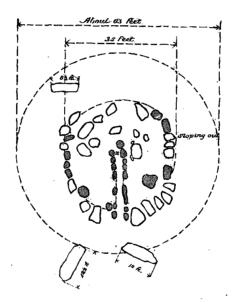


Fig. 3. Ground Plan of Circle at Croftcroy. (See Scale and Note to Fig. 1.)

Circle No. 4.—The Gask circle (fig. 4) is remarkable for being the largest in the whole district. The outer ring is 126 feet in diameter outside, and appears to have originally consisted of ten stones, of which four are still standing, and four lying flat. The intermediate ring is 88 feet in diameter outside, and is nearly complete; but several stones have fallen outward and a few inward. Of the innermost ring or

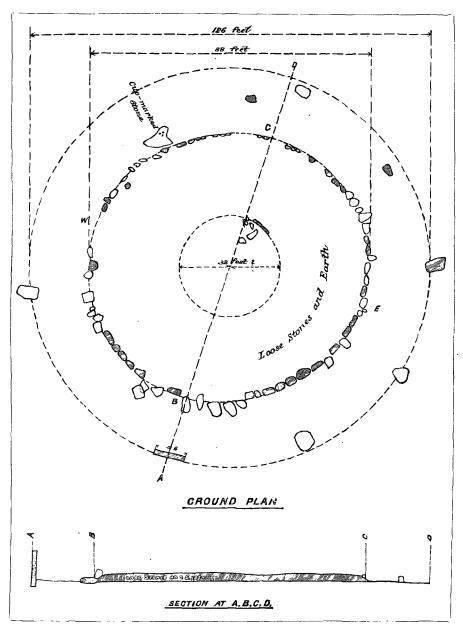


Fig. 4. Circle at Gask, Strathnairn. (See Scale and Note to Fig. 1.)

chamber only two flags sunk on edge into the ground can be seen; and, assuming it to be concentric with the other rings, it was about 32 feet in diameter. The area, within the intermediate ring, is raised from 2 to  $2\frac{1}{2}$  feet above the surrounding ground by what appears, by excavation, to be a mixture of stones and black soil grown over with grass, but which is quite reconcilable with the inference that there was a large central cairn within the intermediate ring, as in the principal group at

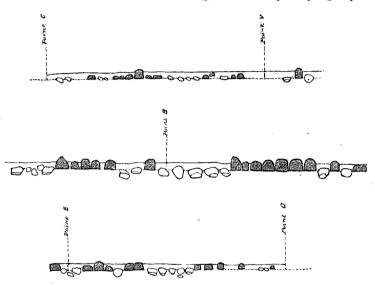


Fig. 5. Developed View of Intermediate Ring of Circle at Gask, in the direction C, W, B, E on Plan. (See Scale and Note to Fig. 1.)

Clava. No trace of an entrance to the central space can be seen in the circumference of, or within, the intermediate ring. By cutting trenches across the area, however, important discoveries might possibly be made in this circle. It may be stated that it is situated on the top, and near the edge of, a slightly elevated plateau or terrace, facing eastward. Outside the intermediate circle, and on the north-west side of it, there is a flat sandstone about 6 feet in diameter, with three cup-markings.

This is probably one of the two stones that are awanting in the north-west portion of the outer circle.<sup>1</sup>

Circle No. 5.—The circle at Midlairg (fig. 6) is situated on a slight eminence on the top of the great terrace of boulder clay and gravel at that place.

It is in a very fragmentary condition, as may be seen by the drawing. The diameter of the outer ring cannot now be ascertained. The inter-

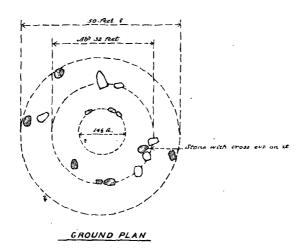


Fig. 6. Circle at Midlairgs.
(See Scale and Note to Fig. 1.)

mediate ring was 32 feet in diameter outside, and the inner ring about 14 feet inside. The latest incident in its history shows in a striking

<sup>1</sup> The cup-markings here referred to, and the others mentioned in this paper, were described by Mr William Jolly in his paper on Cup-Markings; but I cannot concur with him that some other "cup-markings" mentioned by him in connection with these circles are proved to be anything but natural hollows in the stones. The tallest stone at the south side of this circle of Gask, mentioned by Mr Jolly as bearing cup-markings, seems to me to be simply a shaly sandstone flag of rough ripple-marked stratification, in some places roughly imitating cup-markings.

VOL. XVIII.

manner how these interesting relics are disappearing. The largest stone at the south side came under the eyes of a squad of masons building a house in the locality, as an excellent piece of granite; and they cut it up into five lintel pieces, and were dealing in the same way with the rest of the stones, until a gentleman interested in such relics prevented its entire destruction. One of the stones, which appears to have formed the intermediate ring here, and which faces the south-east, is somewhat peculiarly marked. The face of the stone is marked by three vertical grooves or cracks in the stone. The middle crack is slightly enlarged by an iron tool, and a rude cross is formed by cutting another groove across near the top of it. Whether the cross thus formed is a relic of early Christian times, or simply the prank of an idle mason, has not been ascertained. The site of the circle is surrounded by a stone dyke, forming a four-sided enclosure, which is not shown on the drawing.

Circle No. 6.—The Daviot circle is situated on the flat bottom of a slight hollow or amphitheatre, with a partial opening towards the north-east, so that the prospect from the circle is limited in all directions. Of the outer ring, only two stones are now found standing, all the rest having entirely disappeared. Assuming it to have been concentric with the intermediate one, the outer ring was about 94 feet in diameter outside. The intermediate ring is 49 feet in diameter outside, and the inner ring 18 feet in diameter inside. Of the two inner rings nearly one-third of the stones are found standing in their places. Both inner rings are found to be exactly circular in form, but they are not concentric, the centre of the inner ring being  $2\frac{1}{2}$  or 3 feet northeast of the centre of the intermediate one.

Circle No. 7.—The Culdoich circle is situated on the flat land below Culdoich Farm, and is the first of the group of eight circles (No. 7 to No. 14 of the list) all situated on the plain of Clava, and within a distance of 1 mile. The general disposition of the whole group on the ground may be seen on the 25 inches-to-the-mile Ordnance Plan. Returning to the Culdoich circle, we find that the outer ring is entirely removed, except one large stone,  $11\frac{1}{2}$  feet in height, standing on the south-west side. About 40 per cent. of the stones are in place in the intermediate ring, and about 60 per cent. in the inner ring. The inner and

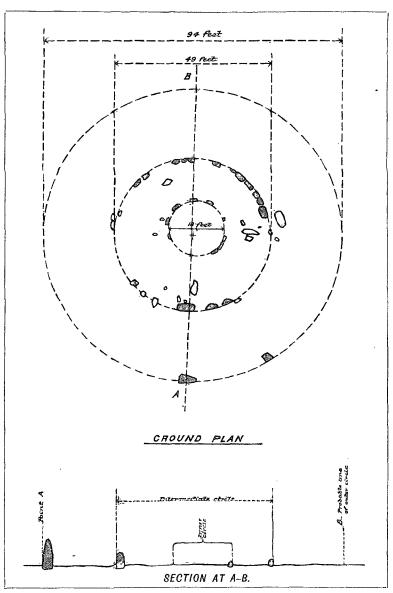


Fig. 7. Circle at Daviot, Ground Plan and Section on line A B. (See Scale and Note to Fig. 1.)

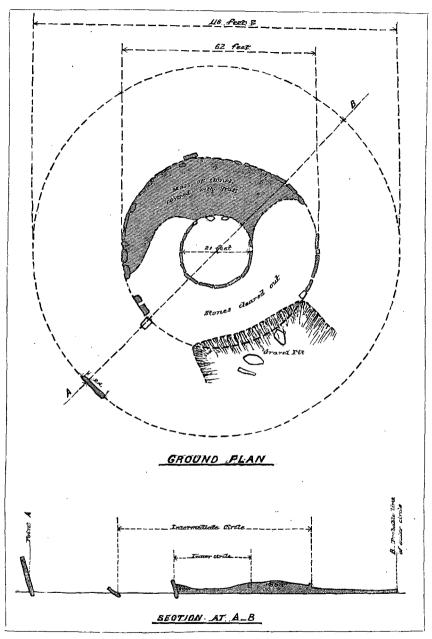


Fig. 8. Circle No. 7, at Culdoich. (See Scale and Note to Fig. 1.)

intermediate rings are, as nearly as possible, concentric, but were carried out with less than the usual attention to the circularity of the curves. The space between the two interior rings is partially filled with small stones to a depth of from 2 to 3 feet. A gravel pit, recently cut into the south-east side of the intermediate ring, has broken down a portion of the structure; and the greater part of the loose stones between the rings has also been recently removed.

Circles Nos. 8 and 9.—All that seems to remain of the circle No. 8, at Milltown of Clava, is a standing stone at the south-west corner of the ruin of the ancient chapel, which is said to have been built within the area of the circle. The grassy mound, representing the walls of the chapel, indicates a building about 30 feet long by 19 or 20 feet broad, with a door on the side facing the south-east. Along with, or rather around the chapel, was enclosed a space, nearly rectangular in shape, and about 130 feet long by from 65 to 70 feet broad, the surrounding fence of which is still clearly marked out by a mound of earth and stones. The space thus enclosed was at one time used as a buryingground. Of the circle itself there remain only one large standing stone and four or five smaller ones. The design of the original structure is so very much defaced that nothing can be said regarding this circle, except that the large stone remaining is 20 yards from the chapel enclosure, and that the circle was on the north or north-east side of the stone.

Circles Nos. 10, 11, and 12.—There is a group of three circles at Balnuaran of Clava that are sometimes mentioned as chambered cairns, and that have been the subject of much notice and discussion by antiquarians for the last two or three generations. In common with the other circles of the district, they have the general characteristics which have been mentioned at the outset. The middle circle of the group is 80 feet north-east of the westward one; and the farthest east is 123 feet north-east of the middle one. The centre of the middle circle, again, is 44 feet north of the straight line drawn through the centres of the other two.

Circle No. 10.—The western circle of the Balnuaran of Clava group (fig. 9 and fig. 10), may be concisely described as follows:—

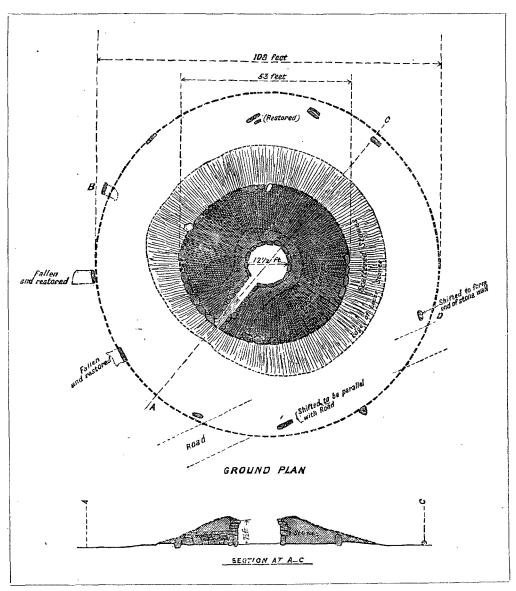


Fig. 9. Western Circle No.10, at Balnuaran of Clava (with central Cairn).

(See Scale and Note to Fig. 1.)

The outer ring is 108 feet in diameter outside, and consists at present of eleven standing stones (as seen in fig. 9, and developed view, fig. 10), but there is a vacant space for a twelfth pillar. Four of these fell to the ground, and have been restored; and two others have been slightly shifted, to make room for the road across the south side of the circle. All except one of the stones of the

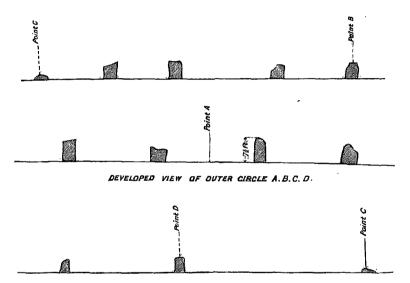



Fig 10. View of outer ring of Circle No. 10, in the direction C, B, A, D.

outer ring are of the shaly sandstone flags found plentifully, in situ, in the district. The intermediate ring which forms the base of the central cairn is 53 feet in diameter outside, and consists principally of granite

<sup>1</sup> Of the four that have been restored to the standing position, one appears to have been tilted up inwards, instead of outwards, by a mistake as to the direction in which it fell. Another was twisted a little, to stand parallel with the road made across the south side of the circle, and another twisted to stand square to the head of a new stone wall of which it forms the head on the other side of the same road! It is a great pity that the whole group of circles in this locality have been so much interfered with in recent times.

and gneiss boulders, covered in some places by small stones which have rolled off the cairn. The inner ring is  $12\frac{1}{2}$  feet in diameter inside, and is made of stones better selected. On this inner ring is built this circular chamber. The wall of the chamber is vertical for a height of about 4 feet, and is then built in the form of a dome, with the stones laid horizontally, and each slightly overhanging or projecting beyond the course below it. The masonry is of good flat stones, but otherwise of a rude description, and not well bonded nor closely jointed. The present height of the chamber is  $7\frac{1}{2}$  feet; and it would require to be 4 or 5 feet higher in order to form a complete dome. The cairn of loose stones is heaped up around the chamber, and the highest point of the cairn is at



CROSS SECTION OF ENTRANCE.

Fig. 11.

present 9 feet above the surface of the ground. There is an entrance to the central chamber from the south-west (S. 39° W.), 2 feet wide at the outer end (fig. 11), and 3 feet at the inner end, and which appears to have been from 4 to  $4\frac{1}{2}$  feet in height. The chambered cairn of this circle is the one that was opened by Mrs Campbell, then residing at Kilravock

Castle, in 1828 or 1829. The result of clearing it out is given by Sir Thomas Dick Lauder in his book on the *Moray Floods*, as follows:—

"I received a most interesting communication from Miss Campbell, informing me that the fragments of two earthen vases were found in the chamber in the interior of the Druidical circle opened at Clava, by Mrs Campbell's orders. It was about 18 inches below the earth,' says Miss Campbell, speaking of the more perfect of the two, 'exactly in the centre of the circle. It was found in a broken and very mutilated state, the whole body of the stones having lain upon it. A quantity of calcined bones were in it and about it, all of which we have. The clay is of the coarsest kind, and the vase is of the rudest make, It has apparently had no cover, but is rounded at the top like a garden pot which it resembles more than anything else. The bottom is flat, the inside very black, from having been burned, the outside red; across the exterior of

<sup>&</sup>lt;sup>1</sup> It has been sometimes stated that it was the eastern circle that was opened by Mrs Campbell; but that is not the case, as may be still ascertained from people on the spot.

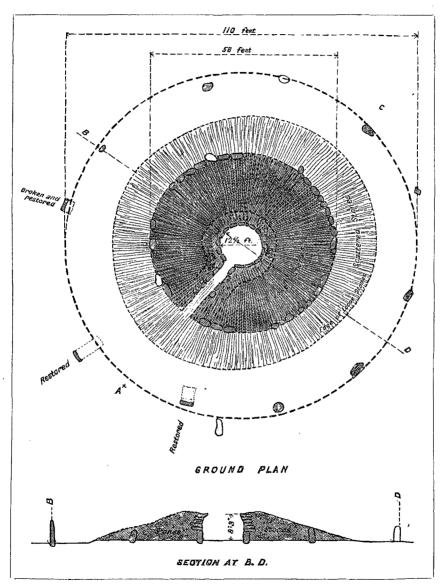


Fig. 12. Eastern Circle No. 12, at Balnuaran of Clava (surrounding a Cairn).

the bottom it measures  $6\frac{1}{2}$  inches, and across the interior exactly 5 inches, and the height, in its fractured state, is  $4\frac{1}{2}$  inches. After clearing away the stones, the interior of the cairn was found to be composed of gravel, but the vase and bones were enclosed in a portion of clay quite distinct from the natural soil."

Circle No. 12.—The eastern circle at Balnuaran of Clava (fig. 12), is almost the same in every respect as the western just described. The outer ring, which is irregular in shape, is 110 feet in diameter

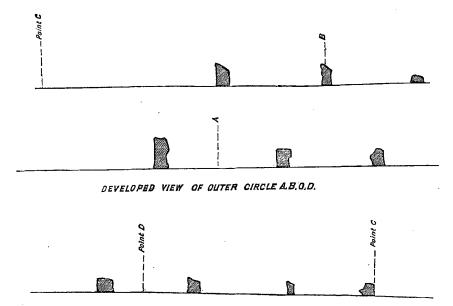


Fig. 13. View of Outer Ring of Circle No. 12, in the direction C, B, A, D.

outside, and was originally formed of either eleven or twelve stones, ten of which still remain. (See the developed view, fig. 13.) Three of the stones have been restored; and one of these also appears, from the marks on the ground, to have been tilted up, like the stone in the western circle, in the wrong direction. The intermediate ring is 58 feet in diameter outside, and the inner ring  $12\frac{1}{2}$  feet diameter inside. The chamber is at present 8 feet in height, at the

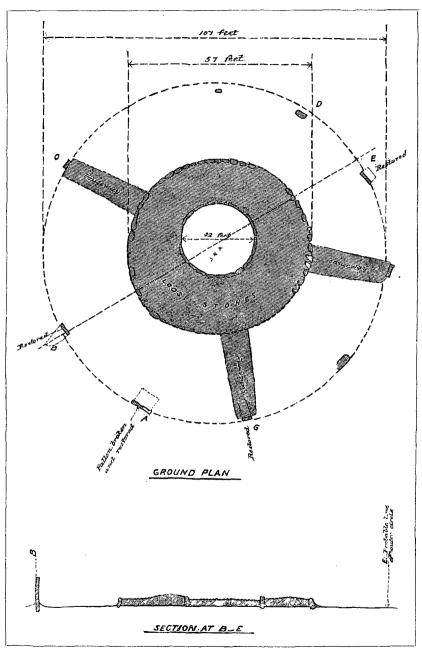


Fig. 14. Middle Circle No. 11, of Balmaran of Clava Group (surrounding a flat Cairn).

highest point, and the passage leading to it  $2\frac{1}{2}$  feet wide. This chamber was cleared out by the late Mr Forbes of Culloden, about thirty years ago, when a few bones were found in it.

Circle No. 11.—The middle circle of this group at Balnuaran of Clava (fig. 14) is different in several respects from the chambered circles east and west of it. Its outer ring is 107 feet in diameter outside, and con-

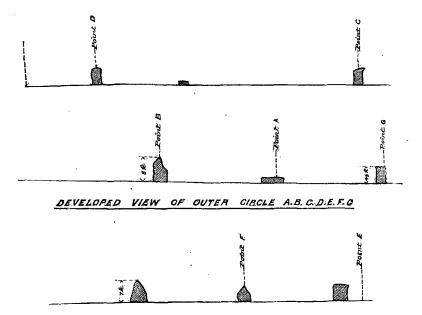


Fig. 15. View of Outer Ring of Circle No. 11, in the direction E, D, C, B, A, G, E. (See Scale and Note to Fig. 1.)

sists of nine stones (see the developed view, fig. 15), but may have originally contained ten or eleven stones. The intermediate ring is 57 feet in diameter outside, and is rather irregular in its shape. The innermost ring is considerably larger than those of the chambered circles east and west of it, being 22 feet diameter inside. There is a mass of loose stones about 3 feet deep in the space between the inner and the inter-

mediate rings, and a less depth of loose stones within the innermost one. There is no trace of a wall having been built on the top of the inner ring, nor of an entrance passage. It may also be remarked that the rings are not strictly concentric,—for the centre of the inner ring is about 5 feet north of that of the outer ring,—while that of the intermediate ring again lies about half-way between the other two. A singular and unique feature of this circle is its having three rudely formed projections or causeways of small stones, about 7 feet in width, in lines radiating from the intermediate ring to three of the stones of the outer ring, one of them pointing to E. 10° S., another to S. 10° E., and

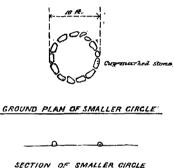


Fig. 16. Smaller Circle at Clava.

the third to W. 25° N. No feature corresponding with these projections has been yet discovered in any other circle. About 50 feet west of this circle is a small ring of stones (fig. 16)—not standing, but simply showing themselves above the surface of the ground, and about 16 feet in diameter outside, which seems to have been an ordinary grave-mound circle. One of the stones forming it is cup-marked.

There is a cup-marked stone in the inner ring of the westward circle, another in the intermediate ring of the middle circle, and a third in the entrance passage of the eastward circle of the group. Another stone at the outer end of one of the causeways is marked on the inner face with small holes, part of them as if made with a pick, and part as if done by

the point of a borer half an inch broad. The marks on this stone are not like those known as cup-markings.

Circles Nos. 13 and 14.—Of these two other circles at Mains of Clava, only one standing-stone and other slight traces remain.

Circles Nos. 15 and 16.—Of two circles at Culchuinneig and Leanach, which were within 200 yards of each other, only two or three standing-stones and some heaps of smaller stones remain.

Circles Nos. 17, 18, and 19.—Of the circle No. 17, on the north bank of the river, at Cantraybruich, only a fragment (fig. 17) remains.

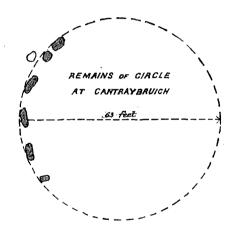


Fig. 17.
(See Scale and Note to Fig. 1.)

It was partly destroyed by the river, and partly by the construction of a mill and other houses (which have now disappeared in their turn) within its area, and more recently by agricultural improvements. The circle No. 18 at Cantraybruich, which was entirely removed many years ago, was in the middle of the adjoining field, in a spot once known as *Croit-an-t-Sagairt*, or the Priest's Croft. Of circle No. 19, on the farm of Dalgrambich, near Cantray House, only one large pillar remains.

Circle No. 20 .- Of the circle at Balanrait, Cawdor, only one tall pillar

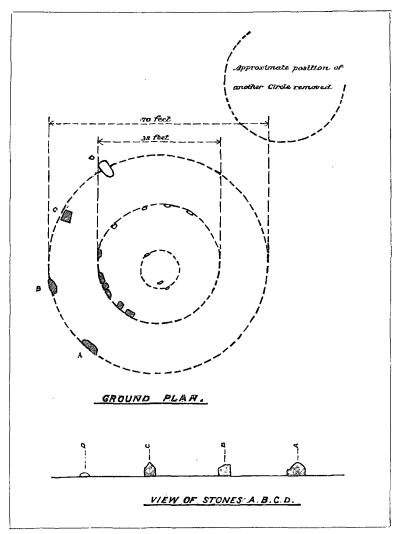


Fig. 18. Circles Nos. 21 and 22, at Little Urchany, Cawdor. (See Scale and Note to Fig. 1.)

of conglomerate sandstone remains. The other stones were buried in the ground, or broken up and removed by the farmer, forty or fifty years ago. Several of the stones were buried where they stood; and an ingenious method was used for breaking some of them. They were first heated by fire, and then suddenly deluged and cracked by cold water. There is a local tradition connected with this circle, that an old man who lived near the spot used to walk three times round the circle each morning before going to his work.

Circles Nos. 21 and 22.—Circles Nos. 21 and 22 were a pair of circles which stood quite close together at Little Urchany, Cawdor. One

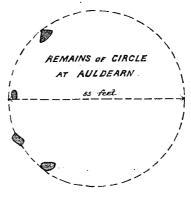


Fig. 19.

is entirely gone, and the other, No. 21, is in the fragmentary state shown in fig. 18.

Circles Nos. 23, 24, and 25.—The circles Nos. 23 and 24 were, respectively, at Auldearn village (fig. 19), and at the Mains of Moyness. Both are in a very imperfect state. No. 25, which was at Golford, near Moyness, has entirely disappeared. The circle at Moyness is often spoken of as having a rocking stone, or ordeal stone, and a causeway in the inner ring. But it will be seen in vol. ii. p. 217 of the Proceedings of the Society of Antiquaries of Scotland that the supposed existence of the ordeal stone was entirely a mistake; and I fear the

"causeway" is also a mistake—at least I could not find it. What is stated by two or three authorities as to there being a "very perfect

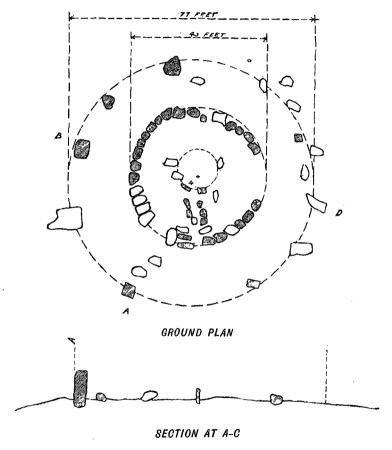


Fig. 20. Circle No. 30, at Leys. Ground Plan and Section on line A, C. (See Section and Note to Fig. 1.)

Druidical circle" on the top of Lethen Bar, in the same neighbourhood, is also an entire mistake, for, being very anxious to see a "very perfect vol. xvIII.

circle," I made a special journey to the spot, but found no stone circle at all, but merely a faint indication of a circular mound or enclosure of earth and small stones covered with heather.

Circle No. 30.—The circle at Druid Temple Farm of Leys, 2 miles south of the town of Inverness (fig. 20), is the most complete one in this neighbourhood. It is situated on a slight eminence, and in a prominent and beautiful situation, overlooking the town of Inverness and the whole valley of the Ness and Moray Firth. The outer ring is about 77 feet in diameter outside, and appears to have been intended to consist of nine, or possibly ten, stone pillars, six of which are still in a standing position. (See the developed view, fig. 21.) Three or four of the

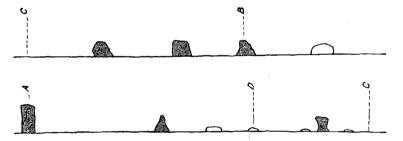


Fig. 21. Developed View of outer ring of Circle at Leys, in the direction C, B, A, D. (See Scale and Note to Fig. 1.)

pillars are very massive blocks. The intermediate ring is about 43 feet in diameter outside, and is not exactly circular in form, nor drawn to the same centre as the other ring, the extent of excentricity being about 3 feet, as may be seen on the plan (fig. 20). Very little trace of the innermost ring can be seen, two stones only being in a standing position; but it appears to have been about 12 feet in diameter inside, and still more off the centre than the intermediate ring. An entrance passage is indicated by an irregular double line of standing stones, of a smaller size, pointing in the direction of S. 5° E. From the irregularities in the form of its different rings, and from the number of large stones that are lying promiscuously on the ground on the outside and inside of the outer ring, it would seem either that this circle has been very roughly handled as a

quarry for stones or otherwise, or that its construction was stopped when half finished, and before the materials collected had been properly placed.

A portion of a twisted three-cornered torc of gold about 22 inches long, and hooked at both ends, was turned up by the plough in a field adjoining in 1824.<sup>1</sup>

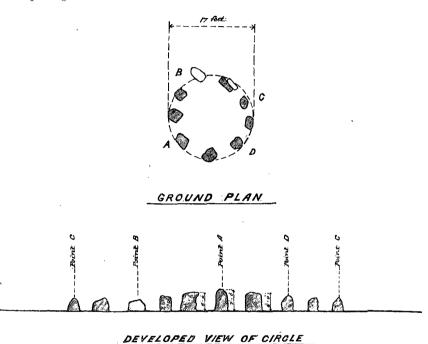


Fig. 22. Ground Plan and Developed View of Circle No. 28, at Torbreck.

(See Scale and Note to Fig. 1.)

In 1881 a small vase or urn was found in a stone cist in the edge of a gravel pit 14 or 15 yards north-west of the circle. It was of burnt clay, reddish outside, and of a bluish-black colour in the inside and in fracture. It was of a plain barrel-shaped pattern, 4 or 5 inches high,

<sup>&</sup>lt;sup>1</sup> See Inverness Courier of March 13, 1851.

 $3\frac{3}{4}$  inches diameter in the middle,  $2\frac{5}{8}$  inches at the bottom, and  $3\frac{1}{2}$  at the top. There appears to be no reason, however, to suppose that this burial had anything to do with the circle.

Circles Nos. 26 to 29 and 31 to 39.—Of the other circles, between the western watershed of the Nairn and the River Ness, very little can be said, as they are generally in a very fragmentary condition. Circle No. 28, at Torbreck (fig. 22), seems to have been interfered with in improving the field in which it stands. The large stones in it appear to belong to an outer ring obliterated. There are drawings of the most complete of the others, namely, Nos. 27 at Kinchyle of Dores, near Scaniport (fig. 23); No. 31 at Stoneyfield of Raigmore (fig. 24) and No. 35 at Newton of Petty (fig. 25), which show nearly all that can be said regarding them.

Points of Difference in Circles.—A few remarks as to the particulars in which the circles differ from one another:—

They are not uniform in the dimensions, either of their outer or interior rings. The outer ring, so far as they admit of measurement, are from 63 to 126 feet in diameter outside, and are on average about 96 feet; the intermediate rings are from 32 to 88 feet outside, and on average about 53 feet; and the innermost rings from 12 to about 30 feet inside, and are on average about 19 feet. The number of stones forming the outer rings, judging from the eight or nine cases in which they can be counted, ranged from 9 to 12 in number, the average number being between 10 and 11.

An entrance to the central ring can be distinguished in four or five instances only, and its direction varies from S. 5° E. to S 41° W., the average direction being S. 18° W., or nearly in the direction of the sun at one o'clock in the afternoon.

Of those cases in which the different rings are clearly defined, about one-third are decidedly excentric,—that is to say, the outer and interior rings are not drawn from one fixed centre.

It is only in two circles at Clava that a chamber is found to be constructed on the innermost ring. In four others, as well as in these two circles, traces are found of a cairn of stones having existed between the intermediate and innermost rings. It has been argued by some

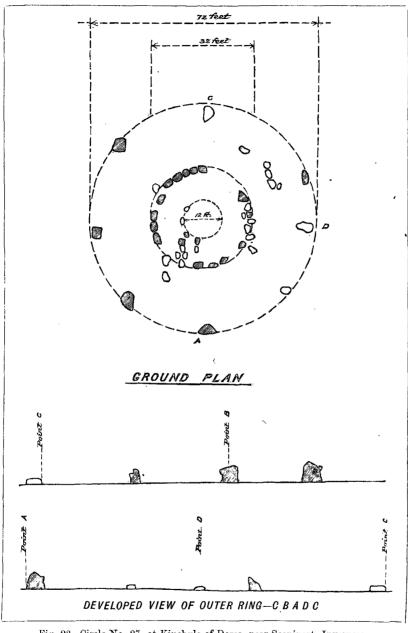


Fig. 23. Circle No. 27, at Kinchyle of Dores, near Scaniport, Inverness, (See Scale and Note to Fig. 1.)

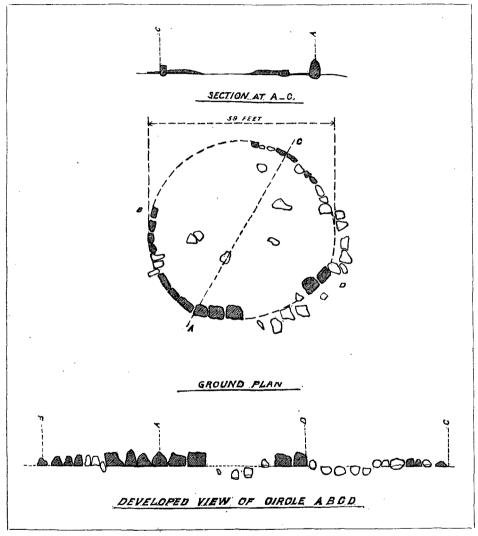


Fig. 24. Circle No. 31, at Stoneyfield of Raigmore. (See Scale and Note to Fig. 1.)

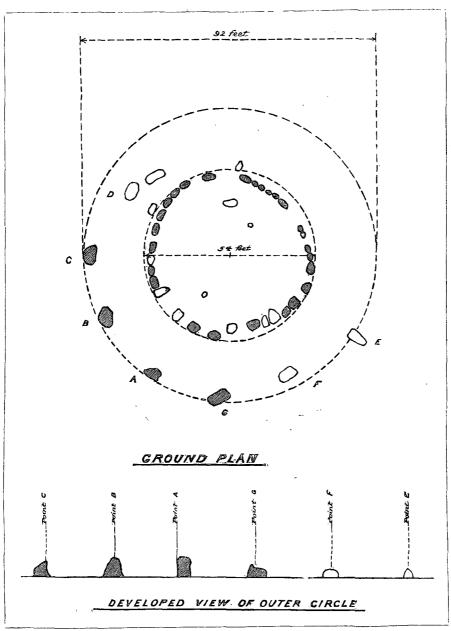


Fig. 25. Circle No. 35, at Newton of Petty. (See Scale and Note to Fig. 1.)

 ${\bf Table} \ of \ the \ Dimensions \ and \ other \ Particulars \ of \ the \ Circles.$ 

No. of Circle.	Locality.	Diameter of Outer Ring,— outside.	Diameter of Intermediate Ring,—outside.	Diameter of Inner Ring,— inside.	Number of Stones in Outer Ring.	Concentric, or Excentric.	Central Cairn, or Chamber.	Direction of Entrance.	Position of Cup-markings.	General Remarks.
	Circles in Strathnairn.	Feet.	Feet.	Feet.			,		'	
1	Aberarder				•		•••		S.W. side of	Cleared away.
2	Tordarroch	115	70	24	.9	Concentric	•••	{	Intermediate Ring	Stones of outer ring very heavy.
3	Crofteroy	about 63	35			<b>?</b>	{ (Entrance ) only seen) }	S. 3° E.		Much destroyed. Internal chamber small, or excentric.
4	Gask	126	88 {	about 32	} 10	Concentric	{ Remains of } Cairn }	{	N. side of Intermediate Ring	Only two or three stones of inner ring left.
5	Midlairg	ś	32	14?			•••			Rude cross on one stone.
6	Daviot	about 94	49	18		Excentric				Only two stones of outer ring left.
7	Culdoich, Clava .	about 116	62	21		Concentric?	$\left\{ egin{array}{ll} \operatorname{Central} \\ \operatorname{Cairn} \end{array}  ight\}$			Much destroyed.
8 & 9	Miltown of Clava .									Ruin of an ancient Chapel on site of No. 8.
10	Balnuaran of Clava .	108	53	$12\frac{1}{2}$	12	Concentric	$\left\{ egin{array}{c} { m Chambered} \ { m Cairn} \end{array}  ight\}$	s. 39° W. {	S.W. side of Inner Ring	Two urns with bones found in chamber, 1829.
11	Balnuaran of Clava .	107	57	22	10 or 11	Excentric	$\left\{ egin{array}{ll} \operatorname{Central} & \\ \operatorname{Cairn} & \end{array}  ight\}$	· {	Intermediate Ring	Radiating Causeways; no entrance passage.
12	Balnuaran of Clava .	110	58	$12\frac{1}{2}$	11 or 12	Concentric	$\left\{ egin{array}{l}  ext{Chambered} \  ext{Cairn} \end{array}  ight\}$	s. 41° w. {	In Entrance Passage	A few bones found in chamber about 1850.
13	Mains of Clava		•••							One stone of outer ring left.
14	Mains of Clava .		about 50	18		?				Fragmentary.

15 & 16	Culchuinneig and Leanach	•••						•••		Fragmentary.
17	Cantraybruich.		about 63		1		.			Fragmentary.
18	Cantray bruich .							•••		Cleared away.
19	J Dalgrambich,		1		1			•••		One tall stone re-
19	Cantray	•••			•••	•••		•••		maining.
20	Balanrait, Cawdor .				į !					One tall stone re-
	1 '							•••	·	\ _ maining.
21	Little Urchany .	70	38	š	9 ?	Concentric?		•••		Fragmentary.
22 23	Little Urchany . Auldearn	•••				•••	,		•••	Cleared away.
24 24	Movness Mains	•••	about 55			•••	`	•••		Fragmentary. Fragmentary.
25	Golford, Moyness	•••				•••	•••	***	•••	Cleared away.
	donord, moyness .	•••				***	•••		•••	Cleared away.
	Circles between Strath- nairn and River Ness.									
26	Aldourie			l '		l				Shifted out of field.
27	Kinchyle	72	32	12	10	Concentric				Much destroyed.
28	Torbreck			17						Inner ring only re-
		•••		1.7		i		•••		maining.
29	Culduthel									Fragmentary.
30		77	43	š.	9	Excentric		S. 5° E.		Innering destroyed or not completed.
31	Stoneyfield, Raigmore		59					•••		Much destroyed.
32	Culloden Station .								•••	Fragmentary.
33	Culloden Tileworks.						•••			Fragmentary.
34	Cullearnie (east end)	•				•••		•••		Fragmentary.
35	Newtown of Petty .	92	54		12	Concentric	l l		ļ <b>.</b>	Inner ring entirely
36	· · ·									gone.
37		•••						•••	•••	Fragmentary.
38 38	Damanual of Dalcross	•••						•••		r ragmentary.
& 29	Flemington?	•••	•••					***		Cleared away.
	Averages—	96	53	19	10 to 11	30 per cent. excentric.	Cairns 6 Cairns with chambers 3	Average S. 18° W.	Position not uniform.	General Remark,— No Circle in the district is found complete in all respects; and there is no uni- formity in the dimensions or other particulars here tabulated.

•

archæologists that the complete design, in every case, would include a central chamber and surrounding cairn, like those at Clava; and, with regard to this point, it must be admitted that the intermediate ring is in all cases built in such a way as to lend weight to such an There is too little information, however, to conclude that inference. there was a regularly built central chamber in every case. One thing is certain, from the various irregularities of construction which have just been referred to, and that is, that there was no mathematical correctness or precision applied in the laying out or building of these singular From the occasional excentricity of the different rings it might be further inferred, with some probability, that the outer rings were first set up and afterwards the interior rings. This seems to be as much as can be fairly inferred from mere measurements, so far as the group of circles in this district is concerned.

Tabulated Particulars.—A table on which the dimensions and certain other particulars of the circles can be seen, in one view, is inserted on preceding page.

## Monday, 9th June 1884.

## SIR WILLIAM FETTES DOUGLAS, P.R.S.A., in the Chair.

A Ballot having been taken, the following Gentlemen were duly elected Fellows:—

Angus J. Beaton, C.E., Bangor, North Wales.

James Bett, Factor to the Earl of Breadalbane, Bolfracks, Aberfeldy.

James Ellis, 14 Castle Street.

Alexander Macdonald, 28 Lynedoch Street, Glasgow.

Alexander C. M'Intyre, 99 Renfield Street, Glasgow.

George Shaw Aitken, Architect, Broughty Ferry.

THOMAS L. GALBRAITH, Town-Clerk, Stirling.

The following Donations to the Museum and Library were laid on the table, and thanks voted to the Donors:—

(1,) By John Evans, D.C.L., LL.D., Hon. Mem. S.A. Scot. Medal of the Numismatic Society of London, in Bronze.

Anniversary Address to the Numismatic Society of London. 8vo. 1883.

On a Hoard of Bronze Objects found in Wilburton Fen, near Ely. Reprinted from the *Transactions of the Society of Antiquaries*.

(2,) By A. H. MILLAR, F.S.A. Scot., the Author.

The Black Calendar of Scotland. Sm. 4to. 1884.

(3.) By P. H. M'KERLIE, F.S.A. Scot., the Author.

The Earldom of Marr, with Sketch of the Times. 8vo. pp. 68.

(4.) By F. T. BARRETT, Librarian.

Reports of the Mitchell Library, 1874-1883.

(5.) By the MASTER OF THE ROLLS.

Matthaei Paris Chronica Majora. Vol. VII.

Registrum Epistolarum J. Peckham Arch. Cantuar. Vol. I.

(6.) By the Kent Archæological Society.

Archæologia Cantiana, Proceedings of the Archæological Society of Kent. Vol. XV. 8vo. 1884.

The following Purchases, acquired by the Purchase Committee for the Museum and Library, 30th November 1883 to 7th June 1884, were also exhibited:—

- 1. Collection of flint Implements from Burghead, comprising eleven Arrow-heads, some imperfect; fifty-four Scrapers of various sizes, and one hundred and forty Flakes, worked or unworked.
- 2. Celt of felstone,  $4\frac{3}{4}$  inches in length, 2 inches across the cutting face, the edges planed flat; Celt of felstone, 4 inches in length, 2 inches across the cutting face, oval in the cross section; Celt of felstone, 3 inches in length,  $1\frac{1}{2}$  inch across the cutting face, oval in the cross section, and tapering to the butt,—all found at Newlands, on the Lyne Water, Peeblesshire.

- 3. Collection of flint Arrow-heads from Kincardineshire, viz., four with barbs and stems, and four leaf-shaped, from Arbuthnot; and two with barbs and stems, and four leaf-shaped, from Glenbervie.
- 4. Collection of flint Implements from Duffus, Elginshire, viz., three Arrow-heads with barbs and stems; one Arrow-head, leaf-shaped; twenty-three Scrapers of various sizes; and seventy-five Flakes, worked or unworked.

Also an ancient Font of sandstone, 12 inches in diameter and 7 inches in height, the cavity 8 inches diameter and 3 inches in depth.

- 5. Seven collections of flint Implements, from the Sands at Findhorn, numbering about 840 specimens.
- 6. Neck Ornament of silver, from Barbadoes, formed of a solid rod, tapering both ways from the centre, and bent to three-quarters of a circle, with recurved ends terminating in knobs, over which is slipped a loop of the length of a quarter of the circle, ornamented with two sixpences of the reign of Queen Victoria, to fasten and complete the necklet. The thicker portion of the necklet is ornamented with patterns of punched lines and dots, and on one of its central panels there is a line of engraved characters, undecipherable.
- 7. Collection of flint Implements, from the parish of Drainie, Elginshire, consisting of ten Arrow-heads, fifty-five Scrapers of various sizes, and one hundred and ninety Flakes, worked or unworked.
- 8. Urn, 5 inches high by 5½ inches across the mouth, rudely ornamented with parallel lines and irregular rows of impressions made by a blunt-pointed implement. The urn was found with an unburnt interment in a cist under a cairn on the Milton Hill, about half-way between Tarfside and Invermark, parish of Lochlee, Forfarshire.
- 9. Perforated Implement of greenstone, 5 inches by 4, with a hole through the centre 2 inches diameter, found near Neidpath; and perforated Stone Hammer of greenstone, with incurved sides,  $5\frac{1}{4}$  inches in length by 2 inches in breadth and 1 inch in thickness in the centre, the perforation for the handle  $\frac{3}{4}$  inch in diameter, from Harelaw Muir, parish of Currie, Mid-Lothian; Socket Stone for the spindle of the upper mill-stone of a meal or barley mill, from Glencorse.
  - 10. One-third Sword Dollar of James VI.

- 11. Eight collections of flint Implements (Arrow-heads, Scrapers, and Flakes, worked or unworked), from the Culbin Sands, amounting to over 1000 specimens.
- 12. Two wrought iron Door Snecks, with tirling-pins, and piping-iron, with screw for affixing it to the edge of a table.
- 13. Celt of flinty slate, 5 inches in length by 3 inches across the cutting face, from Mellerstein, Berwickshire; Celt of greenstone, 11 inches in length by  $3\frac{1}{2}$  inches across the cutting face, from Earlston, Berwickshire; Bronze Palstave,  $6\frac{1}{2}$  inches in length by  $2\frac{1}{2}$  in greatest breadth across the cutting face, found at Clintshill, near Stow, Selkirkshire.

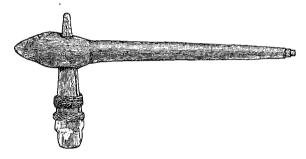


Fig. 1. Axe of diorite in its handle, from New Guinea (19 inches in length).

- 14. Two Candle-holders of wrought iron, on tripod stands.
- 15. Highland Pistol of brass, by Murdoch, one of the Doune makers, 12 inches in length, with engraved ornamentation.
- 16. Polished Celt of greenstone,  $3\frac{1}{4}$  inches in length by  $1\frac{3}{4}$  inch across the cutting face, from Ratho, Mid-Lothian.
- 17. Collection of Stone Implements from New Guinea, most of them in the original hafting as used by the natives of that island, viz.:—

Polished Adze-head of diorite, 12 by  $5\frac{1}{2}$  inches, thin, and finely shaped.

Polished Adze-head of similar form and material, 57 by 3 inches.

Axe of diorite, mounted in its handle (fig. 1). The axe-head is inserted in the split end of a round piece of wood and secured by lash-

ings of twisted grass, the butt end of the piece of wood in which the axe is so mounted being tapered off and inserted in a circular hole passing through the thick end of the handle. The wooden mount which carries the axe is 6 inches in length; the axe-head projects 2 inches beyond the end of the mounting, and the handle which carries the mount is 19 inches in length.

Axe-head, in its mounting of wood, secured by a lashing of cords of twisted grass. The mounting is 12 inches long, and tapered at the butt

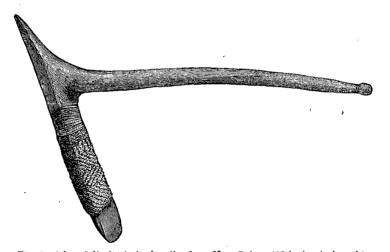


Fig. 2. Adze of diorite in its handle, from New Guinca (22 inches in length).

for insertion in a perforated handle (as in fig. 1). The axe-head projects about  $2\frac{1}{2}$  inches from the end of the mount.

Axe-head, similarly mounted, and almost of the same size.

Adze of diorite, in its handle of a single piece, made of a kneed branch, the handle 22 inches in length, the knee carrying the adze-head 14 inches in length, the adze-head projecting from the end of the knee 4 inches.

Adze of diorite, in its handle of one piece, made of a kneed branch (fig. 2), the handle 22 inches in length, the knee which carries the adze-

head 15 inches long; the adze-head projecting from the end of the knee  $2\frac{1}{2}$  inches, and firmly secured in the split by a plaited lashing of cords made of twisted grass.

Adze of diorite, in its handle of one piece, made of a kneed branch similar to the others, the handle 13 inches in length, the knee 5 inches, and the adze-head projecting from the end of the knee  $2\frac{1}{2}$  inches.

Carved Handle of a Stone Axe (without the axe-head), 22 inches in length.

Carved Handle of a Stone Adze (without the adze-head), 22 inches in length.

Club or Mace of the Motu tribe (fig. 3) headed with a perforated ball



Fig. 3. Stone Mace-head of the Motu Tribe, New Guinea (37 inches diameter).

or thick disc of reddish pophyritic stone  $3\frac{7}{8}$  inches in diameter, ornamented with concentric grooves, crossed at right angles by grooves radiating from the centre. The stone mace-head is fixed on the end of a stout handle  $28\frac{1}{8}$  inches in length.

Club or Mace of the Motu tribe, headed with a flat circular waterworn pebble  $3\frac{1}{2}$  inches diameter, naturally shaped, and perforated in the centre for insertion of a handle. The handle is 28 inches in length.

Club or Mace of the Motu tribe (fig. 4), headed by a finely shaped and polished disc of granite, 6½ inches diameter, perforated in the centre for insertion of a handle. The handle is 29 inches in length.

18. Polished Celt of felstone, 10 inches in length by  $3\frac{1}{2}$  inches across the cutting face, from Burnhouse, Wiston, Lanarkshire.

Polished Celt of felstone, 8 inches in length by  $2\frac{3}{4}$  inches across the cutting face, from Castlehill, Peeblesshire.

- 19. Door Sneck of wrought iron, with tirling-pin; Candle-holder of wrought iron.
- 20. Perforated Stone Implement, a water-worn pebble with a hole worked through the centre; Weaver's Fan of Feathers,—both from Perthshire.
- 21. History of Liddesdale, Ewesdale, Eskdale, Wauchopedale, and the Debateable Land. By Robert Bruce Armstrong. Part I. 4to. 1884.

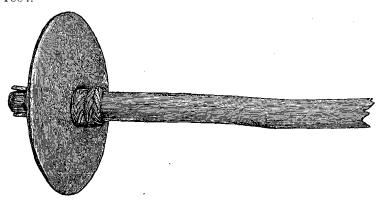


Fig. 4. Club or Mace, with stone head, of the Motu Tribe, New Guinea (64 inches diameter).

- 22. Collection of Cases relating to Scottish Burghs. 3 vols. 4to.
- 23. The Philological Society's English Dictionary. Part I. folio. 1884.
- 24. Collection of Pamphlets relating to the Covenants and Civil War, &c. 2 vols.
- 25. The Charters of the Priory of Beauly, with Notices of the Priories of Pluscardine and Ardchattan, &c. By E. Chisholm Batten. 8vo. 1877.
  - 26. Henderson's Family History of Caithness. 4to. 1884.
  - 27. The Book of the Sword. By R. F. Burton. Imp. 8vo. 1884.

There were also exhibited-

(1) By Rev. R. MITCHELL-INNES, through Mr SMITH, of Messrs Marshall & Sons, George Street.

Five Communion Flagons and Chalice and Paten of pewter, from Old St Paul's Church, Edinburgh.

The following Communications were read:-