

25 Years of Practical Digital Preservation: A Tale of Community- Driven Evolution

Who Are We? or Where Did We Come From?

Purpose: Community Need

The Primary Record is Destroyed

The Record is Time-Sensitive


The Sector and its outputs were growing

The Community Thrives on Shared Knowledge





Providing Access: Archsearch



▼ RESOURCE

- OADS Archive 3010
- OCanmore 334635
- Clwyd-Powys Archaeological Trust 65185
- O Defence of Britain Archive 20172
- O Dyfed Archaeological Trust 32625
- O Exeter City HER 971
- OGlamorgan-Gwent Archaeological Trust 23994
- O Greater London HER 70118
- O Grey Lit Library 34288
- O Gwynedd Archaeological Trust 12671
- O Historic England National Inventory 309810
- O Historic England NRHE Microfilm Index 7119
- OHistoric England NRHE
 Excavation Index 160701
- O Historic Milestones Survey 26277
- Olsle of Man HER 1723
- OLake District National Park HER 15437
- OMerseyside HER 17950
- OMOLA Archive 3169
- O National Museums & Galleries

OASIS - Reporting Events

- Online form
- Used by all fieldworkers
- Records event level data
- Data accessible by HERs& NMRs
- Upload of 'Grey Literature'
- Record acts as metadata for report



Online AcceSs to the Index of archaeological investigationS

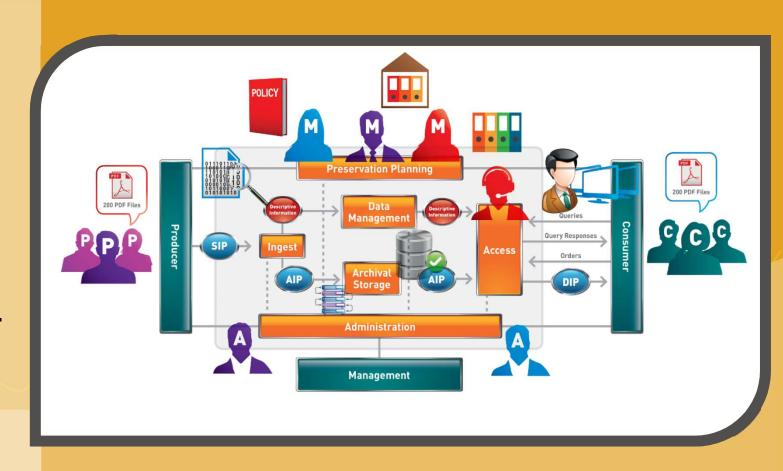


Developing Collections



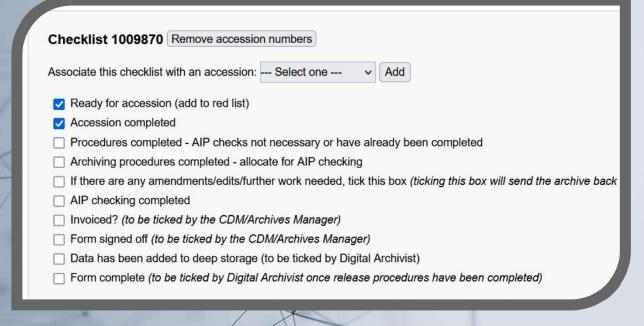
The First Digital Archivists

- Digital Preservation by Migration
- Front-loading processing and description
- Copying to longterm storage
- Online access
- Technical skills





Managing our collections



- Purpose
- Content
- Method of Creation
- Attributes
- Relationships
- Constraints and Dependencies

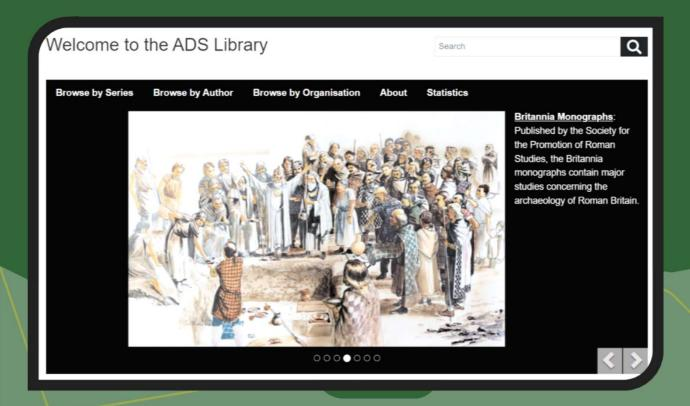


Managing our objects

- Purpose
- Content
- Method of Creation
- Attributes
- Relationships
- Constraints and Dependencies



The ADS Library



- · OASIS
- Digitised Journals and Monographs
- Internet Archaeology
- Publisher Feeds
- Grey Literature
 Scanning Projects
- Grey Literature from ADS Archives



OASIS – all things to all people

Users may be interested to know that OASIS

- holds details on 116229 historic environment projects in the UK
- has enabled 70169 reports to be made publicly available in the ADS Library
- is used by 4267 people
- used by 2165 organisations

In the last 3 months alone

- 2677 records created
- 2881 reports released



Figures from the OASIS Dashboard: https://oasis.ac.uk/dashboard/



Archiving Large Infrastructure

Projects

HS2 Historic Environment Digital Archive

High Speed Two Ltd., 2021.

Introduction

Overview

Collections Map

HS2 Collections:

Phase One

Phase 2a

Phase 2b

Metadata

Usage Statistics

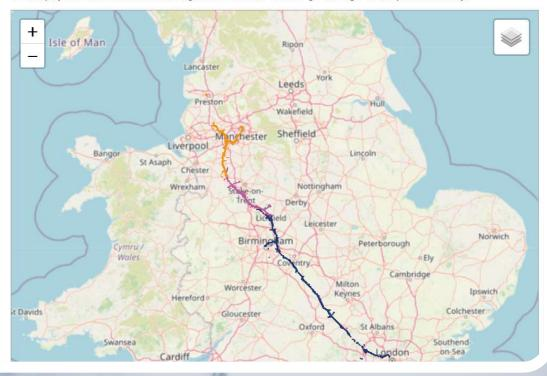
Data copyright © High Speed Two Ltd. unless otherwise stated

This work is licensed under a The Open Government Licence (OGL).

HS₂

Downloads

Below is a map of the project area. This map provides a preview of the phases of HS2. Use the layers button in the top right corner of the map to navegate the different previews. Once a layer is displayed on the map, you can zoom in to investigate or click the area to go through to the phase directly.



Curatorial Strategy

..."to put forward a vision and pathway to achieving a richer value-added archive through more efficient and effective metadata collection, creation, and use."

Jenny O'Brien ADS Curatorial Strategy 2020

Long-term aims

Based on the challenges and opportunities we have going forward

DISCOVERY

Allow users to search for objects across collections (A1)



Introduce exhibits and events to promote our collections (A3)

VALUE

Expand use of linked data (B1)

Improve access and display to images (B2)

Create engaging collections (B3)

BALANCE

Change our workflow to give greater priority to re-use (C1)

Maintain a modern and relevant website (C2)

RECOGNITION

Show an object's preservation pathway on the website (D1)

Show metadata source and development on the website (D2)


Increase use of staff subject knowledge (D3)

CHANGE

Adopt change planning into strategies and task allocation (E1)

Expand user engagement and interaction (E2)



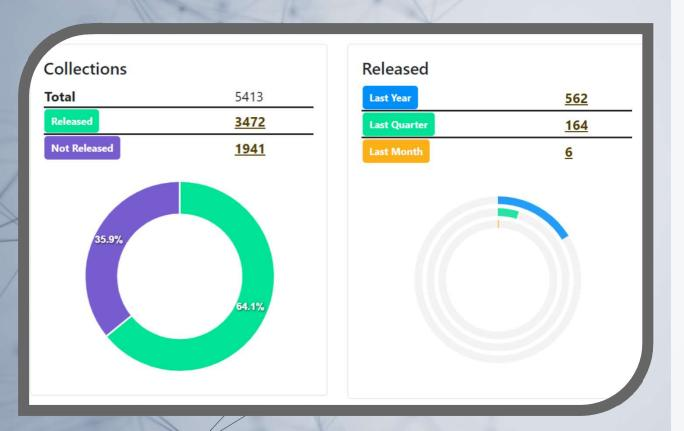


Icons made by Flat Icons and Eucalyp from

The ADS now




The Current Archive



At the time of our last annual report:

- 33.3 Tb data
- 327 file formats
- 39,374 processes carried out
- **3,905,936 files**
- 5269 total collections

Broader Community




From Archaeological Professionals and Academics...

To...







Our Procedures

- File Structure
- Filenames
- Version Control
- Discard policy
- Backup
- Security
- Documentation



ADS Main Website Back to Archives Search |

Images from a Trial Trench Evaluation at The Smithies, Athersley, Barnsley, 2022. York Archaeology, 2023. https://doi.org/10.5284/1108965. How to cite using this DOI

Downloads

Introduction Downloads Metadata Usage Statistics

Data copyright © York Archaeology unless otherwise stated

This work is licensed under a Creative Commons Attribution 4.0 International License.





Primary contact York Archaeology 47 Aldwark York

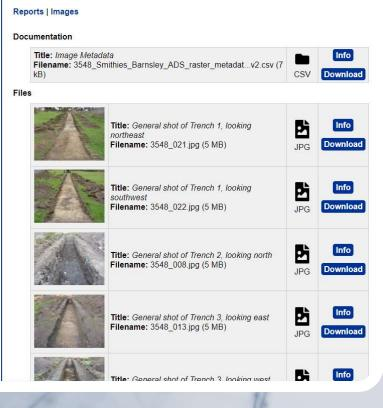
England Tel: 01904 663000 Fax: 01904 663024

YO1 7BX

Send e-mail enquiry

Resource identifiers

ADS Collection: 5325
DOI:https://doi.org/10.5284/1108965
How to cite using this DOI



A Standard Archive

- Appraise data and documentation (metadata)
- Accession data into file store
- Add collection-level metadata into Collections Management System
- Add file-level metadata into Object Management System
- Define Data Types
- Create preservation copies (normalised to stable formats)
- Create dissemination copies (normalised to web accessible formats)
- Create web pages using database-driven web page templates
- Ensure any image/video/3D model previews are working correctly
- Mint DOI and release web pages
- Copy to long-term backup

Current Resources

- One Director (Julian Richards)
- One Deputy Director
- Three Managers.
- Four Application Developers.
- Eight Digital Archivists.
- One Internet Archaeology Editor.
- One Financial Administrator.
- A cost centre, hosted by the Department of Archaeology at the University of York.



A partridge in a pear tree. Picture: Getty





Collaborating

- Quarterly exec meetings
- Monthly team meetings
- Monthly project/strategy meetings
- Fortnightly individual catch-ups
- Weekly all-staff checkin meetings

The Plans!

- Effective Description and Presentation
- Mapping
- Collections Care
- Curated Collections
- More efficient data deposit
- External catalogues



Credit: Melinda Sue Gordon Copyright: © 2007 Warner Bros. Entertainment Inc. U.S., Canada, Bahamas & Bermuda. © 2007 Village Roads





The Dreams!

To find out more...

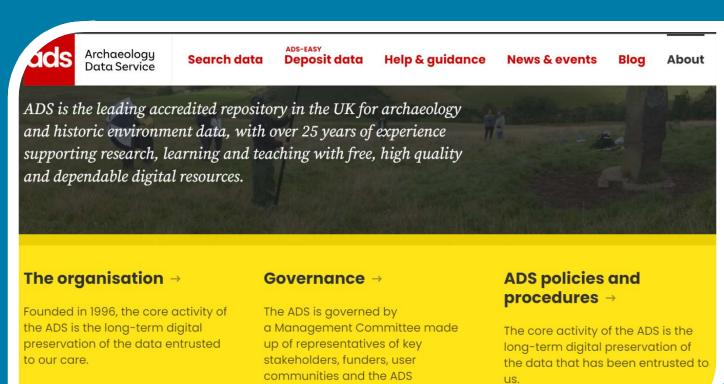


Blog via the ADS website archaeologydataser vice.ac.uk

About Pages

Help & Guidance for Data Management advice

Guides to Good Practice



and Internet Archaeology internal

management team.





Thank you





www.archaeologydataservice.ac.uk



help@archaeologydataservice.ac.uk