

LINDSEY ARCHAEOLOGICAL SERVICES

00/12

17/

Allington Sub Zone

Dry Doddington Replacement Mains

NGR: SK 8500 4662 Site Code: DDM 00 LCNCC Museum Accn. No.: 2000.33

Archaeological Watching Brief

Report prepared for

Anglian Water Services Ltd


by G. Tann

LAS Report No. 417 May 2000

25 WEST PARADE · LINCOLN · LN1 1NW

TELEPHONE 01522 544554 · FACSIMILE 01522 522211 · EMAIL las@lasarchaeology.demon.co.uk

3 0' WM 00 woD WarroD enidenfondi. Releasion Wolessfon Į L



Contents

Lists of Figures and Plates	
Summary	1
Introduction	1
Archaeological Background	1
The Watching Brief	1
Conclusion	2
Acknowledgements	2
Archive Summary	2
Figures and Plates	

Į

ļ

ļ

Į

Į

ĺ

Figures and Plates

Figures

- Fig. 1 Location of Dry Doddington (C based on the 1999 Ordnance Survey 1:50,000 Landranger map, Sheet 130. © Crown Copyright, reproduced with the permission of the Controller of HMSO. LAS Licence No. AL 50424A).
- Fig. 2 Location of trenches NE of St. James' Church, Main Street, Dry Doddington (based on the 1:1250 plan dwg. no. WAT 02772/061, supplied by Anglian Water Services Ltd. © Crown Copyright, reproduced with the permission of the Controller of HMSO. LAS Licence No. AL 50424A).

Plates

- **PI.1** St. James' Church, Dry Doddington (looking south). Trench 1 was sited at the front left of the photograph, at the base of the slope.
- PI. 2 Clay deposits and backfill of earlier service trenches, in the western side of Trench 1.

Allington Sub Zone Dry Doddington Replacement Mains Archaeological Watching Brief NGR: SK 8500 4662

Site Code: DDM 00 LCNCC Museum Accn. No.: 2000.33

Summary

Monitoring of a small trench for a new main found no evidence for significant archaeological deposits or features.

Introduction

Lindsey Archaeological Services (LAS) was commissioned by Anglian Water Services Ltd in January 2000 to conduct an archaeological watching brief during excavation of a pipe trench for a replacement water main in Main Street, Dry Doddington (Fig. 1). Monitoring had been requested by the County Archaeological Officer in a letter to the Conservation Section of Anglian Water Services Ltd, dated 26th August 1999. The trench was excavated on 25th April 2000.

Archaeological Background

Close to the medieval church, which stands on a raised site, there was the potential for medieval settlement remains and possibly burials (Pl. 1).

The Watching Brief

Method

The monitored trench was excavated by machine, close to existing services. Prior to this, another trench had been opened and backfilled to the north. Trench numbers were assigned by LAS for recording purposes.

1. A single trench was opened in the roadside verge to the NE of St. James' Church in order to connect two existing pipes. Most of the trench cut through the backfill of the two existing pipe trenches, and the fill of an adjacent telephone cable duct. Where deposits had not been disturbed, the topsoil was about 0.3m thick, above a mixed yellow/brown clay with pebbles (PI. 2). Shaley rock was encountered 0.85m below the surface.

To the north of the church, the ground is artificially raised, sloping down towards Hill Top Farm House. Part of this area may have been used as the medieval burial ground, but no archaeological features or finds were seen in the trench.

A trench at the junction of Manor House Lane and Main Street was not monitored.

LAS 417/00

Conclusion

No archaeological remains were found. The watching brief found that the monitored ground had been considerably disturbed in the past when existing services had been installed.

Acknowledgements

LAS is grateful to Anglian Water Services Ltd and their contractors AHLCO for their co-operation during the monitoring project.

Illustrations were prepared by Mick McDaid, and the report was collated and produced by Jane Frost.

Geoff Tann Lindsey Archaeological Services 18th May 2000

Archive Summary

Anglian Water Services plans Annotated copies of AWS plans Photographs (colour prints, LAS film nos. 00/48/6-8, including those used in this report) Correspondence

LAS 417/00

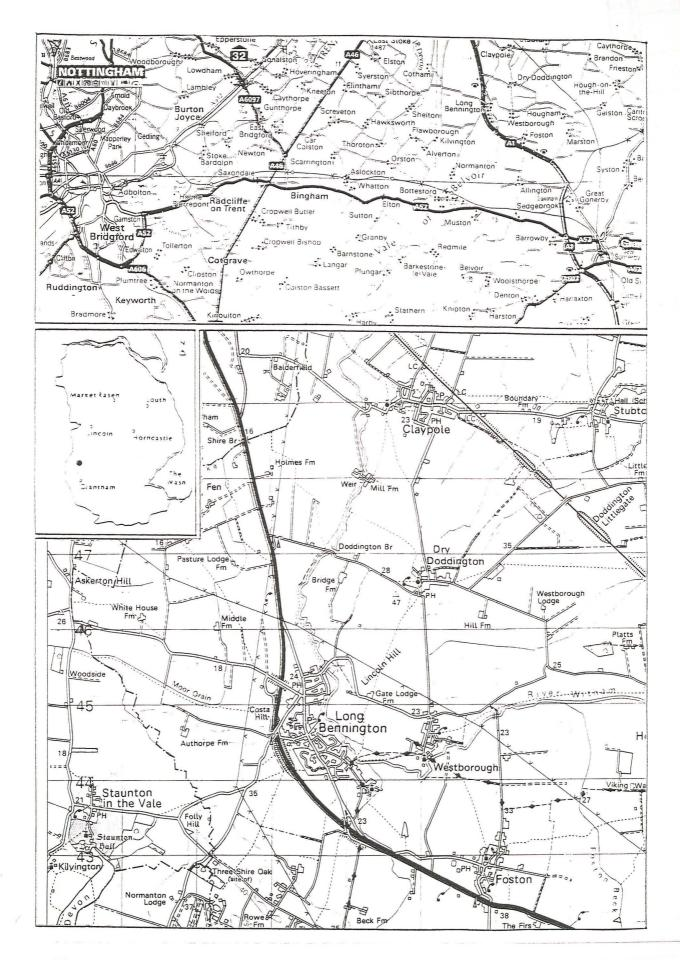
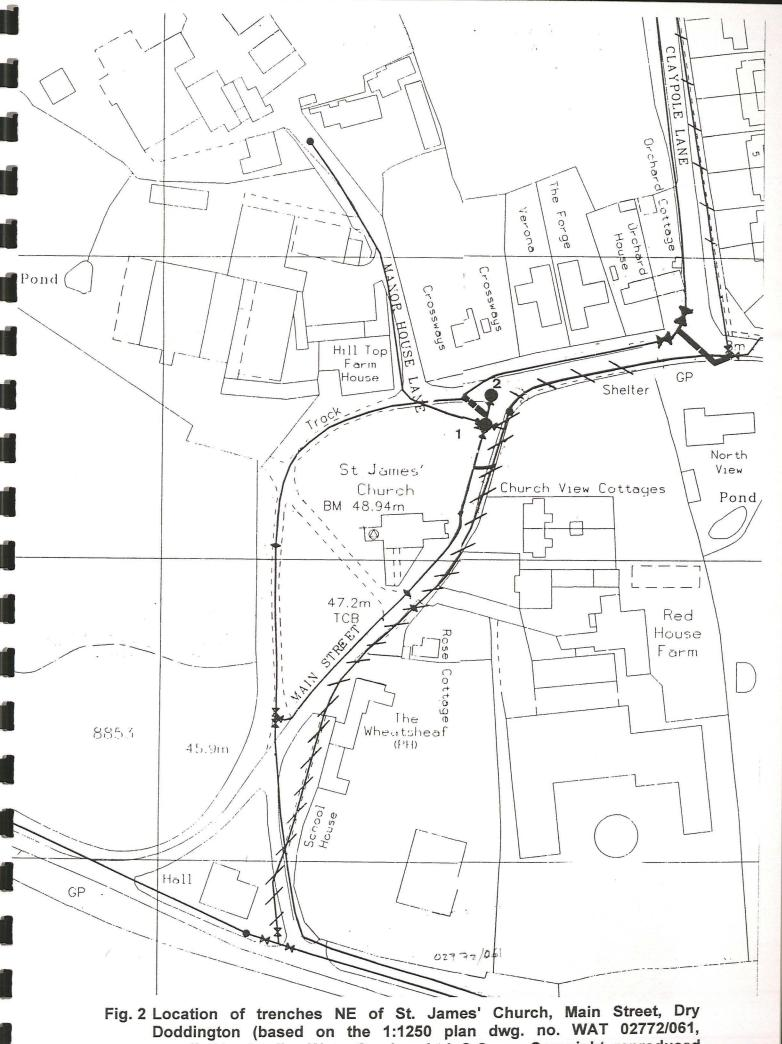


Fig. 1 Location of Dry Doddington (C based on the 1999 Ordnance Survey 1:50,000 Landranger map, Sheet 130. © Crown Copyright, reproduced with the permission of the Controller of HMSO. LAS Licence No. AL 50424A).



supplied by Anglian Water Services Ltd. © Crown Copyright, reproduced with the permission of the Controller of HMSO. LAS Licence No. AL 50424A).



I

F

Í

- Pl. 1 St. James' Church, Dry Doddington (looking south). Trench 1 was sited at the front left of the photograph, at the base of the slope.
- PI. 2 Clay deposits and backfill of earlier service trenches, in the western side of Trench 1.

