CONDITIONS SURVEY
A158 BURGH LE MARSH BYPASS,
BURGH LE MARSH
LINCOLNSHIRE
(BMBE04)

1 12278



A P S
ARCHAEOLOGICAL
PROJECT
SERVICES

CONDITIONS SURVEY A158 BURGH LE MARSH BYPASS, BURGH LE MARSH LINCOLNSHIRE (BMBE04)

Work Undertaken For Jacobs Babtie on behalf of Lincolnshire County Council



Lincolnshire
-IN PARTNERSHIPBabtie



February 2005

Report Compiled by Mark Williams

National Grid Reference: TF 4727 6708 - TF 5162 6471

A.P.S. Report No. 34/05

ARCHAEOLOGICAL PROJECT SERVICES



Conservation Services

1 5 MAR 2005

Highways & Planning Directorate

Burgh Le Marsh Bypass Condition Survey.

Condition survey shows the ground conditions before the excavation and the ground conditions after the excavation and backfilling was completed.

| Trench no. | Notes | Direction of photo | Plate No. |
|------------|--|--------------------|-----------|
| Trench 1 | Dry conditions on excavations and back filling, very low crop visible | Looking south | Pl. 1 |
| Trench 2 | Dry conditions on excavation and back filling, low crop on field | Looking south | Pl. 1 |
| Trench 3 | Dry conditions on excavation. Low crop visible. | Looking west | Pl. 2 |
| Trench 4 | Dry conditions on excavation and backfilling | Looking northwest | Pl. 2 |
| Trench 5 | Dry conditions on excavation and backfilling, no crop visible in the field | Looking east | Pl. 3 |
| Trench 6 | Dry conditions on both the excavation and backfilling of the trenches | Looking west | Pl. 3 |
| Trench 7 | Dry conditions – rough ground | Looking northeast | Pl.4 |
| Trench 8 | Dry conditions, rough pasture. | Looking southeast | Pl. 4 |
| Trench 10 | Dry conditions, low crop | Looking north | Pl. 5 |
| Trench 11 | Dry conditions, low crop | Looking southwest | Pl. 6 |
| Trench 12 | Dry conditions. | Looking southwest | Pl.6 |
| Trench 13 | Dry condition. Low crop | Looking southwest | Pl. 7 |
| Trench 14 | Dry conditions. Low crop | Looking northwest | Pl. 7 |
| Trench 15 | Dry conditions, low crop | Looking east | Pl. 8 |
| Trench 16 | Dry conditions, low crop | Looking east | Pl. 8 |
| Trench 17 | Dry conditions, low crop | Looking east | Pl. 8 |
| Trench 18 | Dry conditions, low crop | Looking east | Pl. 8 |
| Trench 19 | Dry conditions, low crop | Looking east | Pl. 8 |
| Trench 20 | Dry conditions, low crop | Looking east | Pl. 8 |
| Trench 21 | Dry conditions, rough grass | Looking north | Pl. 9 |
| Trench 22 | Dry conditions, low crop | Looking northeast | Pl. 9 |
| Trench 23 | Dry conditions, rough grass | Looking | Pl. 10 |
| Trench 24 | Dry conditions, rough grass | Looking east | Pl. 10 |
| Trench 25 | Dry conditions, rough grass | Looking north | Pl. 11 |
| Trench 26 | Dry conditions, rough grass | Looking southwest | Pl. 11 |
| Trench 27 | Not excavated | | |
| Trench 28 | Dry conditions, Trench turfed and recovered) | Looking west | Pl. 12 |
| Trench 29 | Dry conditions, Trench turfed and re turfed | Looking north | Pl. 13 |
| Trench 30 | Dry conditions rough pasture, some flooding but relatively dry on back filling | Looking southeast | Pl. 13 |
| Trench 31 | Dry conditions some flooding, rough pasture, turfed and re turfed. | Looking southwest | Pl. 14 |

| Trench no. | Notes | Direction of photo | Plate No. |
|------------|---|--------------------|-----------|
| Trench 32 | Dry conditions, turfed and returfed. | Looking north | Pl. 14 |
| Trench 34 | Dry condition, low crops | Looking west | Pl. 15 |
| Trench 35 | Dry conditions, low crops | Looking south | Pl. 16 |
| Trench 36 | Dry conditions turfed as re turfed | Looking north west | Pl. 17 |
| Trench 38 | Dry conditions, turfed and re turfed | Looking west | Pl. 18 |
| Trench no. | Notes | Direction of photo | Plate No. |
| Trench 1 | Dry conditions on excavations and back filling, very low crop visible | Looking south | Pl. 1 |
| Trench 2 | Dry conditions on excavation and back filling, low crop on field | Looking south | Pl. 1 |
| Trench 3 | Dry conditions on excavation. Low crop visible. | Looking west | Pl. 2 |



Trench 1, Pre excavation (looking north)



Trench 1, Post excavation (post excavation)



Trench 2, Pre excavation (looking south)



Trench 2, post excavation (looking north)



Trench 3, pre excavation (looking north east)



Trench 3, Post excavation (looking west)



Trench 4, pre excavation



Trench 4 post excavation



Trench 5, Pre excavation (looking east)

Trench 5, Post excavation (looking east)

> Trench 6, Pre excavation (looking east)

Trench 6, Post excavation (looking west)



Trench 7, Pre excavation (looking northeast)




Trench 7, post excavation (looking southwest)



Trench 8, Pre excavation (looking southeast)



Trench 8 post excavation (looking southeast)



Trench 10 pre excavation (looking north)



Trench 10 post excavation (looking north)



Trench 11, Pre excavation (looking south east)




Trench 11, Post excavation (looking south east)



Trench 12, Pre excavation (looking north west)



Trench 12, Post excavation (looking south east)



Trench 13, Pre excavation (looking south west)



Trench 13, Post excavation (looking southwest)



Trench 14, Pre excavation (looking northwest)



Trench 14, Post excavation (looking northwest)





Trench 21, Pre excavation (looking north)



Trench 21, Post excavation (looking north)



Trench 22, Pre excavation (looking north)



Trench 22, Post excavation (north east)



Trench 23, Pre excavation (looking west)

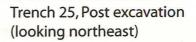
Trench 23, post excavation (looking east)


Trench 24, Pre excavation (looking east)

Trench 24 Post excavation (looking east), Trench 23 visible in background



Trench 25, Post excavation (looking north)





Trench 26, Post excavation (looking southwest)



Trench 26, post excavation (looking southwest)



Trench 28 pre excavation (looking west)



Trench 28 post excavation (looking east)



Trench 29 Pre excavation (looking north)



Trench 29, Post excavation (looking west)



Trench 30, Pre excavation (looking west)



Trench 30, post excavation (looking south east)



Trench 31 Pre excavation (looking north) (see previous for post excavation)



Trench 31 Post excavation (looking southwest)



Trench 32, Post excavation (looking north)

Plate 14 Trenches 31 and 32



Trench 34, Pre excavation (looking northwest)



Trench 34, Post excavation (looking northwest)



Trench ,34-35 pre excavation Looking north east



Trench 34 Post excavation (looking west)



Trench 35 Post excavation (looking south)

Plate 16, Trenches 34 and 35



Trench 36 looking NE Pre ex



Trench 36 post ex



Trench 37, pre ex



Trench 37, Post ex (looking west)



Trench 38, below left pre ex, post ex below right



Plate 18, Trenches 37 and 38