Residential Development at Sauchen, AB51 7JU Report on archaeological evaluation





Alison Cameron Cameron Archaeology 17 June 2013

Residential Development at Sauchen, AB51 7JU Report on archaeological evaluation

CONTENTS

| 1 | BACKGROUND | 3 |
|----|---------------------------------|----|
| 2 | ARCHAEOLOGICAL BACKGROUND | 4 |
| 3 | THE ARCHAEOLOGICAL EVALUATION | 5 |
| 4 | CONCLUSIONS AND RECOMMENDATIONS | 8 |
| 5 | ACKNOWLEDGEMENTS | 8 |
| 6 | REFERENCES | 8 |
| AP | PENDIX 1 PHOTOGRAPHS | 9 |
| AP | PENDIX 2 CONTEXTS | 14 |

ILLUSTRATIONS

(top) Trench 1 showing 0.2m topsoil and sandy subsoil; facing NE (bottom) flint core from Tr 2 context 200 SF1

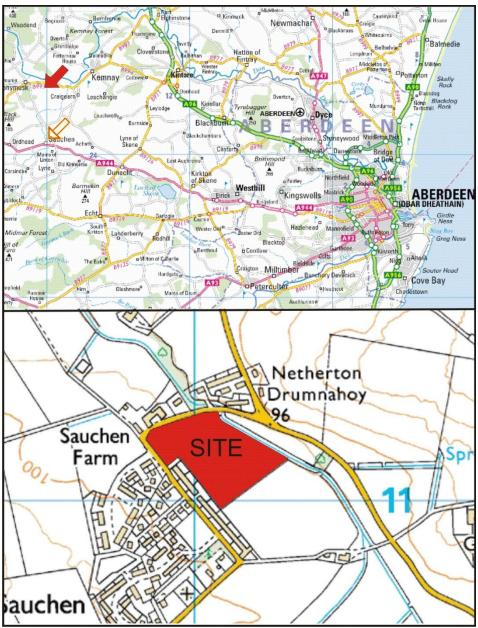
| Illus 1 Location plan | 3 |
|---|---|
| Illus 2 Site layout | 4 |
| Illus 3 Plan showing trenches, the proposed development plan and the Cluny Burn | 5 |
| Illus 4 Trench 10 palaeochannel F5 the west bank of former line of Cluny Burn | 6 |
| Illus 5 stone drain F1 Trench 3 | 6 |
| Illus 6 Trench 6 F3 (top) and F4 (bottom) showing china and glass | 7 |
| Illus 7 Two faces of the flint core from Trench 2 context 200 | 7 |

SUMMARY

A 7% archaeological evaluation was carried out at the site on 10-11 June 2013. No archaeological features were identified as the site had shallow topsoil and sandy subsoil. One flint core was found in the topsoil of Trench 2. It is recommended that no further archaeological work is required during this current development.

1 BACKGROUND

- 1.1 Kirkwood Homes Ltd are proposing a residential expansion to the village of Sauchen, which lies 3 miles west of Dunecht and 10 miles west of Aberdeen. The site (see Illus 1) is located immediately to the east of the existing village and falls gently towards the Cluny Burn which runs along the site's eastern boundary.
- 1.2 The site is divided into two phases of development (Area 1 and Area 2; Illus 3) and this evaluation is for Area 1 only which is 3.5 hectares in size. The site is located at NJ 70066 11059, at a height of 90-100m OD in the parish of Cluny.
- 1.3 The work was commissioned by Allan Rae, Kirkwood Homes and this evaluation was carried out pre-application.
- 1.4 All the archaeological work was carried out in the context of Scottish Planning Policy (SPP) Planning Advice Note (PAN 2/2011) and Scottish Historic Environment Policy (SHEP), which state that archaeological remains should be regarded as part of the environment to be protected and managed.



Illus 1 Location plan (Contains Ordnance Survey data © Crown copyright and database right 2013)



Illus 2 Site layout (copyright Kirkwood Homes Ltd)

2 ARCHAEOLOGICAL BACKGROUND

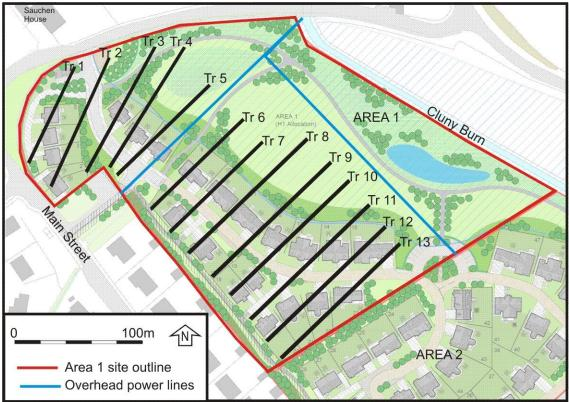
- 2.1 There are no Scheduled Ancient Monuments within 1km of the proposed development site and no known archaeological sites within the boundary of the proposed Area 1 and Area 2 development. There is a documentary record to a manor (NMRS NJ61SE12) in the area of this village (Bogdan and Bryce 1991, 28).
- 2.2 At the south edge of the site if the Mill of Sauchen, a watermill (NMRS NJ71SW92).
- 2.3 Immediately east of Netherton of Drumnahoy farmhouse is the site of a souterrain, discovered before 1854 (NJ71SW9). It was described as similar to that at Culsh (NJ50NW0001). Jervise (1875-9, 135) records that plague victims were buried here in 1666 and Colonel Fraser confirmed to Stuart (1855, 263) that on an estate plan of 1789 the area is marked 'pest graves' and was left uncultivated and bones have subsequently been found at this location. Colonel Fraser described the souterrain as having a narrow sloping ditch or path leading down to the entrance, of 3ft high by 2ft wide, the sides of which were formed by stone posts. There were rough steps, for about nine feet, to where there was a notch in the wall for door posts. The souterrain was about 51ft long, 4ft wide and 6ft high. It terminated in a circular chamber of about 6ft diameter. at the time of the discovery there was only 12ft of the roofing in situ. This was c 1ft below the surface. It was sited on a spur with commanding views to the south-east and west.

- 2.4 Areas of rig and furrow earthworks survive 1km NE of the current site at Cairnfold (NJ71SW 59 and NJ71SW 60) and also NNW of Sauchen in the grounds of Cluny Castle (NJ61SE 72 AND NJ61SE 73).
- 2.5 Sauchen does not appear on the early area maps such as Gordon's mid 17thcentury A Map of East Coast of Scotland (which shows Cluny); Blaeu's Atlas of 1654 shows 'L Sachin' on the west side of a watercourse, presumably the Cluny Burn; , 'Drum na hoy' on the west side and 'Cluny' to the north. There are no features or sites within the proposed development site on the First, Second or Third Edition OS maps.

3 THE ARCHAEOLOGICAL EVALUATION

A 7% evaluation was carried out of the 3.5 hectare site on 10-11 June 2013 using a 25 ton tracked machine with a flat-edged ditching bucket. Thirteen trenches were excavated concentrating on the west side of the site as the east side is in the flood plain of the Cluny Burn and is not being developed (Illus 3).

Several modern pits were uncovered filled with sand and containing modern china and glass; these may have been dig for sand extraction or rubbish disposal. Several drains including stone drain F1 and ceramic pipes F7, F8 and F9 were recorded but all were modern. A trench up to 1.5m wide and running NNW-SSE across the field from Sauchen House may be associated with an electric supply as it crosses the field at the location of one of the overhead power cable poles. The topsoil in the field was generally light dry loam and a flint core was found in Trench 2 (Illus 7). The subsoil was sand and gravels with silt in the base of palaeochannel F5.



Illus 3 Plan showing trenches, the proposed development plan and the Cluny Burn



Illus 4 Trench 10 palaeochannel F5 the west bank of former line of Cluny Burn



Illus 5 stone drain F1 Trench 3



Illus 6 Trench 6 F3 (top) and F4 (bottom) showing china and glass (above ranging rod)



Illus 7 Two faces of the flint core from Trench 2 context 200.

4 CONCLUSIONS AND RECOMMENDATIONS

A 7% archaeological evaluation was carried out at the site on 10-11 June 2013. No archaeological features were identified as the site had shallow topsoil and sandy subsoil. One flint core was found in the topsoil of Trench 2. It is recommended that no further archaeological work is require during this current development.

5 ACKNOWLEDGEMENTS

Thanks to Allan Rae and Alan Thomson, Kirkwood Homes and Bruce Mann and Claire Herbert, Aberdeenshire Archaeology Service.

6 **REFERENCES**

Bogdan and Bryce, N and I B D 1991 'Castles, manors and 'town houses' survey', *Discovery Excav Scot*, 28.


Jervise, A 1875-9 Epitaphs and inscriptions from burial grounds and old buildings in the north-east of Scotland with historical, biographical, genealogical and antiquarian notes, 2v Edinburgh, Vol. 2, 135.

Stuart, J 1855 'On the earlier antiquities of the district of Cromar, in Aberdeenshire', *Proc Soc Antiq Scot, vol.1*, 263.

Cameron Archaeology 45 View Terrace Aberdeen AB25 2RS 01224 643020 07581 181057 cameronarch@btinternet.com www.cameronarchaeology.com Company registration no 372223 (Scotland) VAT registration no 990 4373 00

APPENDIX 1 PHOTOGRAPHS







Sauchen, Aberdeenshire, AB51 7JU (CA0108-2013) Cameron Archaeology

| Photo no | Description | Trench | Facing |
|---------------|--|--------|--------|
| DSC_6449-6467 | Flint core SF 1 Tr 2 context 200 | 2 | |
| DSCF6210 | Trench 1 NE end | 1 | SW |
| DSCF6211 | Trench 1 NE end | 1 | SSW |
| DSCF6212 | Trench 1 NE end showing loose dry shallow topsoil (disturbed | 1 | SW |
| | previously?) and loose sandy subsoil | | |
| DSCF6213 | machine | 1 | |
| DSCF6214 | Sand-filled trench seen in all trenches | 1 | |
| DSCF6215 | centre of Trench (with Sauchen House in background) | 1 | |
| DSCF6216 | Modern plough marks | 1 | |
| DSCF6217 | SW end with Sauchen House in background | 1 | |
| DSCF6218 | SW end with Sauchen House in background | 1 | NE |
| DSCF6219 | SW end | 2 | NE |
| DSCF6220 | SW end | 2 | NE |
| DSCF6221 | Sand and gravel bands in subsoil | 2 | NE |
| DSCF6222 | Clay patch in natural | 2 | NE |
| DSCF6223 | SW end of trench with stone drain and dump of glass and | 2 | SW |
| | pottery | | |
| DSCF6224 | NE end | 3 | SW |
| DSCF6225 | stone drain F1 | 3 | SW |
| DSCF6226 | SW end | 4 | NE |
| DSCF6227 | stoney and sand natural subsoil | 4 | NE |
| DSCF6228 | SW end sandy natural subsoil | 4 | NE |
| DSCF6229 | trench complete | 4 | NE |
| DSCF6230 | NE end | 5 | SW |
| DSCF6231 | stone drain F1 | 5 | NE |
| DSCF6232 | stoney and sand natural subsoil | 5 | NE |
| DSCF6233 | trench complete | 5 | NE |
| DSCF6234 | trench complete | 5 | NE |
| DSCF6235 | SW end of Trench | 6 | NE |
| DSCF6236 | gravel subsoil | 6 | NE |
| DSCF6237 | edge of old course of Cluny Burn | 6 | NE |
| DSCF6238 | F3 and F4 | 6 | NE |
| DSCF6239 | modern pot and glass in F3 and F4 | 6 | NE |
| DSCF6240 | modern pot and glass in F3 and F4 | 6 | NE |
| DSCF6241 | modern pot and glass in F3 and F4 | 6 | SW |
| DSCF6242 | modern pot and glass in F3 and F4 | 6 | SW |
| DSCF6243 | panoramas from Tr 6 | | |
| DSCF6244 | panoramas from Tr 6 | | |
| DSCF6245 | panoramas from Tr 6 | | |
| DSCF6246 | panoramas from Tr 6 | | |
| DSCF6247 | F7 | 7 | SW |
| DSCF6248 | F7 | 7 | SW |
| DSCF6249 | F7 | 7 | SW |
| DSCF6250 | F7 | 7 | NE |
| DSCF6251 | F2 | 7 | NE |

| DSCF6252 | trench completed | 7 | NE |
|----------|---|----|-----|
| DSCF6253 | SW end of trench | 8 | NE |
| DSCF6254 | machine | 8 | NE |
| DSCF6255 | panorama | 8 | NE |
| DSCF6256 | F2 | 8 | NNW |
| DSCF6257 | F2 looking toward Sauchen House and overhead power cables | 8 | NNW |
| DSCF6258 | SW end | 8 | NE |
| DSCF6259 | panorama from Tr 8 F2 | 8 | |
| DSCF6260 | panorama from Tr 8 F2 | 8 | |
| DSCF6261 | SW end | 8 | SW |
| DSCF6262 | septic tank | 8 | SW |
| DSCF6263 | septic tank | 8 | SW |
| DSCF6264 | sewer F8 | 8 | SW |
| DSCF6265 | NE end of trench | 9 | SW |
| DSCF6266 | NE end of trench | 9 | NE |
| DSCF6267 | NE end of trench | 9 | NE |
| DSCF6268 | gravel subsoil | 9 | NE |
| DSCF6269 | gravel subsoil | 9 | NE |
| DSCF6270 | NE end | 10 | SW |
| DSCF6271 | NE end | 10 | SW |
| DSCF6272 | NE end | 10 | NW |
| DSCF6273 | F10 | 10 | SW |
| DSCF6274 | F5 | 10 | SW |
| DSCF6275 | F5 | 10 | SW |
| DSCF6276 | F5 | 10 | SW |
| DSCF6277 | F5 | 10 | SW |
| DSCF6278 | F5 | 10 | NE |
| DSCF6279 | gravel in Cluny Burn base F5 | 10 | NE |
| DSCF6280 | NE end of trench | 11 | SW |
| DSCF6281 | sand and gravel natural | 11 | NE |
| DSCF6282 | F5 | 11 | SW |
| DSCF6283 | F5 | 11 | SW |
| DSCF6284 | NE end of trench gravel base of F5 Cluny Burn | 11 | NE |
| DSCF6285 | SW end | 12 | NE |
| DSCF6286 | sand and gravel natural | 12 | NE |
| DSCF6287 | sand and gravel natural | 12 | NE |
| DSCF6288 | F5 | 12 | NE |
| DSCF6289 | F5 | 12 | NE |
| DSCF6290 | NE end of trench | 13 | SE |
| DSCF6291 | NE end of trench | 12 | ESE |
| DSCF6292 | NE end of trench | 12 | SE |
| DSCF6293 | NE end of trench | 12 | SE |
| DSCF6294 | views from NE end Tr 12 | 12 | N |
| DSCF6295 | views from NE end Tr 12 | 12 | N |
| DSCF6296 | views from NE end Tr 12 | 12 | NNW |
| DSCF6297 | NE end of trench | 12 | NNW |

| NE end of trench | 12 | SW |
|------------------|--|--|
| F5 | 13 | SW |
| F11 sand band | 13 | SW |
| F11 sand band | 13 | SW |
| F11 sand band | 13 | SW |
| panorama | 13 | |
| panorama | 13 | |
| F2 | 13 | SW |
| F2 | 13 | SW |
| F2 | 13 | N |
| Tr 13, 12, 11 | 13 | NW |
| panorama | 13 | NW |
| panorama | 13 | NW/N/NE |
| SW end of trench | 13 | NE |
| SW end of trench | 13 | NE |
| | 5 11 sand band 11 sand band 11 sand band 211 sa | 55 13 11 sand band 13 11 sand band 13 11 sand band 13 11 sand band 13 211 sand band 13 banorama 13 banorama 13 52 13 52 13 52 13 52 13 52 13 52 13 52 13 52 13 53 13 54 13 55 13 56 13 57 13 57 13 58 13 |

APPENDIX 2 CONTEXTS

| Context no | Description | Trench |
|------------|---|---------|
| F1 | stone-filled trench 30cm wide | 1, 2, 3 |
| F2 | 1-1.5m sand-filled trench leading from Sauchen House across field to SE | all |
| F3 | round gravel-filled pit, modern glass and pottery | 6 |
| F4 | round gravel-filled pit, modern glass and pottery | 6 |
| F5 | NNW-SSE palaeochannel, old course of Cluny Burn and flood plain | 6-13 |
| F6 | NNW-SSE stone-filled trench 30cm wide | 6 |
| F7 | SW-NE drain? | 7 |
| F8 | SW-NE drain and septic tank | 8 |
| F9 | SW-NE drain? | 10 |
| F10 | round gravel-filled pit, modern glass and pottery | 10 |
| F11 | sand-filled trench | 12, 13 |
| 100 | topsoil Trench 1 | 1 |
| 200 | topsoil Trench 2 | 2 |
| 300 | topsoil Trench 3 | 3 |
| 400 | topsoil Trench 4 | 4 |
| 500 | topsoil Trench 5 | 5 |
| 600 | topsoil Trench 6 | 6 |
| 700 | topsoil Trench 7 | 7 |
| 800 | topsoil Trench 8 | 8 |
| 900 | topsoil Trench 9 | 9 |
| 1000 | topsoil Trench 10 | 10 |
| 1100 | topsoil Trench11 | 11 |
| 1200 | topsoil Trench 12 | 12 |
| 1300 | topsoil Trench 13 | 13 |