# Tulloch Street Car Park, Forres, Moray, IV36 1PB Data Structure report for watching brief on cable trench (DSR)



Stuart Farrell and Alison Cameron Cameron Archaeology Ltd 19 April 2019

#### **CONTENTS**

1	BACKGROUND	3
2	ARCHAEOLOGICAL BACKGROUND	4
3	THE WATCHING BRIEF	6
4	CONCLUSIONS AND RECOMMENDATIONS	6
5	REFERENCES	7
ΑP	PENDIX 1	8
ΑP	PENDIX 2 MAPS	25
ΑP	PPENDIX 3 PHOTOGRAPHS	27

#### **ILLUSTRATIONS**

# **Cover trench facing N**

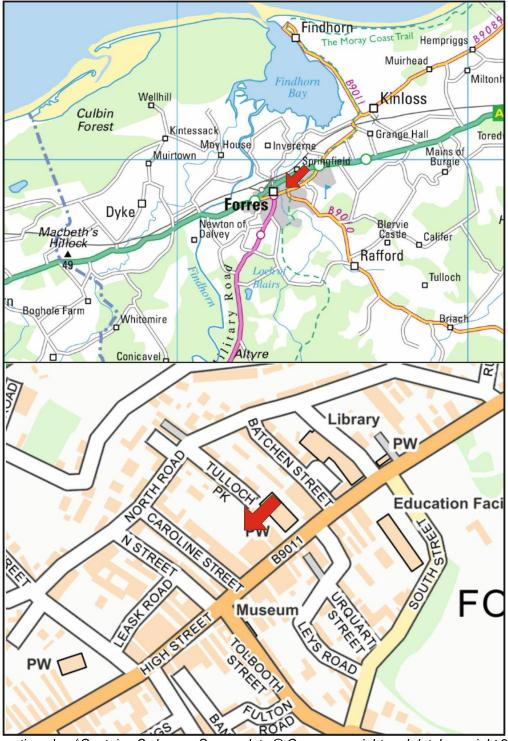
Illus 1 Location plan ( <i>Contains Ordnance Survey data</i> © <i>Crown copyright and database rig</i>	ht
2019)	. 3
Illus 2 Site plan showing proposed development (copyright SSE)	. 6
Illus 3 Roy's map of 1747-55 showing approximate area of site outlined in red (copyright	
National Library of Scotland)	25
Illus 4 Wood's map of 1823 showing approximate area of site outlined in red (copyright	
National Library of Scotland)	25
Illus 5 First Edition OS map showing site outlined in red (copyright National Library of	
Scotland) Elginshire Elginshire & Nairnshire (Det. No.1) X.8 (Combined) Survey date:	
1868 Publication date: 1895	26
Illus 6 Second Edition OS map showing site outlined in red (copyright National Library of	
Scotland) Elginshire X.8 (Dyke and Moy; Forres) Publication date: 1905 Revised: 1904	26

#### SUMMARY

The watching brief was carried out on 15 April by Stuart Farrell for Cameron Archaeology Ltd during the excavation of a trench for the cable for charging point for recharging cars. The charging base and steel box had already been installed by Moray Council prior to this watching brief. The trenches were filled with garden soil and 19<sup>th</sup>-century finds and the trench is now complete and backfilled.

#### 1 BACKGROUND

- 1.1 The site (Illus 1) is located on the N side of Forres in the car park between Tulloch Park, Caroline St and High St. It is centred on NGR NJ 03760 59031, at 15-20m OD in the parish of Forres.
- 1.2 The work was commissioned by SSE. The excavation of this trench requires a watching brief (Aberdeenshire Council Archaeology Service Caroline Palmer).
- 1.3 All the archaeological work was carried out in the context of Scottish Planning Policy (SPP) Planning Advice Note (PAN 2/2011) and Historic Environment Scotland's Policy Statement (HESPS) which state that archaeological remains should be regarded as part of the environment to be protected and managed.



Illus 1 Location plan (Contains Ordnance Survey data © Crown copyright and database right 2019)

#### 2 ARCHAEOLOGICAL BACKGROUND

The Historic Environment Record (HER) and Canmore (HES) were consulted online within 1km of the proposed development.

2.1 There is one Scheduled Monument within 1km of the proposed cable route. Sueno's Stone (SMR NJ05NW0001) is a Class III Pictish symbol stone. It was found lying flat, and raised to present position after recovery. One of the most magnificent carved stones in Britain, and the tallest and most complex piece of early medieval sculpture in Scotland. It stands over 6.5m high, and weighs c.7.6 tons, of sandstone probably brought from the coast near Covesea. On the west side is a relief carving of a ringheaded cross, the shaft filled with interlace spiral knotwork. Below, two long bearded figures confront each other with smaller attendants behind. The sides are highly decorated, bearing linear art, vine scrolls and beasts. The obverse depicts a great battle scene in four panels which can be interpreted as a heroic narrative reading from top to bottom. The top panel depicts a number of horsemen, possibly a leader and his guard arriving for battle. The central panel is divided into three sections, the top section depicting a scene of battle with the combatants fighting on foot; the middle shows a besieged stronghold, to the left of which a number of headless corpses are depicted which can be interpreted as an account of the fate of the defeated defenders of the besieged stronghold; the bottom section depicts a group of horsemen fleeing from a group of infantry. The lower two panels of the E face appears to show the final defeat of the defending army, one depicting piles of headless corpses and severed heads, and the other panel shows the dispersal of the defeated army. Badly weathered, the stone is now housed under a specially constructed glass canopy. Excavations in 1926 established that the stone was not counterbalanced by a deeply buried footing but set into a larger base stone. Resistivity and magnetometer survey immediately around the monument in 1978 did not identify any archaeological features, nor did evaluation in the adjacent field to the W in 1989 (NJ05NW0339). A programme of archaeological investigation (excavation and watching briefs) was carried out in 1990-1991 before and during construction of the protective glass canopy that now encloses the stone. The work re-exposed the lowermost panel of carving on the E face and the massive socketed block that forms the socle for the monument. Two adjacent oval settings, dated to the first millennium BC, may relate to emplacement of the stone at its present location, and raises doubts about the long standing tradition that the present location of the stone dates from the 18th century. These excavations did not identify any particular features which were the cause of anomalies recorded by geophysical survey that was carried out in 1990 over an area around the stone considered for landscaping. In 1995 AOC conducted the total excavation of area affected by proposed bus turning hammerhead. The subsoil surface was hand cleaned. Four features were identified within the subsoil surface, two of which were modern in origin and one, a gully, was only tentatively identified as anthropogenic in origin. The fourth feature was a truncated pit that contained a quantity of burnt wood charcoal. Alba Archaeology carried out a watching brief adjacent to Sueno's Stone in Forres in February 2005. A single trench was excavated by machine in preparation for a cycle path. Nine archaeological features were found at a depth of approximately 0.8m below the ground surface. No significant finds were uncovered but a single radiocarbon date of approximately 100 BC suggests an Iron Age providence for the features perhaps associated with settlement in the area. No features that could be securely related to the stone itself were uncovered. A watching brief was maintained by Kirkdale Archaeology in July 2015 during the excavation of two trenches to house the concrete foundations for a bench to be installed to the southwest of the stone, but this disturbed only modern landscaping (AOC 1996, 76; Armit, 1998, 144-5; Breeze 2002, 20-21; Brogden 2012, 1; Buchanan, 2005, 94; Farrell 2003, 96; McCullagh 1991, 38; McCullagh 1990, 21; McCullagh 1995; Sellar 1993; Shepherd and Ralston 1979, 122-123; Shepherd 1986, 122-123).

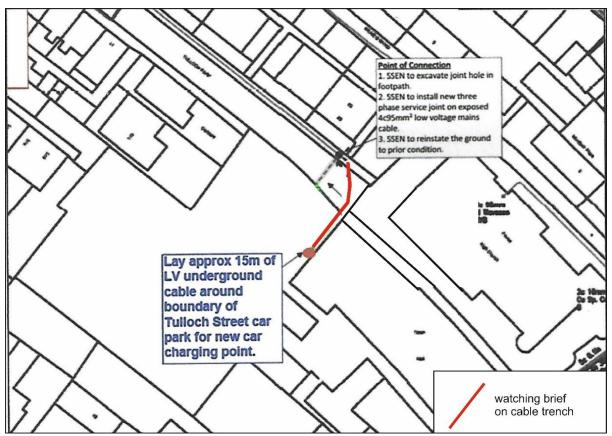
- 2.2 A fragment of a Class I Pictish symbol stone (SMR NJ05NW0073) was found in 1992 built into a garden wall at Rosebank, St. Leonard's Road, Forres (NJ05NW0343). The stone shows part of a crescent and V-rod. It is now in the Falconer Museum in Forres.
- 2.3 Burgh of Forres (SMR NJ05NW0348) was granted by Robert I to Thomas Randolph, Earl of Moray in 1312 and forfeited to the Crown in 1455. Forres still displays much of the medieval layout, with long narrow plots running at right angles to the High Street, also referrred to as the 'kin's calsay' (causeway). In the original burgh layout the burgage plots are roughly eighteen and a half feet wide. There is some evidence for an east port (gateway) at the point of entry to the High Street (about the location of the present Masonic Hall) and which was still standing in 1769. A north port may have stood at the foot of Kirk Vennel (Gordon Street), a west port would have been located at the start of the High Street to control the crossing of the Mosset Burn, and a further port could have been located at the foot of Tolbooth Wynd, but the locations of these are only conjectural. In 1390 Forres was destroyed by fire in an attack by the 'Wolf of Badenoch' (Alexander Stewart, Earl of Buchan). In 1496 King James IV granted a confirming charter setting out the rights, privileges and duties of the burghers.
- 2.4 A watching brief was carried out in this and two other areas alongside the Burn of Mosset in 2005 by S. Farrell during investigative works for the Moray Flood Alleviation Scheme (MFAS) (SMR NJ05NW0135). In the area around Mosset Tavern, a 19th century lade and 19th century pottery fragments were recorded as well as a possible 18th century cobbled surface. In the Strathcona Road area, another 19th century lade and more 19th century pottery were recorded in addition to a concrete floor dating to the 1920s/30s belonging to a farm which once stood at the site, and large pieces of worked sandstone, again probably from the farm. No further features of archaeological significance were noted. Another archaeological evaluation was carried out by Headland Archaeology in 2006 on the area between Mosset Burn and Old Mint Road. Six trenches were excavated, revealing cobbles and building debris representing the remains of buildings noted on 19th and 20th century maps (Farrell 2006, 94).
- 2.5 A medallion of compound substance, chocolate-coloured, bearing figures in Roman dress and latin inscriptions (SMR NJ05NW0024) was found in Forres.
- 2.6 Forres is the site of a royal castle (SMR NJ05NW0017) which stood at west end of High street in Forres, and is now surmounted by a 19th Century memorial obelisk stands on the site. The castle was repeatedly destroyed and rebuilt throughout its history, with the earliest alleged destruction in AD850 by Norsemen. King David II was in residence in 1367. By the 14th Century, the castle had been greatly strengthened by the addition of thick walls and keep with flanking towers. It was held by the Dunbars of Westfield until the 17th Century, when it was thought to have fallen into decay. In 1712 Provost Dawson commenced a house on top of site but did not complete its construction.
- 2.7 Bronze coin of Honorius c23 AD, found in 1947 (SMR NJ05NW0018) was found in Forres. Also a Roman coin was dug up in garden in 1984 (SMR NJ05NW0051). The finder showed it to the curator of Forres museum but refused permission for it to be examined or photographed. It is unknown what type of coin it is.
- 2.8 A roughly diamond-shaped flint knife was found near Caroline Street in Forres (SMR NJ05NW0022). Find circumstances are unknown.
- 2.9 On the First Edition OS map the are is within the grounds of Tulloch House adjacent to outbuildings and by the Second Edition OS map it is in the ground of [Mechanics] 'Institute'. The site is within the Forres Conservation Area

#### 3 THE WATCHING BRIEF

The watching brief was carried out on 15 April by Stuart Farrell for Cameron Archaeology Ltd during the excavation of a trench for the cable for charging point for recharging cars (Illus 2). The charging base and steel box had already been installed by Moray Council prior to this watching brief. The site is an existing tarred car park. The route of trench in area of carpark was monitored. The footpath was partially monitored as it was heavily disturbed by existing gas, electric and street lighting cables.

The trench was 0.65m deep, 0.3m wide and 26m in length. Starting from E end tarmac to a depth of 8cm over a grave sub-base to a depth of 18cm over a dirty mixed soil with a natural of orange sand at 0.4m. It was filled with dirty mixed soil contains fragments of brick. At the end of the path (the lane between St Leonard's Church and Town Hall) dark topsoil at depth of 0.5m – water pipe (concrete asbestos coated) revealed to centre of lane running NNW-SSE. Dark black brown 'garden' soil containing fragments of 19th C bottle glass, coal, blue & white china, firebrick, slate with inclusions of rounded gravel sand at 0.65m.

The trench to the rear of Town Hall was excavated SW-NE 0.7m off the edge of building. The fills consisted of tarmac over mixed gravels varying in depth from 0.4m to 0.2m which were dark brown-black soil to depth of 0.65m with fragments of clay pantile, tin-glazed pottery and firebrick, blue & white china, animal bone, 19<sup>th</sup>-century red earthenwares.



Illus 2 Site plan showing proposed development (copyright SSE)

#### 4 CONCLUSIONS AND RECOMMENDATIONS

No features or deposits of interest revealed, only 19<sup>th</sup>-century material was found and the trench is now complete.

#### 5 REFERENCES

**AOC (Scotland) Ltd.** (1996) 'Sueno's Stone (Rafford parish), Pictish symbol stone', Discovery Excav Scot, 1996.

Armit, I. (1998) Scotland's hidden history. Stroud, Gloucestershire.

**Breeze, D J.** (2002) People and places: the men, women and places that made Scottish history. Edinburgh.

**Brogden, W A.** (2012) A City's Architecture: Aberdeen as 'Designed City', Studies in Architecture. Surrey, England.

**Buchanan, S.** (2005) 'Sueno's Stone, Forres, Moray (Rafford parish), watching brief', Discovery Excav Scot, vol. 6, 2005.

**Farrell, S.** (2003) 'Sueno's Stone (Rafford parish), test pits', Discovery Excav Scot, vol. 4, 2003.

Farrell, S (2006), Flood Alleviation Scheme. Discovery Excav Scot, 2005.

**McCullagh, R.** (1991) 'Sueno's Stone (Rafford parish): Pictish symbol stone', Discovery Excav Scot, 1991.

**McCullagh, R P J.** (1990) 'Sueno's Stone (Forres parish), Pictish symbol stone', Discovery Excav Scot, 1990.

McCullagh, R P J. (1995) 'Excavations at Sueno's Stone, Forres, Moray', Proc Soc Antiq Scot, vol. 125, 1995.

**Sellar, D.** (1993) 'Sueno's Stone and its interpreters', in Sellar, W D H, Moray: province and people. Edinburgh.

**Shepherd and Ralston, I A G and I B M.** (1979) *Early Grampian: a guide to the archaeology.* Aberdeen.

**Shepherd**, I A G. (1986) Exploring Scotland's heritage: Grampian, Exploring Scotland's heritage series. Edinburgh.

#### 6 ACKNOWLEDGEMENTS

Thanks to Kelsea Berry, SSE for initiating this project and to Caroline Palmer, Aberdeenshire Council Archaeology Service for her advice during this work.

Cameron Archaeology
45 View Terrace
Aberdeen
AB25 2RS
01224 643020
07581 181057
cameronarch@btinternet.com
www.cameronarchaeology.com
Company registration no 372223 (Scotland)
VAT registration no 990 4373 00

# **APPENDIX 1**

# Archaeological and historical sites within 0.5km of the proposed site (HES and Aberdeenshire HER online)

# **SMR**

Dataset	Dataset UID	Name	Details
HERMORAY	NJ05NW0304	12 St Leonard's Road, Forres	House
HERMORAY	NJ05NW0331	Braeriach, Victoria Road, Forres	House
HERMORAY	NJ05NW0305	The Elms, St Leonard's Road, Forres	House
HERMORAY	NJ05NW0340	Forres House Lodge, Victoria Road, Forres	Lodge
HERMORAY	NJ05NW0187	12 Bank Lane, Invermay	House
HERMORAY	NJ05NW0303	23 St Leonard's Road, Forres	House
HERMORAY	NJ05NW0302	21 St Leonard's Road, Forres	House
HERMORAY	NJ05NW0301	19 St Leonard's Road, Forres	House
HERMORAY	NJ05NW0073	Rosebank, St Leonard's Road, Forres	Pictish stone
HERMORAY	NJ05NW0163	Whitley Bomber Memorial	Memorial
HERMORAY	NJ05NW0343	Rosebank, 13 St Leonard's Road, Forres	Villa
HERMORAY	NJ05NW0313	Glenerney Cottage, Tolbooth Street, Forres	House
HERMORAY	NJ05NW0342	11 St Leonard's Road, Forres	House
HERMORAY	NJ05NW0316	32 Tolbooth Street, Forres	House
HERMORAY	NJ05NW0299	1 And 2 Nicol Place, Forres	House
HERMORAY	NJ05NW0352	South Street, Elgin	House
HERMORAY	NJ05NW0315	28 Tolbooth Street, Forres	House
HERMORAY	NJ05NW0312	15 Tolbooth Street, Forres	House
HERMORAY	NJ05NW0310	3, 5, 7, 9, 11 Tolbooth Street, Forres	House
HERMORAY	NJ05NW0330	26 Urquhart Street, Forres	House
HERMORAY	NJ05NW0329	24b Urquhart Street, Forres	House
HERMORAY	NJ05NW0322	25 Urquhart Street, Forres	House
HERMORAY	NJ05NW0327	22a Urquhart Street, Forres	House
HERMORAY	NJ05NW0328	24 Urquhart Street, Forres	House
HERMORAY	NJ05NW0326	22 Urquhart Street, Forres	House
HERMORAY	NJ05NW0325	20b Urquhart Street, Forres	House
HERMORAY	NJ05NW0321	23 Urquhart Street, Forres	House
HERMORAY	NJ05NW0258	76b High Street, Forres	House
HERMORAY	NJ05NW0324	20a Urquhart Street, Forres	House
HERMORAY	NJ05NW0323	18 Urquhart Street, Forres	House
HERMORAY	NJ05NW0320	21 Urquhart Street, Forres	House
HERMORAY	NJ05NW0052	St Johns Episcopal Church, Victoria Road, Forres	Church

			House
HERMORAY	NJ05NW0333	Roseville, Victoria Road, Forres	
HERMORAY	NJ05NW0257	76a High Street, Forres	House
HERMORAY	NJ05NW0254	70e High Street, Forres	House
HERMORAY	NJ05NW0253	70c High Street, Forres	House
HERMORAY	NJ05NW0256	74 And 74a High Street, Forres	House
HERMORAY	NJ05NW0319	17 Urquhart Street, Forres	House
HERMORAY	NJ05NW0252	70b High Street, Forres	House
HERMORAY	NJ05NW0248	60-62 High Street, Forres	House
HERMORAY	NJ05NW0249	64-66 High Street, Forres	House
HERMORAY	NJ05NW0251	70a High Street, Forres	House
HERMORAY	NJ05NW0318	3, 3a Urquhart Street, Forres	House
			House
HERMORAY	NJ05NW0247	46, 48 And 50, 50a High Street, Forres	
HERMORAY	NJ05NW0238	Anderson's Primary School, High Street, Forres	School
HERMORAY	NJ05NW0213	57 High Street, Forres	House
			House
HERMORAY	NJ05NW0212	51,53 And 55 High Street, Forres	
HERMORAY	NJ05NW0246	44 High Street, Forres	House
HERMORAY	NJ05NW0337	Mechanics Institute, High Street, Forres	Town Hall
LIEDNAGRAY	NUCENIMORA	Citizen all Charles Will Charles France	Cll.
HERMORAY	NJ05NW0210	St Leonard's Church, High Street, Forres	Church House
HERMORAY	NJ05NW0245 NJ05NW0209	30 High Street, Forres	House
HERMORAY HERMORAY	NJ05NW0209	45 And 45a High Street, Forres  22-24 High Street, Forres	House
HERMORAY	NJ05NW0244 NJ05NW0101	Batchen Street, High Street	House
HERIVIORAT	MIOZIMAAOTOT	Batchen Street, High Street	House
HERMORAY	NJ05NW0286	2 And 3 Murdoch Place, Milne's Wynd, Forres	Tiouse
HERMORAY	NJ05NW0188	5 Batchen Street, Forres	House
HERMORAY	NJ05NW0189	7 Batchen Street, Forres	House
HERMORAY	NJ05NW0165	Forres House	House
HERMORAY	NJ05NW0191	17 Batchen Street, Forres	House
	1.00011110202		
HERMORAY	NJ05NW0349	St Margaret's Church, High Street, Forres	Church
HERMORAY	NJ05NW0208	13 High Street, Forres	House
HERMORAY	NJ05NW0170	Lodge St John, Forres	House
HERMORAY	NJ05NW0168	11 High Street, Forres	House
			House
HERMORAY	NJ05NW0298	Firth View, 1 Russell Place, Forres	
HERMORAY	NJ05NW0240	139 High Street, Forres	House
			House
HERMORAY	NJ05NW0273	122, 124, 126 High Street, Forres	
			House
HERMORAY	NJ05NW0201	5 And 5a Cumming Street, Forres	
HERMORAY	NJ05NW0231	129 High Street, Forres	House

			House
HERMORAY	NJ05NW0274	128, 130, 132, 132a High Street, Forres	
		2, 22, 2 , 2 2 3 2 2 2 3	House
HERMORAY	NJ05NW0019	St Laurence Church, High Street, Forres	
HERMORAY	NJ05NW0235	135a High Street, Forres	House
HERMORAY	NJ05NW0236	135b High Street, Forres	House
HERMORAY	NJ05NW0202	6 Cumming Street, Forres	House
HERMORAY	NJ05NW0183	5 Bank Lane, Forres	House
HERMORAY	NJ05NW0237	135c High Street, Forres	House
HERMORAY	NJ05NW0272	118, 118a High Street, Forres	House
			House
HERMORAY	NJ05NW0200	3 And 3a Cumming Street, Forres	
HERMORAY	NJ05NW0182	3 And 4 Bank Lane, Forres	House
HERMORAY	NJ05NW0239	135d,135e High Street, Forres	House
HERMORAY	NJ05NW0232	129b High Street, Forres	House
HERMORAY	NJ05NW0264	96-98 High Street, Forres	House
HERMORAY	NJ05NW0271	114, 116 High Street And 1a Cumming Street, Forres	House
HERMORAY	NJ05NW0233	129c High Street, Forres	House
			House
HERMORAY	NJ05NW0270	108, 110, 112 High Street, Forres	
HERMORAY	NJ05NW0181	2 Bank Lane, Forres	House
HERMORAY	NJ05NW0234	129d High Street, Forres	House
HERMORAY	NJ05NW0268	102 High Street, Forres	House
HERMORAY	NJ05NW0263	94a,b,c High Street, Forres	House
HERMORAY	NJ05NW0267	100b High Street, Forres	House
HERMORAY	NJ05NW0179	1 Bank Lane, Forres	House
HERMORAY	NJ05NW0260	84b, C, D, E High Street, Forres	House
HERMORAY	NJ05NW0269	106 High Street, Forres	House
HERMORAY	NJ05NW0230	117-121 High Street, Forres	House
HERMORAY	NJ05NW0266	100a High Street, Forres	House
HERMORAY	NJ05NW0262	88a,b High Street, Forres	House
HERMORAY	NJ05NW0348	Forres	Burgh
HERMORAY	NJ05NW0135	Burn Of Mosset	Watching brief
HERMORAY	NJ05NW0265	100 High Street, Forres	House
HERMORAY	NJ05NW0047	Woollen Mill, Forres	Mill
HERMORAY	NJ05NW0024	Forres	Medallion
HERMORAY	NJ05NW0226	113 High Street, Forres	House
HERMORAY	NJ05NW0261	82a,b High Street, Forres	House
HERMORAY	NJ05NW0203	1 Gordon Street, Forres	House
			House
HERMORAY	NJ05NW0084	Smokers Building, 88-94 High Street, Forres	
			House
HERMORAY	NJ05NW0225	107, 109 And 111 High Street, Forres	
HERMORAY	NJ05NW0227	115a High Street, Forres	House
HERMORAY	NJ05NW0020	Forres Market Cross, High Street, Forres	Market cross

HERMORAY	NJ05NW0314	Red Lion Hotel, Tolbooth Street, Forres	Hotel
			House
HERMORAY	NJ05NW0259	82, 84 And 86 High Street, Forres	
HERMORAY	NJ05NW0228	115b High Street, Forres	House
HERMORAY	NJ05NW0154	Leask Road, Forres	House
HERMORAY	NJ05NW0198	2 Burdgreen, Forres	House
			House
HERMORAY	NJ05NW0224	101, 103 And 105 High Street, Forres	
HERMORAY	NJ05NW0229	115c High Street , Forres	House
HERMORAY	NJ05NW0167	Falconer Museum, Tolbooth Street, Forres	Museum
HERMORAY	NJ05NW0221	95 And 99 High Street, Forres	House
HERMORAY	NJ05NW0308	Tolbooth Street, Forres	House
HERMORAY	NJ05NW0054	Townhouse, Forres	House
			House
HERMORAY	NJ05NW0100	Royanville, Gordon Street, Forres	
HERMORAY	NJ05NW0021	Forres Tolbooth	Tolbooth
HERMORAY	NJ05NW0220	93 High Street, Forres	House
HERMORAY	NJ05NW0222	97j High Street, Forres	House
HERMORAY	NJ05NW0219	89 High Street, Forres	House
HERMORAY	NJ05NW0307	76c High Street, Forres	House
HERMORAY	NJ05NW0218	85 And 87 High Street And Flats 1 And 2 North Street Place, Forre	House
HERMORAY	NJ05NW0223	97h High Street, Forres	House
HERMORAY	NJ05NW0300	Orchard House, Orchard Road, Forres	House
HERMORAY	NJ05NW0354	Strathcona Road, Forres	House
HERMORAY	NJ05NW0017	Forres Castle	Castle
HERMORAY	NJ05NW0351	Dr James Thomson Monument, High Street, Forres	Monument
HERMORAY	NJ05NW0151	Castlehill Church, High Street, Forres	Church
HERMORAY	NJ05NW0197	Castle Bridge, Bridge Street, Forres	Bridge
HERMORAY	NJ05NW0149	Bank Lane, Forres	House
HERMORAY	NJ05NW0281	154d High Street, Forres	House
HERMORAY	NJ05NW0186	Granville, Bank Lane, Forres	House
HERMORAY	NJ05NW0018	Forres	Coin
HERMORAY	NJ05NW0283	160b,c High Street, Forres	House
HERMORAY	NJ05NW0280	154c High Street, Forres	House
HERMORAY	NJ05NW0282	160a, 162 High Street, Forres	House
HERMORAY	NJ05NW0284	168 High Street, Forres	House
HERMORAY	NJ05NW0279	154b High Street, Forres	House
HERMORAY	NJ05NW0278	154a High Street, Forres	House

HERMORAY   NJOSNW0277   154 High Street, Forres   House				
HERMORAY	HERMORAY	NJ05NW0241	145 High Street, Forres	House
HERMORAY	HERMORAY	NJ05NW0277	154 High Street, Forres	House
HERMORAY NJOSNW0275 134, 138, 140 High Street, Forres House HERMORAY NJOSNW0242 145b High Street, Forres House HERMORAY NJOSNW0217 81 And 83 High Street, Forres House HERMORAY NJOSNW0217 81 And 83 High Street, Forres House HERMORAY NJOSNW0217 81 And 83 High Street, Forres House HERMORAY NJOSNW0255 74, 76 And 78 High Street, Forres HERMORAY NJOSNW0250 68, 70 And 72 High Street, Forres HERMORAY NJOSNW0216 73, 75, 77 And 79 High Street, Forres HERMORAY NJOSNW0216 69 And 71 High Street, Forres House HERMORAY NJOSNW0214 63, 65, 67 High Street, Forres House HERMORAY NJOSNW0204 1 Hepworth Lane, Forres House HERMORAY NJOSNW0205 2 Hepworth Lane, Forres House HERMORAY NJOSNW0206 3 Hepworth Lane, Forres House HERMORAY NJOSNW0206 3 Hepworth Lane, Forres House HERMORAY NJOSNW0206 4 Hepworth Lane, Forres House HERMORAY NJOSNW0207 5 Caroline Street, Forres House HERMORAY NJOSNW0207 6 Caroline Street, Forres House HERMORAY NJOSNW0207 Spinningdale, North Road, Forres HOUSE HERMORAY NJOSNW0291 Spinningdale, North Road, Forres HERMORAY NJOSNW0292 Fores Filint knife HERMORAY NJOSNW0293 HA NOTH Road, Forres HERMORAY NJOSNW0294 HA NOTH Road, Forres HERMORAY NJOSNW0295 Forres Filint knife HERMORAY NJOSNW0293 HA NOTH Road, Forres HERMORAY NJOSNW0399 Forres Bobbin Mill HERMORAY NJOSNW0399 Forres Bobbin Mill HERMORAY NJOSNW0399 Forres Pill-box	HERMORAY	NJ05NW0276	144 High Street, Forres	House
HERMORAY   NJOSNW0275   134, 138, 140 High Street, Forres   House	HERMORAY	NJ05NW0184	6 And 7 Bank Lane, Forres	House
HERMORAY NJOSNW0242 145b High Street, Forres House HERMORAY NJOSNW0152 133 High Street, Forres House HERMORAY NJOSNW0217 81 And 83 High Street, Forres House HERMORAY NJOSNW0217 81 And 83 High Street, Forres House HERMORAY NJOSNW0255 74, 76 And 78 High Street, Forres HOUSE HERMORAY NJOSNW0250 68, 70 And 72 High Street, Forres HERMORAY NJOSNW0216 73, 75, 77 And 79 High Street, Forres HERMORAY NJOSNW0215 69 And 71 High Street, Forres House HERMORAY NJOSNW0214 63, 65, 67 High Street, Forres House HERMORAY NJOSNW0204 1 Hepworth Lane, Forres House HERMORAY NJOSNW0205 2 Hepworth Lane, Forres House HERMORAY NJOSNW0206 3 Hepworth Lane, Forres House HERMORAY NJOSNW0206 3 Hepworth Lane, Forres House HERMORAY NJOSNW0205 10 North Street, Forres House HERMORAY NJOSNW0207 4 Hepworth Lane, Forres House HERMORAY NJOSNW0207 Caroline Street, Forres House HERMORAY NJOSNW0207 4 Hepworth Lane, Forres House HERMORAY NJOSNW0207 4 Hepworth Lane, Forres House HERMORAY NJOSNW0207 5 Caroline Street, Forres House HERMORAY NJOSNW0207 6 Greenwood, North Road, Forres House HERMORAY NJOSNW0291 Spinningdale, North Road, Forres HOUSE HERMORAY NJOSNW0291 Forres Filint knife HOUSE HERMORAY NJOSNW0292 Forres Filint knife HERMORAY NJOSNW0293 44 North Road, Forres Filint knife HERMORAY NJOSNW0203 44 North Road, Forres House HERMORAY NJOSNW0203 44 North Road, Forres Filint knife				House
HERMORAY   NJOSNW0152   133 High Street, Forres   House	HERMORAY	NJ05NW0275	134, 138, 140 High Street, Forres	
HERMORAY NJ05NW0217 81 And 83 High Street, Forres House HERMORAY NJ05NW0255 74, 76 And 78 High Street, Forres  HERMORAY NJ05NW0250 68, 70 And 72 High Street, Forres  HERMORAY NJ05NW0216 73, 75, 77 And 79 High Street, Forres HERMORAY NJ05NW0215 69 And 71 High Street, Forres House HERMORAY NJ05NW0214 63, 65, 67 High Street, Forres House HERMORAY NJ05NW0204 1 Hepworth Lane, Forres House HERMORAY NJ05NW0205 2 Hepworth Lane, Forres House HERMORAY NJ05NW0205 2 Hepworth Lane, Forres House HERMORAY NJ05NW0205 1 O North Street, Forres House HERMORAY NJ05NW0206 3 Hepworth Lane, Forres House HERMORAY NJ05NW0206 1 O North Street, Forres House HERMORAY NJ05NW0207 4 Hepworth Lane, Forres House HERMORAY NJ05NW0207 4 Hepworth Lane, Forres House HERMORAY NJ05NW0150 Caroline Street, Forres House HERMORAY NJ05NW0150 Caroline Street, Forres House HERMORAY NJ05NW0145 Castle Inn, 29 Caroline Street, Forres HOUSE HERMORAY NJ05NW0291 Spinningdale, North Road, Forres HERMORAY NJ05NW0292 Greenwood, North Road, Forres HERMORAY NJ05NW0292 Forres House HERMORAY NJ05NW0292 Forres Flint knife HERMORAY NJ05NW0020 Forres Forres House HERMORAY NJ05NW0020 Forres Flint knife HERMORAY NJ05NW0020 Forres Forres House HERMORAY NJ05NW0020 Forres Forres Flint knife HERMORAY NJ05NW0020 Forres Forres House HERMORAY NJ05NW0020 Forres Forres Forres Forres Flint knife HERMORAY NJ05NW0020 Forres Forr	HERMORAY	NJ05NW0242	145b High Street, Forres	House
HERMORAY NJO5NW0255 74, 76 And 78 High Street, Forres House HERMORAY NJO5NW0216 73, 75, 77 And 79 High Street, Forres House HERMORAY NJO5NW0216 73, 75, 77 And 79 High Street, Forres House HERMORAY NJO5NW0215 69 And 71 High Street, Forres House HERMORAY NJO5NW0214 63, 65, 67 High Street, Forres House HERMORAY NJO5NW0204 1 Hepworth Lane, Forres House HERMORAY NJO5NW0205 2 Hepworth Lane, Forres House HERMORAY NJO5NW0205 2 Hepworth Lane, Forres House HERMORAY NJO5NW0205 3 Hepworth Lane, Forres House HERMORAY NJO5NW0206 3 Hepworth Lane, Forres House HERMORAY NJO5NW0207 4 Hepworth Lane, Forres House HERMORAY NJO5NW0207 4 Hepworth Lane, Forres House HERMORAY NJO5NW0207 4 Hepworth Lane, Forres House HERMORAY NJO5NW0150 Caroline Street, Forres House HERMORAY NJO5NW0150 Caroline Street, Forres House HERMORAY NJO5NW0291 Spinningdale, North Road, Forres HERMORAY NJO5NW0292 Greenwood, North Road, Forres HERMORAY NJO5NW0202 Forres Flint knife HERMORAY NJO5NW0202 Forres Flint knife HERMORAY NJO5NW0020 Forres Flint knife HERMORAY NJO5NW0020 Forres Flint knife HERMORAY NJO5NW0020 HONTH Road, Forres House HERMORAY NJO5NW0020 Forres Flint knife HERMORAY NJO5NW0020 Forres Flint knife HERMORAY NJO5NW0020 Forres Flint knife HERMORAY NJO5NW0020 Forres Forres House HERMORAY NJO5NW0020 Forres Forres House	HERMORAY	NJ05NW0152	133 High Street, Forres	House
HERMORAY NJOSNW0255 74, 76 And 78 High Street, Forres House HERMORAY NJOSNW0216 68, 70 And 72 High Street, Forres HERMORAY NJOSNW0216 73, 75, 77 And 79 High Street, Forres House HERMORAY NJOSNW0215 69 And 71 High Street, Forres House HERMORAY NJOSNW0214 63, 65, 67 High Street, Forres House HERMORAY NJOSNW0204 1 Hepworth Lane, Forres House HERMORAY NJOSNW0205 2 Hepworth Lane, Forres House HERMORAY NJOSNW0051 Forres Coin HERMORAY NJOSNW0206 3 Hepworth Lane, Forres House HERMORAY NJOSNW0206 3 Hepworth Lane, Forres House HERMORAY NJOSNW0207 4 Hepworth Lane, Forres House HERMORAY NJOSNW0207 4 Hepworth Lane, Forres House HERMORAY NJOSNW0150 Caroline Street, Forres House HERMORAY NJOSNW0150 Caroline Street, Forres House HERMORAY NJOSNW0150 Castle Inn, 29 Caroline Street, Forres HOUSE HERMORAY NJOSNW0291 Spinningdale, North Road, Forres HERMORAY NJOSNW0292 Greenwood, North Road, Forres HERMORAY NJOSNW0292 Forres And gas works HERMORAY NJOSNW0020 Forres House HERMORAY NJOSNW0020 Forres House HERMORAY NJOSNW0020 Forres House HERMORAY NJOSNW0021 HOUSE HID KNIFE HOUSE HERMORAY NJOSNW0023 HOUSE HID KNIFE HOUSE HERMORAY NJOSNW0029 Forres House HERMORAY NJOSNW0029 HOUSE HID KNIFE HOUSE HERMORAY NJOSNW0029 HOUSE HID KNIFE HOUSE HERMORAY NJOSNW0029 HOUSE HOUSE HERMORAY NJOSNW0029 HOUSE HOUSE HERMORAY NJOSNW0029 HOUSE HOUSE HERMORAY NJOSNW0039 Forres Bobbin Mill Mill HERMORAY NJOSNW0039 Forres	HERMORAY	NJ05NW0217	81 And 83 High Street, Forres	House
HERMORAY NJ05NW0250 68, 70 And 72 High Street, Forres House HERMORAY NJ05NW0216 73, 75, 77 And 79 High Street, Forres House HERMORAY NJ05NW0215 69 And 71 High Street, Forres House HERMORAY NJ05NW0214 63, 65, 67 High Street, Forres House HERMORAY NJ05NW0204 1 Hepworth Lane, Forres House HERMORAY NJ05NW0205 2 Hepworth Lane, Forres House HERMORAY NJ05NW0205 1 Forres Coin HERMORAY NJ05NW0206 3 Hepworth Lane, Forres House HERMORAY NJ05NW0206 3 Hepworth Lane, Forres House HERMORAY NJ05NW0209 10 North Street, Forres House HERMORAY NJ05NW0207 4 Hepworth Lane, Forres House HERMORAY NJ05NW0150 Caroline Street, Forres House HERMORAY NJ05NW0150 Caroline Street, Forres House HERMORAY NJ05NW0145 Castle Inn, 29 Caroline Street, Forres Inn House HERMORAY NJ05NW0291 Spinningdale, North Road, Forres HERMORAY NJ05NW0125 Bonnyrigg, Forres and gas works HERMORAY NJ05NW0125 Forres Flint knife HERMORAY NJ05NW00204 46 North Road, Forres House HERMORAY NJ05NW0293 44 North Road, Forres House HERMORAY NJ05NW0293 Forres Flint knife HERMORAY NJ05NW0293 Forres Bobbin Mill Mill HERMORAY NJ05NW0035 Forres Bobbin Mill Mill				House
HERMORAY NJO5NW0216 73, 75, 77 And 79 High Street, Forres House HERMORAY NJO5NW0215 69 And 71 High Street, Forres House HERMORAY NJO5NW0214 63, 65, 67 High Street, Forres House HERMORAY NJO5NW0204 1 Hepworth Lane, Forres House HERMORAY NJO5NW0205 2 Hepworth Lane, Forres House HERMORAY NJO5NW0205 1 Forres Coin HERMORAY NJO5NW0206 3 Hepworth Lane, Forres House HERMORAY NJO5NW0206 3 Hepworth Lane, Forres House HERMORAY NJO5NW0207 4 Hepworth Lane, Forres House HERMORAY NJO5NW0209 10 North Street, Forres House HERMORAY NJO5NW0207 4 Hepworth Lane, Forres House HERMORAY NJO5NW0150 Caroline Street, Forres House HERMORAY NJO5NW0150 Caroline Street, Forres House HERMORAY NJO5NW0291 Spinningdale, North Road, Forres HERMORAY NJO5NW0292 Greenwood, North Road, Forres HERMORAY NJO5NW0292 Forres Slaughterhouse and gas works HERMORAY NJO5NW0294 46 North Road, Forres Flint knife HERMORAY NJO5NW0293 44 North Road, Forres House HERMORAY NJO5NW0294 46 North Road, Forres House HERMORAY NJO5NW0293 44 North Road, Forres House HERMORAY NJO5NW0293 Forres Flint knife HERMORAY NJO5NW0293 Forres House HERMORAY NJO5NW0293 Forres House HERMORAY NJO5NW0359 Forres Bobbin Mill Mill HERMORAY NJO5NW0359 Forres Porres Pill-box	HERMORAY	NJ05NW0255	74, 76 And 78 High Street, Forres	
HERMORAY NJOSNW0216 73, 75, 77 And 79 High Street, Forres House HERMORAY NJOSNW0215 69 And 71 High Street, Forres House HERMORAY NJOSNW0214 63, 65, 67 High Street, Forres House HERMORAY NJOSNW0204 1 Hepworth Lane, Forres House HERMORAY NJOSNW0205 2 Hepworth Lane, Forres House HERMORAY NJOSNW0205 1 Forres Coin HERMORAY NJOSNW0206 3 Hepworth Lane, Forres House HERMORAY NJOSNW0206 3 Hepworth Lane, Forres House HERMORAY NJOSNW0205 10 North Street, Forres House HERMORAY NJOSNW0207 4 Hepworth Lane, Forres House HERMORAY NJOSNW0207 Caroline Street, Forres House HERMORAY NJOSNW0150 Caroline Street, Forres House HERMORAY NJOSNW02015 Castle Inn, 29 Caroline Street, Forres House HERMORAY NJOSNW0201 Spinningdale, North Road, Forres HERMORAY NJOSNW0201 Greenwood, North Road, Forres HERMORAY NJOSNW0202 Forres Slaughterhouse and gas works HERMORAY NJOSNW0204 46 North Road, Forres House HERMORAY NJOSNW0203 44 North Road, Forres House HERMORAY NJOSNW0203 44 North Road, Forres House HERMORAY NJOSNW0203 44 North Road, Forres House HERMORAY NJOSNW0203 Forres Bobbin Mill Mill HERMORAY NJOSNW0035 Forres Bobbin Mill Mill				House
HERMORAY NJOSNW0216 73, 75, 77 And 79 High Street, Forres House HERMORAY NJOSNW0215 69 And 71 High Street, Forres House HERMORAY NJOSNW0214 63, 65, 67 High Street, Forres House HERMORAY NJOSNW0204 1 Hepworth Lane, Forres House HERMORAY NJOSNW0205 2 Hepworth Lane, Forres House HERMORAY NJOSNW0205 2 Hepworth Lane, Forres House HERMORAY NJOSNW0206 3 Hepworth Lane, Forres House HERMORAY NJOSNW0206 3 Hepworth Lane, Forres House HERMORAY NJOSNW0207 4 Hepworth Lane, Forres House HERMORAY NJOSNW0207 4 Hepworth Lane, Forres House HERMORAY NJOSNW0150 Caroline Street, Forres House HERMORAY NJOSNW0145 Castle Inn, 29 Caroline Street, Forres House HERMORAY NJOSNW0291 Spinningdale, North Road, Forres HERMORAY NJOSNW0292 Greenwood, North Road, Forres HERMORAY NJOSNW0292 Forres Flint knife HERMORAY NJOSNW022 Forres Flint knife HERMORAY NJOSNW0294 46 North Road, Forres House HERMORAY NJOSNW0293 44 North Road, Forres House HERMORAY NJOSNW0293 44 North Road, Forres House HERMORAY NJOSNW0293 Forres Bobbin Mill Mill HERMORAY NJOSNW0359 Forres Bobbin Mill Mill	HERMORAY	NJ05NW0250	68, 70 And 72 High Street, Forres	
HERMORAY NJ05NW0215 69 And 71 High Street, Forres House HERMORAY NJ05NW0214 63, 65, 67 High Street, Forres House HERMORAY NJ05NW0204 1 Hepworth Lane, Forres House HERMORAY NJ05NW0205 2 Hepworth Lane, Forres House HERMORAY NJ05NW0205 7 Forres Coin HERMORAY NJ05NW0206 3 Hepworth Lane, Forres House HERMORAY NJ05NW0206 3 Hepworth Lane, Forres House HERMORAY NJ05NW0205 10 North Street, Forres House HERMORAY NJ05NW0207 4 Hepworth Lane, Forres House HERMORAY NJ05NW0150 Caroline Street, Forres House HERMORAY NJ05NW0150 Caroline Street, Forres House HERMORAY NJ05NW0145 Castle Inn, 29 Caroline Street, Forres Inn House HERMORAY NJ05NW0291 Spinningdale, North Road, Forres HERMORAY NJ05NW0292 Greenwood, North Road, Forres HERMORAY NJ05NW0125 Bonnyrigg, Forres and gas works HERMORAY NJ05NW0022 Forres HERMORAY NJ05NW0024 46 North Road, Forres House HERMORAY NJ05NW0293 44 North Road, Forres HERMORAY NJ05NW0293 44 North Road, Forres HERMORAY NJ05NW0359 Forres Bobbin Mill HERMORAY NJ05NW0035 Porres				House
HERMORAY NJOSNW0214 63, 65, 67 High Street, Forres House HERMORAY NJOSNW0204 1 Hepworth Lane, Forres House HERMORAY NJOSNW0205 2 Hepworth Lane, Forres House HERMORAY NJOSNW0051 Forres Coin HERMORAY NJOSNW0206 3 Hepworth Lane, Forres House HERMORAY NJOSNW0206 3 Hepworth Lane, Forres House HERMORAY NJOSNW0205 10 North Street, Forres House HERMORAY NJOSNW0207 4 Hepworth Lane, Forres House HERMORAY NJOSNW0150 Caroline Street, Forres House HERMORAY NJOSNW0145 Castle Inn, 29 Caroline Street, Forres Inn HOUSE HERMORAY NJOSNW0291 Spinningdale, North Road, Forres HERMORAY NJOSNW0292 Greenwood, North Road, Forres HERMORAY NJOSNW0125 Bonnyrigg, Forres and gas works HERMORAY NJOSNW0022 Forres HERMORAY NJOSNW0024 46 North Road, Forres HERMORAY NJOSNW0293 44 North Road, Forres HERMORAY NJOSNW0293 44 North Road, Forres HERMORAY NJOSNW0359 Forres Bobbin Mill HERMORAY NJOSNW0035 Forres	HERMORAY	NJ05NW0216	73, 75, 77 And 79 High Street, Forres	
HERMORAY NJ05NW0204 1 Hepworth Lane, Forres House HERMORAY NJ05NW0205 2 Hepworth Lane, Forres Coin HERMORAY NJ05NW0206 3 Hepworth Lane, Forres House HERMORAY NJ05NW0206 3 Hepworth Lane, Forres House HERMORAY NJ05NW0295 10 North Street, Forres House HERMORAY NJ05NW0207 4 Hepworth Lane, Forres House HERMORAY NJ05NW0150 Caroline Street, Forres House HERMORAY NJ05NW0150 Caroline Street, Forres House HERMORAY NJ05NW0145 Castle Inn, 29 Caroline Street, Forres Inn HOUSE HERMORAY NJ05NW0291 Spinningdale, North Road, Forres HERMORAY NJ05NW0292 Greenwood, North Road, Forres Slaughterhouse and gas works HERMORAY NJ05NW0125 Bonnyrigg, Forres Slaughterhouse HERMORAY NJ05NW0022 Forres Flint knife HERMORAY NJ05NW0294 46 North Road, Forres House HERMORAY NJ05NW0293 44 North Road, Forres House HERMORAY NJ05NW0359 Forres Bobbin Mill Mill HERMORAY NJ05NW0093 Forres	HERMORAY	NJ05NW0215	69 And 71 High Street, Forres	House
HERMORAY NJ05NW0205 2 Hepworth Lane, Forres Coin HERMORAY NJ05NW0051 Forres Coin HERMORAY NJ05NW0206 3 Hepworth Lane, Forres House HERMORAY NJ05NW0205 10 North Street, Forres House HERMORAY NJ05NW0207 4 Hepworth Lane, Forres House HERMORAY NJ05NW0150 Caroline Street, Forres House HERMORAY NJ05NW0150 Caroline Street, Forres House HERMORAY NJ05NW0145 Castle Inn, 29 Caroline Street, Forres Inn House HERMORAY NJ05NW0291 Spinningdale, North Road, Forres HERMORAY NJ05NW0292 Greenwood, North Road, Forres  HERMORAY NJ05NW0125 Bonnyrigg, Forres and gas works HERMORAY NJ05NW0022 Forres HERMORAY NJ05NW0022 Forres HERMORAY NJ05NW0294 46 North Road, Forres HERMORAY NJ05NW0293 44 North Road, Forres HERMORAY NJ05NW0293 Forres Bobbin Mill Mill HERMORAY NJ05NW00359 Forres Bobbin Mill Mill HERMORAY NJ05NW0093 Forres	HERMORAY	NJ05NW0214	63, 65, 67 High Street, Forres	House
HERMORAY NJ05NW0051 Forres Coin HERMORAY NJ05NW0206 3 Hepworth Lane, Forres House HERMORAY NJ05NW0295 10 North Street, Forres House HERMORAY NJ05NW0207 4 Hepworth Lane, Forres House HERMORAY NJ05NW0150 Caroline Street, Forres House HERMORAY NJ05NW0145 Castle Inn, 29 Caroline Street, Forres Inn HERMORAY NJ05NW0291 Spinningdale, North Road, Forres HERMORAY NJ05NW0292 Greenwood, North Road, Forres HERMORAY NJ05NW0292 Forres and gas works HERMORAY NJ05NW0022 Forres HERMORAY NJ05NW0022 Forres HERMORAY NJ05NW00294 46 North Road, Forres HERMORAY NJ05NW0293 44 North Road, Forres HERMORAY NJ05NW0293 Forres Bobbin Mill HERMORAY NJ05NW0093 Forres Pill-box	HERMORAY	NJ05NW0204	1 Hepworth Lane, Forres	House
HERMORAY NJOSNW0206 3 Hepworth Lane, Forres House HERMORAY NJOSNW0207 4 Hepworth Lane, Forres House HERMORAY NJOSNW0207 4 Hepworth Lane, Forres House HERMORAY NJOSNW0150 Caroline Street, Forres House  HERMORAY NJOSNW0145 Castle Inn, 29 Caroline Street, Forres Inn HERMORAY NJOSNW0291 Spinningdale, North Road, Forres HERMORAY NJOSNW0292 Greenwood, North Road, Forres  HERMORAY NJOSNW0125 Bonnyrigg, Forres and gas works HERMORAY NJOSNW0125 Forres Flint knife HERMORAY NJOSNW0294 46 North Road, Forres HERMORAY NJOSNW0293 44 North Road, Forres HERMORAY NJOSNW0293 Forres House HERMORAY NJOSNW0359 Forres Bobbin Mill Mill HERMORAY NJOSNW0093 Forres	HERMORAY	NJ05NW0205	2 Hepworth Lane, Forres	House
HERMORAY NJ05NW0295 10 North Street, Forres House HERMORAY NJ05NW0207 4 Hepworth Lane, Forres House HERMORAY NJ05NW0150 Caroline Street, Forres House HERMORAY NJ05NW0145 Castle Inn, 29 Caroline Street, Forres Inn HERMORAY NJ05NW0291 Spinningdale, North Road, Forres HERMORAY NJ05NW0292 Greenwood, North Road, Forres HERMORAY NJ05NW0292 Greenwood, North Road, Forres HERMORAY NJ05NW0125 Bonnyrigg, Forres and gas works HERMORAY NJ05NW0022 Forres Flint knife HERMORAY NJ05NW0294 46 North Road, Forres House HERMORAY NJ05NW0293 44 North Road, Forres House HERMORAY NJ05NW0359 Forres Bobbin Mill HERMORAY NJ05NW0093 Forres Pill-box	HERMORAY	NJ05NW0051	Forres	Coin
HERMORAY NJ05NW0150 Caroline Street, Forres House  HERMORAY NJ05NW0145 Castle Inn, 29 Caroline Street, Forres Inn  HERMORAY NJ05NW0291 Spinningdale, North Road, Forres  HERMORAY NJ05NW0292 Greenwood, North Road, Forres  HERMORAY NJ05NW0292 Greenwood, North Road, Forres  HERMORAY NJ05NW0125 Bonnyrigg, Forres and gas works  HERMORAY NJ05NW0022 Forres  HERMORAY NJ05NW00294 46 North Road, Forres  HERMORAY NJ05NW0293 44 North Road, Forres  HERMORAY NJ05NW0293 44 North Road, Forres  HERMORAY NJ05NW0293 Forres Bobbin Mill  HERMORAY NJ05NW0359 Forres Bobbin Mill  HERMORAY NJ05NW0093 Forres	HERMORAY	NJ05NW0206	3 Hepworth Lane, Forres	House
HERMORAY NJ05NW0150 Caroline Street, Forres House  HERMORAY NJ05NW0145 Castle Inn, 29 Caroline Street, Forres Inn  HERMORAY NJ05NW0291 Spinningdale, North Road, Forres  HERMORAY NJ05NW0292 Greenwood, North Road, Forres  HERMORAY NJ05NW0125 Bonnyrigg, Forres and gas works  HERMORAY NJ05NW0022 Forres Flint knife  HERMORAY NJ05NW0294 46 North Road, Forres House  HERMORAY NJ05NW0293 44 North Road, Forres House  HERMORAY NJ05NW0359 Forres Bobbin Mill  HERMORAY NJ05NW0093 Forres Pill-box	HERMORAY	NJ05NW0295	10 North Street, Forres	House
HERMORAY NJ05NW0145 Castle Inn, 29 Caroline Street, Forres Inn House HERMORAY NJ05NW0291 Spinningdale, North Road, Forres HERMORAY NJ05NW0292 Greenwood, North Road, Forres HERMORAY NJ05NW0125 Bonnyrigg, Forres and gas works HERMORAY NJ05NW0022 Forres HERMORAY NJ05NW0022 Forres HERMORAY NJ05NW0294 46 North Road, Forres HERMORAY NJ05NW0293 44 North Road, Forres HERMORAY NJ05NW0359 Forres Bobbin Mill Mill HERMORAY NJ05NW0093 Forres Pill-box	HERMORAY	NJ05NW0207	4 Hepworth Lane, Forres	House
HERMORAY NJ05NW0291 Spinningdale, North Road, Forres  HERMORAY NJ05NW0292 Greenwood, North Road, Forres  HERMORAY NJ05NW0125 Bonnyrigg, Forres  HERMORAY NJ05NW0022 Forres  HERMORAY NJ05NW0022 Forres  HERMORAY NJ05NW0294 46 North Road, Forres  HERMORAY NJ05NW0293 44 North Road, Forres  HERMORAY NJ05NW0293 Forres Bobbin Mill  HERMORAY NJ05NW0093 Forres  Pill-box	HERMORAY	NJ05NW0150	Caroline Street, Forres	House
HERMORAY NJ05NW0291 Spinningdale, North Road, Forres  HERMORAY NJ05NW0292 Greenwood, North Road, Forres  HERMORAY NJ05NW0125 Bonnyrigg, Forres  HERMORAY NJ05NW0022 Forres  HERMORAY NJ05NW0022 Forres  HERMORAY NJ05NW0294 46 North Road, Forres  HERMORAY NJ05NW0293 44 North Road, Forres  HERMORAY NJ05NW0293 Forres Bobbin Mill  HERMORAY NJ05NW0093 Forres  Pill-box				
HERMORAY NJ05NW0291 Spinningdale, North Road, Forres  HERMORAY NJ05NW0292 Greenwood, North Road, Forres  HERMORAY NJ05NW0125 Bonnyrigg, Forres  HERMORAY NJ05NW0022 Forres  HERMORAY NJ05NW0022 Forres  HERMORAY NJ05NW0294 46 North Road, Forres  HERMORAY NJ05NW0293 44 North Road, Forres  HERMORAY NJ05NW0293 Forres Bobbin Mill  HERMORAY NJ05NW0093 Forres  Pill-box	HERMORAY	NJ05NW0145	Castle Inn, 29 Caroline Street, Forres	Inn
HERMORAY NJ05NW0292 Greenwood, North Road, Forres  Slaughterhouse and gas works  HERMORAY NJ05NW0022 Forres  HERMORAY NJ05NW0022 Forres  HERMORAY NJ05NW0294 46 North Road, Forres  HERMORAY NJ05NW0293 44 North Road, Forres  HERMORAY NJ05NW0293 Forres Bobbin Mill  HERMORAY NJ05NW0359 Forres Bobbin Mill  HERMORAY NJ05NW0093 Forres  Pill-box				House
HERMORAYNJ05NW0292Greenwood, North Road, ForresHERMORAYNJ05NW0125Bonnyrigg, Forresand gas worksHERMORAYNJ05NW0022ForresFlint knifeHERMORAYNJ05NW029446 North Road, ForresHouseHERMORAYNJ05NW029344 North Road, ForresHouseHERMORAYNJ05NW0359Forres Bobbin MillMillHERMORAYNJ05NW0093ForresPill-box	HERMORAY	NJ05NW0291	Spinningdale, North Road, Forres	
HERMORAY NJ05NW0125 Bonnyrigg, Forres and gas works HERMORAY NJ05NW0022 Forres Flint knife HERMORAY NJ05NW0294 46 North Road, Forres House HERMORAY NJ05NW0293 44 North Road, Forres House HERMORAY NJ05NW0359 Forres Bobbin Mill Mill HERMORAY NJ05NW0093 Forres Pill-box				House
HERMORAYNJ05NW0125Bonnyrigg, Forresand gas worksHERMORAYNJ05NW0022ForresFlint knifeHERMORAYNJ05NW029446 North Road, ForresHouseHERMORAYNJ05NW029344 North Road, ForresHouseHERMORAYNJ05NW0359Forres Bobbin MillMillHERMORAYNJ05NW0093ForresPill-box	HERMORAY	NJ05NW0292	Greenwood, North Road, Forres	
HERMORAYNJ05NW0022ForresFlint knifeHERMORAYNJ05NW029446 North Road, ForresHouseHERMORAYNJ05NW029344 North Road, ForresHouseHERMORAYNJ05NW0359Forres Bobbin MillMillHERMORAYNJ05NW0093ForresPill-box				Slaughterhouse
HERMORAYNJ05NW029446 North Road, ForresHouseHERMORAYNJ05NW029344 North Road, ForresHouseHERMORAYNJ05NW0359Forres Bobbin MillMillHERMORAYNJ05NW0093ForresPill-box	HERMORAY	NJ05NW0125	Bonnyrigg, Forres	_
HERMORAY NJ05NW0293 44 North Road, Forres House HERMORAY NJ05NW0359 Forres Bobbin Mill HERMORAY NJ05NW0093 Forres Pill-box		NJ05NW0022		•
HERMORAY NJ05NW0359 Forres Bobbin Mill Mill HERMORAY NJ05NW0093 Forres Pill-box	HERMORAY	NJ05NW0294	46 North Road, Forres	
HERMORAY NJ05NW0093 Forres Pill-box	HERMORAY	NJ05NW0293	44 North Road, Forres	House
	HERMORAY	NJ05NW0359	Forres Bobbin Mill	Mill
HERMORAY NJ05NW0045 Benromach Distillerv. Waterford Road. Forres Distillerv	HERMORAY	NJ05NW0093	Forres	Pill-box
HERMORAY NJ05NW0045 Benromach Distillerv. Waterford Road. Forres Distillerv				
2.00	HERMORAY	NJ05NW0045	Benromach Distillery, Waterford Road, Forres	Distillery

# HES

Dataset	Dataset UID	Name	OS NGR	Classification
		Forres, Strathcona	NJ 03468	No Class (event) (period
RCAHMS	358645	Road	58696	Unassigned)

		Forres, Bogton Road,	NJ 03608	Football Ground, Forres Mechanics
RCAHMS	356621	Mosset Park	59218	Football Club
RCAHMS	253766	Forres, 5 Milne's Wynd	NJ 03780 59095	Term Pending
RCAHMS	194965	Forres, High Street, General	NJ 03782 58991	General View
RCAHMS	253953	Forres, 55 High Street	NJ 03784 59002	Term Pending
RCAHMS	15834	Forres, 51, 53 High Street	NJ 03789 59005	House (19th Century), Shop (19th Century)
RCAHMS	15832	Forres, High Street, Mechanics Institute	NJ 03795 59018	Hospital (first World War), Town Hall (19-20th Century), War Memorial (20th Century), Town Halland War Memorial Plaque, Forres Hall Red Cross Hospital
RCAHMS	253934	Forres, 52, 54 High Street, Queen's Hotel	NJ 03799 58986	Hotel (period Unassigned), Academy Lane
RCAHMS	195063	Forres, High Street, St Leonard's Church	NJ 03800 59049	Church (20th Century), Tulloch Park, Forres High United Free Church
RCAHMS	172839	Forres, 46, 48, 50, 50a High Street	NJ 03809 58997	Term Pending
RCAHMS	172790	Forres, 17 Batchen Street	NJ 03811 59100	Term Pending, Batchen's Wynd
RCAHMS	249821	Forres, Milne's Wynd, 3 Murdoch Place	NJ 03817 59062	Term Pending
RCAHMS	172838	Forres, 44 High Street	NJ 03819 59008	Term Pending, 2 Urquhart Street
RCAHMS	111061	Forres, High Street, Queens Hotel	NJ 03820 58970	No Class (event)
RCAHMS	195141	Forres, Milne's Wynd, 2 Murdoch Place	NJ 03824 59054	Term Pending
RCAHMS	172798	Forres, 45-45a High Street	NJ 03831 59045	Term Pending, Mylne's Wynd
RCAHMS	172789	Forres, 7 Batchen Street	NJ 03832 59076	Term Pending, Batchen's Wynd
RCAHMS	15831	Forres, 4 Urquhart Street	NJ 03835 58987	House (period Unknown)
RCAHMS	172788	Forres, 5 Batchen Street	NJ 03838 59070	Term Pending, Batchen's Wynd
RCAHMS	253872	Forres, 6 Urquhart Street	NJ 03840 58979	Term Pending
RCAHMS	266033	Forres, 3a Urquhart Street	NJ 03847 58989	Term Pending
RCAHMS	15835	Forres, 30, 32 High Street	NJ 03853 59031	House (18th Century)
RCAHMS	172395	Forres, 3 Urquhart Street	NJ 03853 58992	Term Pending

		Forres, 35 North	NJ 03858	
RCAHMS	320324	Road, Benrinnes	59160	Cottage (19th Century)
RCAHMS	87426	Forres, Batchen Street And High Street	NJ 03860 59060	No Class (event)
RCAHMS	172834	Forres, 22-24 High Street	NJ 03868 59046	Term Pending
RCAHMS	195131	Forres, High Street, St Margaret's Roman Catholic Church	NJ 03913 59110	Church (period Unassigned), South Street, Roman Catholic Church Of Saint Margaret
RCAHMS	172833	Forres, High Street, Anderson's Primary School	NJ 03920 59036	School (19th Century), Anderson's Institution, Forres Academy, South Street
RCAHMS	172796	Forres, 13 High Street, Glen Cairn	NJ 03951 59120	Term Pending
RCAHMS	172899	Forres, Victoria Road, Forres House	NJ 03975 59095	House (period Unassigned)
RCAHMS	194855	Forres, South Street, General	NJ 03976 58999	General View
RCAHMS	184020	Forres, Grant Park	NJ 04000 59100	Public Park (19-20th Century)
RCAHMS	284833	Forres, Grant Park, Bowling Pavilion	NJ 04017 59031	Pavilion (period Unassigned)
RCAHMS	172392	Forres, 15 Tolbooth Street, Dunroamin	NJ 03806 58862	Term Pending, Boyne Place
RCAHMS	253866	Forres, 17 Tolbooth Street, The Old Manse	NJ 03832 58872	Manse (period Unassigned)
RCAHMS	253863	Forres, 14, 16, 18 Tolbooth Street	NJ 03775 58875	Term Pending
RCAHMS	266030	Forres, 7, 9 Tolbooth Street	NJ 03785 58883	Term Pending, Old Market
RCAHMS	172391	Forres, 11 Tolbooth Street, The Old Market	NJ 03785 58891	Market (period Unassigned), Shop (period Unassigned), G. Nicol And Son, Butchers And Gamedealers
RCAHMS	266023	Forres, 3 Tolbooth Street	NJ 03777 58896	Term Pending, Old Market
RCAHMS	15830	Forres, 26 Urquhart Street, Strathville	NJ 03893 58897	House (period Unassigned), South Street
RCAHMS	15828	Forres, 24b Urquhart Street	NJ 03885 58899	House (19th Century)
RCAHMS	15827	Forres, 24a Urquhart Street	NJ 03892 58906	House (19th Century)
RCAHMS	249174	Forres, 22a Urquart Street	NJ 03878 58907	Term Pending
RCAHMS	15822	Forres, 25 Urquhart Street, Bellevue	NJ 03918 58912	House (19th Century), South Street
RCAHMS	172330	Forres, 76c High Street	NJ 03767 58912	Term Pending, 1 Tolbooth Street

		Forres, 22 Urquhart	NJ 03886	
RCAHMS	15826	Street	58914	House (19th Century)
		Forres, 76b High	NJ 03780	
RCAHMS	249760	Street	58916	Term Pending
		Forres, 23 Urquhart	NJ 03902	
RCAHMS	15821	Street, Lenmohr	58917	Cottage (19th Century)
		Forres, 21 Urguhart	NJ 03896	
RCAHMS	15820	Street, Cardean	58919	House (19th Century)
		Forres, 20a Urguhart	NJ 03881	
RCAHMS	15824	Street	58920	House (19th Century)
		Forres, 20b Urquhart	NJ 03880	
RCAHMS	15825	Street	58920	House (19th Century)
		Forres, 76a High	NJ 03775	,,
RCAHMS	249759	Street	58924	Term Pending
		Forres, 70e High	NJ 03778	
RCAHMS	249727	Street	58926	Term Pending
		Forres, 18 Urquhart	NJ 03875	House (19th Century), Union
RCAHMS	15823	Street, St Florians	58928	Cottage
		Forres, 70c High	NJ 03785	
RCAHMS	249726	Street	58931	Term Pending
		Forres, 17 Urquhart	NJ 03880	
RCAHMS	15819	Street	58939	House (19th Century)
		Forres, 70b High	NJ 03777	
RCAHMS	249725	Street	58941	Term Pending
			NJ 03939	
RCAHMS	253862	Forres, 5 South Street	58944	Term Pending
RCAHMS	253798	Forres, 4 South Street	NJ 03942 58951	Term Pending
NCATIVI3	233736	Forres, 70a High	NJ 03772	Term Femaling
RCAHMS	265605	Street	58952	Term Pending
110, 111110	203003		NJ 03778	Term rename
RCAHMS	253952	Forres, 66 High Street	58956	Term Pending
		Forres, 3 South Street,	NJ 03945	
RCAHMS	253797	Willowbrae Cottage	58956	Cottage (period Unassigned)
		<u>_</u>	NJ 03770	, i
RCAHMS	172842	Forres, 64 High Street	58964	Term Pending
		Forres, 60-62 High	NJ 03777	
RCAHMS	172841	Street	58968	Term Pending
		Forres, Sanguhar	NJ 03869	
RCAHMS	194839	Road, General	58573	General View
		Forres, Sanguhar	NJ 03925	
RCAHMS	253924	Road, Invery	58600	Term Pending
		Forres, 8 St Leonard's	NJ 04104	-
RCAHMS	253814	Road, Strathglass	58700	Term Pending, Nelson Road
		Forres, 6 St Leonard's	NJ 04055	5 5,
RCAHMS	253816	Road, The Knoll	58708	Term Pending
NCALIVIS	233010	Road, THE KHOII	30700	remi remains

		Forres, Cumming Street, Moray District	NJ 03779	Church (period Unassigned), Workshop (period Unassigned), Former United Free Church,
RCAHMS	194793	Council Workshop	58711	Orchard Road
RCAHMS	172298	Forres, 12 Bank Lane, Invermay	NJ 03797 58745	House (19th Century)
RCAHMS	172906	Forres, 29 St Leonard's Road, The Elms	NJ 04115 58746	Term Pending, Elm Cottage
RCAHMS	253838	Forres, 27 St Leonard's Road	NJ 04104 58769	Term Pending, Woodlea
RCAHMS	253844	Forres, 25 St Leonard's Road, Craigouris	NJ 04040 58770	House (19th Century), 12 St Leonard's Road
RCAHMS	253893	Forres, 23 St Leonard's Road	NJ 04028 58776	Terraced House (19th Century), 10 St Leonard's Road
RCAHMS	253892	Forres, 21 St Leonard's Road	NJ 04019 58780	Term Pending, 8 St Leonard's Road
RCAHMS	253821	Forres, Sanquhar Road, British Legion Hall	NJ 03905 58782	British Legion Hall (20th Century), St Leonard's Road, Independant Church
RCAHMS	172902	Forres, 19 St Leonard's Road, Towerside	NJ 04006 58787	House (19th Century), 6 St Leonard's
RCAHMS	73810	Forres, 7 Saint Leonards Road, Rosebank	NJ 03930 58800	Pictish Symbol Stone (pictish), Forres 2
RCAHMS	172297	Forres, Bank Lane, Granville	NJ 03766 58800	House (19th Century)
RCAHMS	172393	Forres, Tolbooth Street, Glenerna Cottage	NJ 03793 58811	Cottage (period Unassigned), Fulton Road, Glenerney Cottage
RCAHMS	172892	Forres, 13 St Leonard's Road, Rosebank	NJ 03935 58816	Villa (19th Century), 3 St Leonard's Road
RCAHMS	172890	Forres, 11 St Leonard's Road, Laurelbank	NJ 03921 58821	Villa (19th Century), 2 St Leonard's Road
RCAHMS	15817	Forres, 32 Tolbooth Street	NJ 03812 58828	House (18th Century), Fulton Road
RCAHMS	194812	Forres, 1 Nicol Place	NJ 03878 58832	Term Pending, South Street
RCAHMS	15845	Forres, 28 Tolbooth Street	NJ 03774 58835	House (19th Century), Fulton Road
RCAHMS	253805	Forres, 21 Tolbooth Street	NJ 03825 58838	Term Pending
RCAHMS	253772	Forres, 2 Nicol Place	NJ 03872 58841	Term Pending, South Street

RCAHMS	253804	Forres, 30 Tolbooth Street	NJ 03799 58845	Term Pending
RCAHMS	253864	Forres, 26 Tolbooth Street	NJ 03792 58853	Term Pending
RCAHMS	194737	Forres, Leys Court	NJ 03865 58855	Term Pending
RCAHMS	194900	Forres, Tolbooth Street, General	NJ 03787 58860	General View
RCAHMS	172818	Forres, 107 High Street	NJ 03666 58901	Term Pending
RCAHMS	15798	Forres, High Street, Market Cross	NJ 03699 58905	Market Cross (post Medieval), Mercat Cross
RCAHMS	172394	Forres, 2-6 Tolbooth Street, Red Lion Hotel	NJ 03751 58905	Hotel (period Unassigned), House (period Unassigned), Public House (period Unassigned), Brander's Inn
RCAHMS	172355	Forres, 82 High Street	NJ 03735 58906	Warehouse (period Unassigned)
RCAHMS	265575	Forres, 103b, 105 High Street	NJ 03667 58907	Tenement (19th Century)
RCAHMS	249798	Forres, 84a, 84b, 86 High Street	NJ 03721 58908	Term Pending
RCAHMS	172817	Forres, 101, 103 High Street	NJ 03673 58912	Term Pending
RCAHMS	69429	Forres, 1 Tolbooth Street, Falconer Museum	NJ 03763 58913	Museum (19-20th Century), Tolbooth Bow
RCAHMS	265574	Forres, 99 High Street	NJ 03680 58915	Term Pending
RCAHMS	345941	Forres, 103c High Street	NJ 03655 58920	Office (19th Century)
RCAHMS	172815	Forres, 95, 97a High Street	NJ 03688 58920	Term Pending
RCAHMS	172814	Forres, 93 High Street	NJ 03696 58922	Term Pending
RCAHMS	249718	Forres, 97j High Street	NJ 03673 58922	Term Pending
RCAHMS	172813	Forres, 89 High Street	NJ 03702 58928	Term Pending
RCAHMS	15799	Forres, High Street, Tolbooth	NJ 03732 58929	Tolbooth (19th Century), Tolbooth (18th Century)(possible), Town House (19th Century), Tolbooth Street, Town House
RCAHMS	172331	Forres, Tolbooth Street, Fountain	NJ 03754 58929	Fountain (period Unassigned)
RCAHMS	249723	Forres, 97h High Street	NJ 03660 58934	Term Pending, Leask Road
RCAHMS	15849	Forres, General	NJ 03723 58935	Burgh (medieval), Town (medieval)

		5 05 07 111 1	NU 00704	
DCALINAC	472240	Forres, 85-87 High	NJ 03704	To our Boarding
RCAHMS	172319	Street	58935	Term Pending
DCALINAC	406206	F	NJ 03724	To a fee in different and
RCAHMS	196396	Forres	58936	Town (period Unassigned)
D.C.A.U.A.C.	240750	5 74111 1 61	NJ 03765	T
RCAHMS	249758	Forres, 74 High Street	58937	Term Pending, 74a, 74b, 74d
			NJ 03710	
RCAHMS	264799	Forres, 83 High Street	58938	Term Pending
			NJ 03715	
RCAHMS	172318	Forres, 81 High Street	58943	Term Pending, North Street
		Forres, 76, 78 High	NJ 03751	
RCAHMS	172845	Street	58948	Term Pending, Tolbooth Street
			NJ 03722	
RCAHMS	265706	Elgin, 79 High Street	58951	Term Pending
			NJ 03761	
RCAHMS	172844	Forres, 72 High Street	58953	Term Pending
		Elgin, 75, 77 High	NJ 03727	
RCAHMS	265705	Street	58956	Term Pending
DCALINAC	240724	Forres, 68, 70 High	NJ 03765	Torm Danding
RCAHMS	249724	Street	58959	Term Pending
		Forres, North Street,	NJ 03691	Hotel (period Unassigned), Leask
RCAHMS	15842	Eagle Hotel	58959	Road
			NJ 03734	
RCAHMS	172316	Forres, 73 High Street	58960	Term Pending
		Forres, 69-71 High	NJ 03740	
RCAHMS	172315	Street	58967	Term Pending, 1 Caroline Street
		Forres, 6 And 7 Bank	NJ 03705	Terraced House(s) (period
RCAHMS	172296	Lane	58833	Unassigned)
110, 111110	1,2230		NJ 03668	onassignes,
RCAHMS	253755	Forres, 5a Cumming Street	58837	Term Pending
KCATIVIS	233/33			Term Pending
		Forres, 5 Cumming	NJ 03665	
RCAHMS	172306	Street	58843	House (19th Century)
		Forres, 6 Cumming	NJ 03689	
RCAHMS	172307	Street	58845	House (18th Century)
		Forres, 3 And 3a	NJ 03661	
RCAHMS	172305	Cumming Street	58846	Term Pending
		<b>6</b> 11 11	NJ 03695	
RCAHMS	172294	Forres, 5 Bank Lane	58847	House (19th Century)
			NJ 03691	
RCAHMS	265709	Elgin, 4 Bank Lane	58851	House (19th Century)
		-		
DCALINAC	172200	Forres, 114, 116 High	NJ 03654	Torm Donding Cumming Street
RCAHMS	172360	Street	58856	Term Pending, Cumming Street
DCVTIVAC	172202	Forros 2 Pank Lana	NJ 03688	House (10th Contunt)
RCAHMS	172293	Forres, 3 Bank Lane	58858	House (19th Century)
DCVIIVAC	172202	Former 2 Dank Lane	NJ 03682	House (10th Contum)
RCAHMS	172292	Forres, 2 Bank Lane	58865	House (19th Century)
DCALINAC	240004	Forres, 94c High	NJ 03737	Torm Donding
RCAHMS	249804	Street	58868	Term Pending
		Forres, 108-112 High	NJ 03671	
RCAHMS	172358	Street	58870	Term Pending, Cumming Street

			NJ 03678	
RCAHMS	172290	Forres, 1 Bank Lane	58870	House (period Unassigned)
RCAHMS	249803	Forres, 106 High Street	NJ 03676 58873	Term Pending
		Forres, 100b High	NJ 03705	
RCAHMS	249802	Street	58873	Term Pending
RCAHMS	249177	Forres, 100b High Street	NJ 03704 58874	Term Pending
		Forres, 84e High	NJ 03747	_
RCAHMS	249799	Street	58875	Term Pending
RCAHMS	264802	Forres, 96, 98 High Street, Stables	NJ 03718 58876	Stable(s) (period Unassigned)
		Forres, 100, 102 High		
		Street, Bank Of	NJ 03681	Bank (financial) (19th Century),
RCAHMS	172325	Scotland	58882	Caledonian Bank
110/111113	172323	Forres, 84d High	NJ 03742	Calcadinari Barik
RCAHMS	249800	Street	58883	Term Pending
		Forres, 96, 98 High	NJ 03712	Carriage House (period
RCAHMS	264801	Street, Gighouse	58885	Unassigned)
1107111113	201001	Forres, 100a High	NJ 03695	onassigned)
RCAHMS	249176	Street	58886	Term Pending
ICALIVIS	243170	Street	38880	
		5 400 111 1	NU 00 50 4	Bank (financial) (period
DCALINAC	472224	Forres, 100 High	NJ 03694	Unassigned), North Of Scotland
RCAHMS	172324	Street Forres, 113 High	58887 NJ 03656	And Town And County Bank
RCAHMS	172821	Street	58888	Term Pending
T(C/ (TTIVIS	172021	30000	NJ 03750	Term renaing
RCAHMS	111116	Forres, 82 High Street	58890	No Class (event)
		Forres, 96, 98 High		
		Street, Clydesdale	NJ 03701	Bank (financial) (period
RCAHMS	172322	Bank	58892	Unassigned), British Linen Bank
		Forres, 82b High	NJ 03745	3 "
RCAHMS	249797	Street	58892	Term Pending
		Forres, 84c High	NJ 03735	
RCAHMS	249801	Street	58892	Term Pending
				Term Pending, 88a, 88b High
				Street, 90a, 90b, 90c, 90d High
		Forres, 88-94 High	NJ 03722	Street, 92a, 92b, 92c, 92d High
RCAHMS	172356	Street	58893	Street, 94a, 94b High Street
		Forres, 109, 111 High	NJ 03659	
RCAHMS	265576	Street	58893	Term Pending
			NJ 03700	
RCAHMS	15804	Forres	58900	Medallion (medieval)
			NJ 03500	
RCAHMS	15848	Forres	59000	Coin (roman)
	,====		NJ 03520	51 1 (f): 1)(i
RCAHMS	15800	Forres Gasworks	59120	Blade (flint)(bronze Age)
DCALINAC	15050	Formes Consumite	NJ 03526	Cos Morks (10, 20th Continue)
RCAHMS	15858	Forres, Gasworks	59141	Gas Works (19-20th Century)

			NI OSECO	
RCAHMS	253777	Forres, 94 North Road	NJ 03560 59002	Term Pending
RCAHMS	194787	Forres, North Road, Spinningdale	NJ 03614 59046	Term Pending
RCAHMS	253858	Forres, 3 North Street, Sheila Place	NJ 03624 59096	Term Pending
RCAHMS	253786	Forres, 27 North Street	NJ 03626 59023	Cottage (period Unassigned), North Road
RCAHMS	194781	Forres, North Road, Greenwood	NJ 03631 59104	Term Pending
RCAHMS	194662	Forres, Caroline Street, General	NJ 03636 59056	General View
RCAHMS	172793	Forres, 29 Caroline Street, The Castle	NJ 03639 59036	Inn (18th Century), North Road
RCAHMS	253951	Forres, 12 North Street	NJ 03643 58999	Term Pending
RCAHMS	15843	Forres, 10 North Street, Restcot	NJ 03653 58992	Cottage (19th Century)
RCAHMS	320320	Forres, 6 North Street	NJ 03663 58986	Cottage (19th Century)
RCAHMS	194798	Forres, North Street, General	NJ 03666 58990	General View
RCAHMS	194797	Forres, 48a-48 North Road	NJ 03668 59143	Term Pending
RCAHMS	320325	Forres, 75 High Street	NJ 03669 59004	Workshop (period Unassigned)
RCAHMS	253751	Forres, 24 Caroline Street	NJ 03676 59033	Term Pending
RCAHMS	253779	Forres, 17 North Street	NJ 03678 58986	Term Pending
RCAHMS	172313	Forres, 4 Hepworth Lane	NJ 03689 58988	House (19th Century)
RCAHMS	194782	Forres, North Road, General	NJ 03690 59119	General View
RCAHMS	253752	Forres, 24a Caroline Street	NJ 03690 59050	Term Pending
RCAHMS	172312	Forres, 3 Hepworth Lane	NJ 03694 58985	House (19th Century)
RCAHMS	15836	Forres, 44 North Road, Berbice	NJ 03702 59153	House (19th Century)
RCAHMS	172310	Forres, 2 Hepworth Lane	NJ 03702 58980	House (19th Century)
RCAHMS	15837	Forres, 46 North Road	NJ 03704 59141	Cottage (19th Century)
RCAHMS	172309	Forres, 1 Hepworth Lane	NJ 03708 58973	House (18th Century)
RCAHMS	172314	Forres, 63-67 High Street, Carlton Hotel	NJ 03748 58984	Hotel (period Unassigned), Caroline Street, The Plough Inn

		Forres, 8 Milne's	NJ 03749	
RCAHMS	253768	Wynd	59121	Term Pending
RCAHMS	253767	Forres, 6 Milne's Wynd	NJ 03757 59114	Term Pending
RCAHMS	15833	Forres, 57 High Street, Royal Bank Of Scotland	NJ 03774 59001	Bank (financial) (19th Century), National Bank Of Scotland
RCAHMS	194749	Forres, Milne's Wynd, General	NJ 03775 59091	General View
RCAHMS	172276	Forres, Burngreen Lane, Woollen Mill	NJ 03480 58900	Mill (period Unassigned)
RCAHMS	195199	Forres, Burngreen, General	NJ 03492 58892	General View
RCAHMS	81573	Forres, Gordon Street, Royanville	NJ 03500 58900	Manse (period Unassigned), Unidentified Pottery, Gordon Road, Forres Manse
RCAHMS	253749	Forres, 2 Burngreen Lane	NJ 03505 58905	Term Pending
RCAHMS	194712	Forres, Gordon Street	NJ 03527 58929	Storehouse (period Unassigned), Burngreen Lane
RCAHMS	249772	Forres, 135d And 135e High Street	NJ 03535 58856	Cottage (period Unassigned)
RCAHMS	195164	Forres, 10 Gordon Street, Burnside House	NJ 03540 58920	House (period Unassigned)
RCAHMS	249763	Forres, 129d High Street	NJ 03545 58862	Term Pending
RCAHMS	249770	Forres, 135c High Street	NJ 03545 58845	Term Pending
RCAHMS	249762	Forres, 129c High Street	NJ 03548 58857	Term Pending
RCAHMS	249769	Forres, 135b High Street	NJ 03549 58839	Term Pending
RCAHMS	249768	Forres, 135a High Street	NJ 03550 58831	Term Pending
RCAHMS	249761	Forres, 129b High Street	NJ 03551 58851	Term Pending
RCAHMS	172830	Forres, 131, 133, 135 High Street	NJ 03557 58830	Term Pending
RCAHMS	172826	Forres, 129 High Street	NJ 03564 58832	Term Pending
RCAHMS	15797	Forres, High Street, St Laurence Parish Church	NJ 03565 58876	Chapel (period Unassigned), Church (medieval), War Memorial (period Unassigned), Gordon Street, St Laurence's Chapel, Parish Church Of St Lawrence, War Memorial Roll Of Honour

		Forres, 154 High	NJ 03576	
RCAHMS	81575	Street	58846	House (19th Century)
RCAHMS	172371	Forres, 144 High Street	NJ 03592 58827	Term Pending
RCAHMS	272973	Forres, High Street, St Laurence Parish Church, Burial Ground	NJ 03596 58877	Burial Ground (period Unassigned)
			NJ 03597	Cottage (period Unassigned), Singapore Cottage, North Road,
RCAHMS	253773	Forres, Singapore	58947	Leask Road
RCAHMS	111041	Forres, 2 Gordon Street	NJ 03600 58910	No Class (event)
RCAHMS	172369	Forres, 134-40 High Street	NJ 03602 58833	Term Pending
RCAHMS	172288	Forres, 1 Gordon Street	NJ 03621 58891	House (19th Century), Leask Road
RCAHMS	172367	Forres, 128, 130, 132, 132a High Street	NJ 03623 58840	Term Pending
RCAHMS	320318	Forres, Leask Road, Hanover Court, Traditional House	NJ 03630 58958	Detached House (19th Century)
RCAHMS	172326	Forres, 122-6 High Street, Longview Hotel	NJ 03635 58848	Hotel (period Unassigned), Post Office (19-20th Century), Former Forres Post Office
RCAHMS	249766	Forres, 115c High Street	NJ 03638 58904	Term Pending
RCAHMS	249764	Forres, 115b High Street	NJ 03644 58898	Term Pending
RCAHMS	172366	Forres, 118-118a High Street	NJ 03644 58858	Term Pending, 118, 120 High Street
RCAHMS	172825	Forres, 117, 119, 121 High Street	NJ 03645 58885	Term Pending
RCAHMS	172822	Forres, 115a High Street	NJ 03649 58893	Term Pending
RCAHMS	331418	Forres, 11 High Street, Ta Centre	NJ 03925 59165	Drill Hall (20th Century), Drill Hall (first World War)
RCAHMS	253917	Forres, North Road, Northcot	NJ 04026 59192	Term Pending, Russell Place
RCAHMS	196320	Forres, Trafalgar House	NJ 04200 59200	House (period Unassigned), Forres, Trafalgar Park
RCAHMS	172908	Forres, Victoria Road, Braeriach	NJ 04070 59201	Term Pending
RCAHMS	172900	Forres, Victoria Road, Forres House, East Lodge	NJ 04189 59207	Gate Lodge (period Unassigned)
RCAHMS	172909	Forres, Victoria Road, St John's Episcopal Church	NJ 04087 59209	Church (period Unassigned)

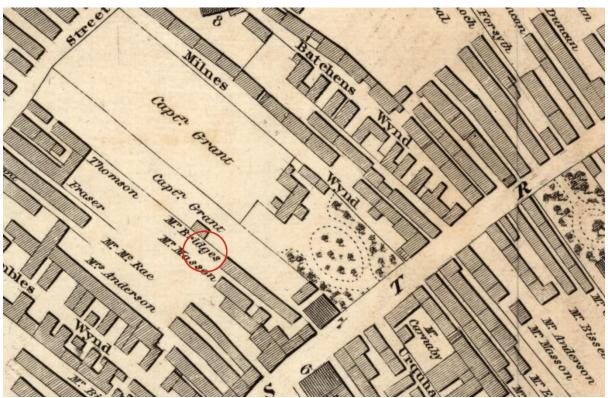
		Forres, 1 Russell	NJ 04010	
RCAHMS	172911	Place, Firth View	59215	Term Pending
RCAHMS	81615	Forres, Invererne Road	NJ 03392 59217	Pillbox (20th Century)
TC/ (I IIVIS	01013	Forres, Victoria Road,	33217	1 moox (20th century)
		St John's Episcopal	NJ 04094	
RCAHMS	172910	Church, Rectory	59222	Rectory (post Medieval)
RCAHMS	253796	Forres, Russell Place, School	NJ 04051 59234	School (period Unassigned), St John's School
RCAHMS	172893	Forres, Victoria Road, Roseville	NJ 04155 59243	House (19th Century)
RCAHMS	194828	Forres, Russell Place, General	NJ 04038 59265	General View
RCAHMS	253881	Forres, Victoria Road, St Ronan's	NJ 04179 59287	Term Pending
RCAHMS	194809	Forres, Orchard Road, Orchard House	NJ 03644 58702	House (period Unassigned), South Street
		Forres, Castlehill	NJ 03578	
RCAHMS	194689	Road, General	58722	General View
RCAHMS	15794	Forres Castle	NJ 03410 58730	Castle (medieval), Motte (medieval)(possible), Forres, High Street, Castle Hill, Castlehill
RCAHMS	172301	Forres, High Street, Monument To James Thomson	NJ 03405 58731	Commemorative Monument (period Unassigned), Castlehill, Castle Hill
IVE/ II IIVIS	172301	Forres, 2 Castlehill	30731	custic IIII
		Road, United Free	NJ 03549	
RCAHMS	253753	Church Manse	58757	Manse (period Unassigned)
RCAHMS	183574	Forres, High Street, Post Office	NJ 03500 58760	Post Office (19-20th Century)
				Church (19th Century), Castlehill
RCAHMS	172300	Forres, High Street, Castlehill Church	NJ 03530 58777	Road, Former United Presbyterian Church
		Forres, 154d High	NJ 03599	
RCAHMS	238668	Street	58782	Term Pending
DCALIA 4C	240022	Forres, 160b, 160c	NJ 03576	Torm Danding
RCAHMS	249823	High Street Forres, 154c High	58789 NJ 03592	Term Pending
RCAHMS	238666	Street	58793	Term Pending
		Forres, 160a High	NJ 03569	
RCAHMS	249822	Street	58797	Term Pending
RCAHMS	283759	Bridge Street	NJ 03400 58800	Lade (period Unassigned), Forres Flood Alleviation Project
			NJ 03500	,
RCAHMS	15795	Forres, High Street	58800 NJ 03500	Coin (roman)
RCAHMS	15850	Forres, High Street	58800	Coin (roman)

			1	
		Forres, 88-94 High		
	0.4==.4	Street, Smoker's	NJ 03700	
RCAHMS	81574	Building	58800	Unidentified Pottery (medieval)
		Forres, 154b High	NJ 03585	
RCAHMS	238663	Street	58801	Term Pending
		Forres, Bridge Street,	NJ 03534	
RCAHMS	194651	General	58801	General View
				House (19th Century), Shop (19th
		Forres, 168 High	NJ 03551	Century), 1 Castlehill Road, The
RCAHMS	172376	Street	58802	Thistle
		Forres, Hainings Road,	NJ 03622	
RCAHMS	195135	Park View	58802	Term Pending
		Forres, Hainings Road,	NJ 03642	
RCAHMS	195138	Kirkholm	58804	Term Pending, Kirkside
DCALINAC	472274	Forres, 162 High	NJ 03562	Tawa Baadina
RCAHMS	172374	Street	58808	Term Pending
DCALIA 4C	220657	Forres, 154a High	NJ 03580	To the Brookley
RCAHMS	238657	Street	58809	Term Pending
				Manse (period Unassigned), Shop
				(period Unassigned), Church Of
DCALINAC	172220	Forres, 145 High	NJ 03528	Scotland Manse, Forres Parish
RCAHMS	172320	Street Forres, 139 High	58812 NJ 03549	Manse
RCAHMS	172832	Street	58823	Term Pending
11071111113	172032	Forres, High Street,	NJ 03498	Term renaing
RCAHMS	320319	149c(?)	58827	Cottage (period Unassigned)
ICATIVIS	320313	, ,		cottage (period offassigned)
RCAHMS	172321	Forres, 145b High Street	NJ 03517 58827	Term Pending
11071111113	172321		NJ 03267	Term renaing
RCAHMS	194745	Forres, Market Street, General	58939	General View
INC/ NITIVIS	154143		NJ 03269	General view
RCAHMS	253764	Forres, 16 Market Street	58972	Term Pending, Walker Court
110,111113	233704	Forres, 2 Market	NJ 03290	remire many, water court
RCAHMS	253763	Street, Rose Cottage	58900	Cottage (period Unassigned)
110,111113	233703	Forres, Waterford	NJ 03310	Depot (modern), Mills, Coal And
RCAHMS	242083	Road, Depot	59200	Agricultural Products
INC/ (I IIVI)	2-72003		NJ 03353	Road Bridge (post Medieval), Burn
RCAHMS	15844	Forres, Bridge Street, Castle Bridge	58772	Of Mosset
ACAI IIVI3	13044	castic bridge	30772	O1 141033Ct

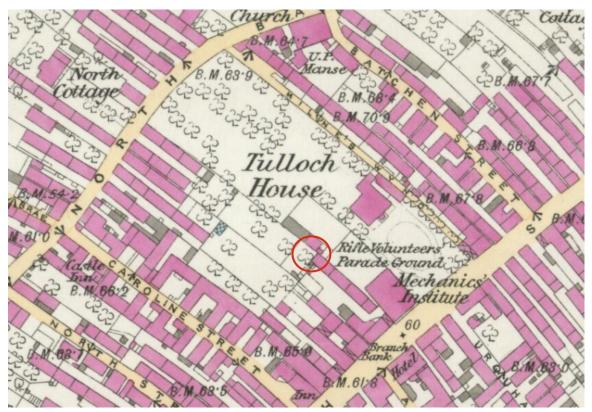
# **APPENDIX 2 MAPS**



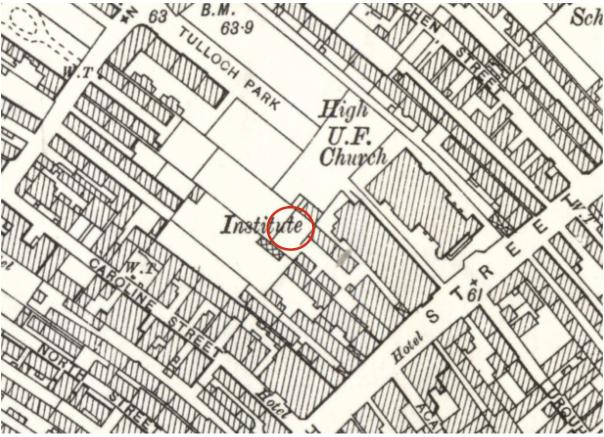
Illus 3 Roy's map of 1747-55 showing approximate area of site outlined in red (*copyright National Library of Scotland*)



Illus 4 Wood's map of 1823 showing approximate area of site outlined in red (*copyright National Library of Scotland*)



Illus 5 First Edition OS map showing site outlined in red (*copyright National Library of Scotland*) Elginshire Elginshire & Nairnshire (Det. No.1) X.8 (Combined) Survey date: 1868 Publication date: 1895



Illus 6 Second Edition OS map showing site outlined in red (*copyright National Library of Scotland*) Elginshire X.8 (Dyke and Moy; Forres) Publication date: 1905 Revised: 1904

# **APPENDIX 3 PHOTOGRAPHS**

- 1 View of site rear of Town Hall facing SW.
- 2 View of carpark facing NE.
- 3 View of excavated trench facing S. Scale 1m.
- 4 View of excavated trench facing N. Scale 1m.
- 5 View of excavated trench facing N. Scale 1m.
- 6 View of excavated trench facing N. Scale 1m.
- 7 View of excavated trench rear of Town Hall facing SE. Scale 1m.
- 8 View of excavated trench rear of Town Hall facing NE. Scale 1m.
- 9 View of excavated trench rear of Town Hall facing SW. Scale 1m.
- 10 View of excavated trench rear of Town Hall facing S. Scale 1m.
- 11 View of excavated trench rear of Town Hall facing SW. Scale 1m.

