Netherhills Croft, Fisherie, Turriff, Aberdeenshire AB53 5SD Report on Level 1 Standing Building Survey

Aberdeenshire Council Planning application APP/2020/1326



Alison Cameron Cameron Archaeology 28 September 2020



CONTENTS

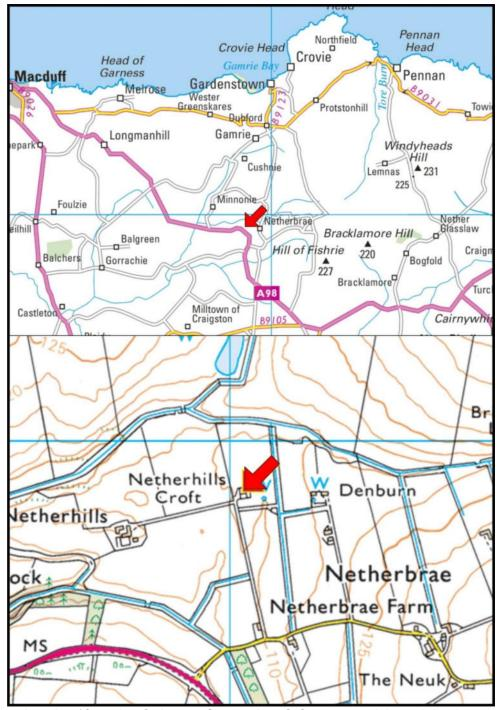
| 1 | INTRODUCTION | 3 |
|-------|---|---------|
| 2 | BACKGROUND | 4 |
| 3 | THE LEVEL 1 STANDING BUILDING SURVEY | 4 |
| 4 | CONCLUSIONS AND RECOMMENDATIONS | 9 |
| 5 | ACKNOWLEDGEMENTS | 9 |
| ΑP | PENDIX 1 MAPS | 10 |
| ΑP | PENDIX 2 PHOTOGRAPHS | 11 |
| | | |
| ILL | USTRATIONS | |
| Co | ver: top front S façade of the house; facing N. Bottom Building 2 the byre facing NE | |
| | s 1 Location plan (Contains Ordnance Survey data © Crown copyright and database riç | |
| Illus | s 2 Plan of croft including first floor annotated with numbers used in this surveys 3 Elevations of croft including first floor annotated with numbers used in this surveys 4 House from the N with extension Room 11; facing S | 6 |
| Illus | s 5 W gable of house; facing Es 6 Room 1 W wall alcove F3 (left), fireplace F2 (centre) window W12 (right); facing W. | 7 |
| Illus | s 7 Building 2 S wall with D5; facing N | 8 |
| | s 8 Building 2 concrete floor (grepe); facing E | |
| Illus | s 9 Phase plans 10 First Edition Ordnance Survey map showing croft | 9 10 |
| | s 11 Second Edition Ordnance Survey map showing croft. | |
| Illus | s 12 Camera points used in this survey | .11 |

SUMMARY

A Level 1 standing building survey was carried out on 23 September 2020. The croft is probably early 19th-century in date and has been extended over at least 4 phases up to the mid 20th century. One of the family who grew up in the croft detailed the uses of the buildings and rooms for housing stock and described a large family growing up in the house. It is recommended that no further archaeological work is required during the current planning application.

1 INTRODUCTION

- 1.1 The site (Illus 1) is located on the NE side of the A98 at Netherbrae. It is centred on NGR NJ7903159865, at 105-110m OD (Illus 1) and in the parish of King Edward.
- 1.2 The work was commissioned by Daniel Cumming, Caledonia Homes for Davie and Scott McIntosh. An Aberdeenshire council planning application APP/2020/1326 requires this standing building survey.
- 1.3 All the archaeological work was carried out in the context of Scottish Planning Policy (SPP) Planning Advice Note (PAN 2/2011) and Historic Environment Policy Scotland Statement (HEPS), which state that archaeological remains should be regarded as part of the environment to be protected and managed.



Illus 1 Location plan (Contains Ordnance Survey data © Crown copyright and database right 2020)

2 BACKGROUND

Netherhills Croft (HER NJ75NE0070) is a W-E rectangular building with associated garden to the S on the First Edition OS map (Illus 10) and by the Second Edition (Illus 11) is in it's current format of a house with narrower extension to the E and a small separate bothy to the N. There is a small extension on the N side of the cottage but this has been rebuilt since the 2nd Edition OS date.

One of the current owners David Gordon McIntosh grew up in the house and spoke to the current author. His grandfather Gordon Bowie McIntosh purchased the croft in the early 1950s. David grew up with another 5 children in the croft which did not have running water until c2010. There was a well to the N at the edge of the field and the family carried water from there. There was a chemical toilet in the barn (Room 9). Building 2 was called the byre and housed cows and calves. He remembers there was very deep snow one winter and they had to dig a trench through the snow from the house to the byre to feed the animals. His aunt lived in the house until c2018; David put the internal bathroom in c2010 (Room 3) by dividing a previous bedroom. Room 2 was always a bedroom in his memory because the family was so large and Room 1 was the living room. Room 11 was added c1970 as the kitchen. David remembers as a child leaning on the exterior wall next to the 'lum' on the W gable of the house warming himself; he agreed to be photographed replicating this action for the archive.

3 THE LEVEL 1 STANDING BUILDING SURVEY

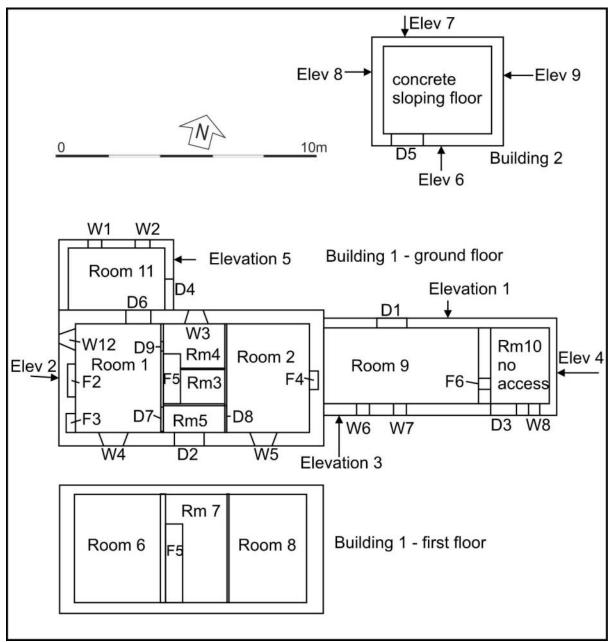
A Level 1 standing building survey was carried out on 23 September 2020. All plans and elevations were hand measured and drawn (Illus 2,3) and a full photographic survey carried out. The interior of Room 10 was not accessible, but the rest of the building was recorded; there was limited access to the attic Rooms 6 and 8 as the floors are of poor quality.

Building 1 is a two-storey house (Illus 4, 5) with two room barn added to the E. The house has 2 main reception rooms: Room 1 the living room has windows on the W wall (W12) and S wall (W4) fireplace (F2) on the W wall and alcove (F3) (Illus 6). The back door on the N wall D6 leads into a concrete block kitchen extension, Room 11 which replaced a small extension (seen on the 2nd Edition map Illus 11).

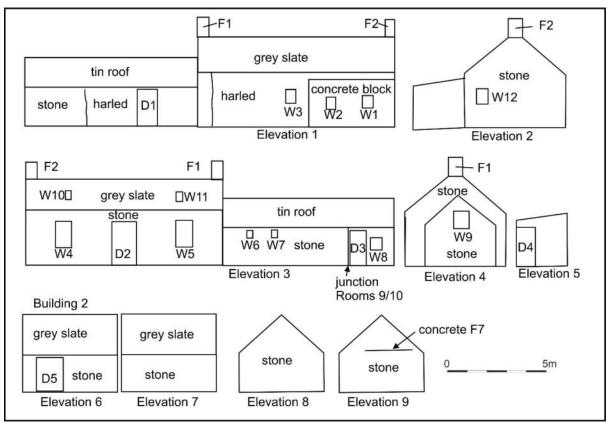
Room 2 was a bedroom and has a small fireplace on the E wall (F4) and window on the S wall (W5). Rooms 3 and 4 are now a small box room and bathroom which were divided c2010 but this room was originally a bedroom. The front door on the S façade D2 is off corridor Room 5 and there is a steep set of stairs to the first floor from this corridor. The first floor consists of two bedrooms with rooflights on the S side of the house (W10, W11). There is wallpaper over many of these rooms and so not possible to determine if there were fireplaces on the first floor.

Room 9 was added prior to the 2nd Edition OS map and is slightly narrower than the house measuring 6.4m long and 4m wide. It has red sandstone quoins on the E gable, door on the N wall and two small windows on the S wall. There is an aperture on the interior E wall 0.5x0.5m in size (F6; Illus 2). Room 10 was added on also prior to the 2nd Edition OS map and this room was not accessible so it was not possible to see F6 from the E side. It may have been for ventilation. Room 10 has a door and a window on the S wall and was used by Mr McIntosh's family for housing cattle when the byre was fully occuied.

Building 2 is a byre (Illus 7) 5x4.3m in size with a door on the S wall (D5). It was used to house cattle and has a sloping concrete floor and drain (called in Aberdeenshire a grepe; Illus 8). There have been several other temporary buildings (demolished prior to this survey) around the byre. There is a concrete base immediately to the W and a concrete scar (F7) on the E gable where a building has been removed.



Illus 2 Plan of croft including first floor annotated with numbers used in this survey



Illus 3 Elevations of croft including first floor annotated with numbers used in this survey



Illus 4 House from the N with extension Room 11; facing S



Illus 5 W gable of house; facing E



Illus 6 Room 1 W wall alcove F3 (left), fireplace F2 (centre) window W12 (right); facing W



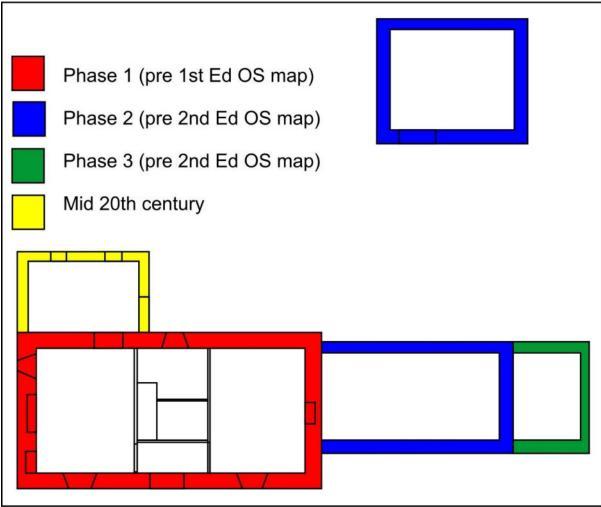
Illus 7 Building 2 S wall with D5; facing N



Illus 8 Building 2 concrete floor (grepe); facing E

4 CONCLUSIONS AND RECOMMENDATIONS

A Level 1 standing building survey was carried out on 23 September 2020. The croft is probably early 19th-century in date and has been extended over at least 4 phases (Illus 9) up to the mid 20th century. One of the family who grew up in the croft detailed the uses of the buildings and rooms for housing stock and described a large family packed into the house. It is recommended that no further archaeological work is required during the current planning application.



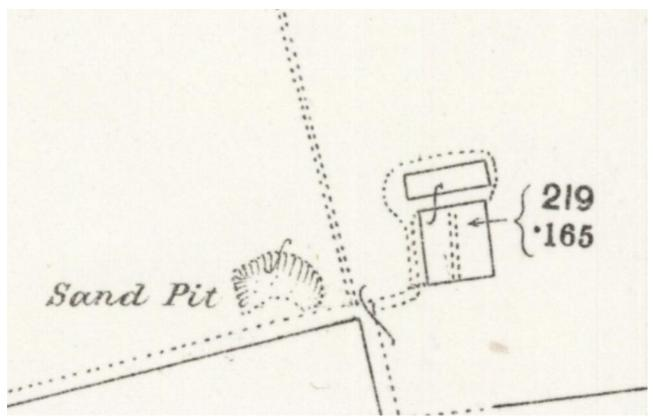
Illus 9 Phase plan

5 ACKNOWLEDGEMENTS

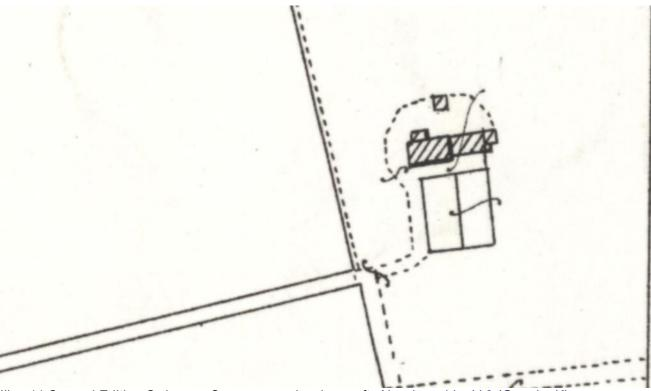
Thanks to Daniel Cumming, Caledonia Homes for commissioning this project on behalf of Davie and Scott McIntosh and to Claire Herbert, Aberdeenshire Council Archaeology Service for her advice during the work.

Cameron Archaeology
45 View Terrace
Aberdeen
AB25 2RS
01224 643020
07581 181057
cameronarch@btinternet.com
www.cameronarchaeology.com
Company registration no 372223 (Scotland)

APPENDIX 1 MAPS

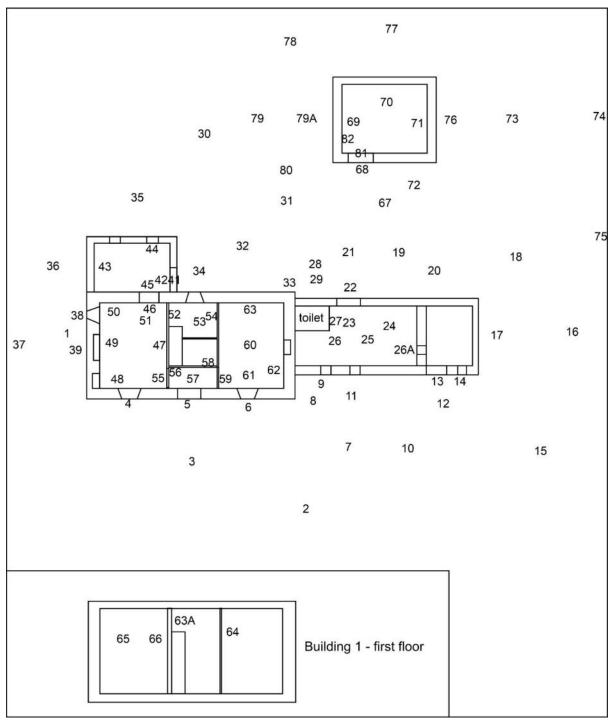


Illus 10 First Edition Ordnance Survey map showing croft. Aberdeenshire V.8 (Combined) Survey date: 1868 to 1870 Publication date: 1892 (copyright National Library of Scotland)



Illus 11 Second Edition Ordnance Survey map showing croft. Aberdeenshire V.8 (Gamrie; King Edward) Publication date: 1902 Revised: 1901 (copyright National Library of Scotland)

APPENDIX 2 PHOTOGRAPHS




Illus 12 Camera points used in this survey


| Photo no | Description | Camera point | Facing |
|-------------|---|--------------|--------|
| 4305 | Davie McIntosh who grew up in the house reminiscing about warming his hands on the exterior wall of the lum | 1 | E |
| 4306 | Farmhouse (left) and barn (right) | 2 | N |
| 4307 | Farmhouse front S façade | 3 | N |
| 4308 | W4 | 4 | N |

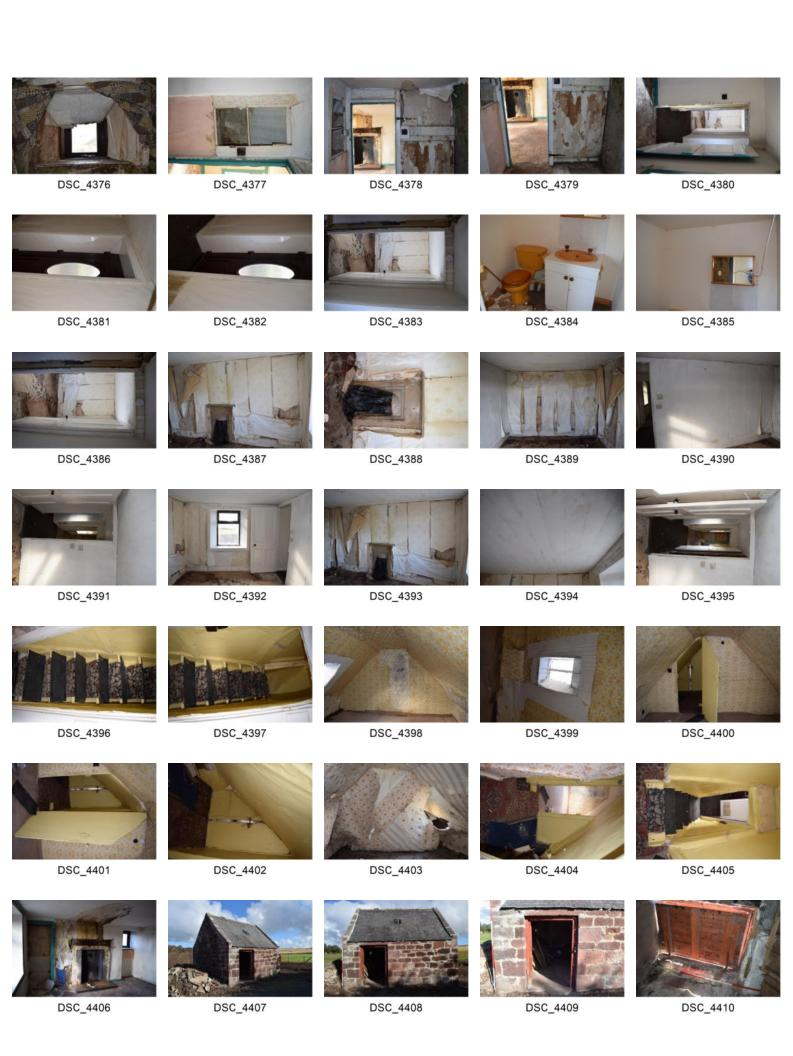
| 4309 | D2 | 5 | N |
|---------|--|-----|-----|
| 4310 | W5 | 6 | N |
| 4311 | Farmhouse (left) and barn (right) | 7 | NW |
| 4312 | Barn attached to farmhouse | 8 | WNW |
| 4313 | Barn attached to farmhouse | 9 | WNW |
| 4314 | Barn S façade | 10 | N |
| 4315 | W6 (left) W7 (right) | 11 | N |
| 4316 | Sandstone at junction of Rooms 9 and 10 (centre), D3, W8 | 12 | N |
| 4317 | D3 | 13 | N |
| 4317 | W8 | 14 | N |
| 4319 | Croft from SE | 15 | NW |
| 4319 | Room 10 E gable | 16 | W |
| 4321 | W9 | 17 | W |
| | croft from NE | | |
| 4322 | | 18 | SW |
| 4323 | Barn N façade | 19 | S |
| 4324 | Barn N wall Room 10 | 20 | S |
| 4325 | Room 9 N wall D1 | 21 | S |
| 4326 | D1 | 22 | S |
| 4328 | D1 | 23 | N |
| 4329 | Room 9 N wall D1 (left) | 24 | N |
| 4330 | roof above | 24 | N – |
| 4331-2 | Room 9 E wall | 25 | E |
| 4333 | F6 blocked aperture | 26A | E |
| 4334 | Room 9 S wall | 24 | S |
| 4335 | Room 9 S wall | 23 | S |
| 4336 | Room 9 S wall W7 (left) W6 (right) | 26 | S |
| 4337-8 | Room 9 W wall with chemical toilet (right) | 26 | W |
| 4339 | Room 9 W wall with chemical toilet (right) | 24 | W |
| 4340 | Chemical toilet | 27 | W |
| 4341 | Room 9 N wall D1 (right) | 26 | N |
| 4342 | Room 9 stone and concrete floor | 23 | W |
| 4343-44 | Room 9 stone and concrete floor | 27 | W |
| 4345 | Room 9 N wall D1 (left), cottage N wall (right) | 28 | S |
| 4346 | Junction barn (left) with house (right) | 29 | SW |
| 4347 | House (right) barn (left) | 32 | SE |
| 4348 | House (right) barn (left) | 31 | S |
| 4349 | House with Room 11 blockwork extension | 30 | S |
| 4350 | House N wall | 32 | S |
| 4351 | Red sandstone quoins NE corner of house | 33 | S |
| 4352 | W3 | 34 | S |
| 4353 | Room 11 E wall D4 | 32 | W |
| 4354 | Room 11 N wall W1, W2 | 35 | S |
| 4355 | Room 11 W wall | 36 | E |
| 4356 | House W gable with W12 and chimney F2 | 37 | E |
| 4357 | W12 | 38 | E |
| 4358 | Patched chimney | 39 | Е |


| 4359-60 | Chimney F2 | 39 | E |
|---------|---|----|------|
| 4361 | Cottage from SW | 40 | NE |
| 4362 | Room 11 | 41 | W |
| | | | |
| 4363 | Room 11 W wall | 42 | W |
| 4364 | Room 11 N wall W1, W2 | 42 | NW _ |
| 4365 | Room 11 E wall | 43 | E |
| 4366 | Room 11 S wall D6 (left) | 44 | SW |
| 4367 | D6 | 45 | S |
| 4368 | Room 1 S wall W4 alcove F3 (right) | 46 | SSW |
| | Room 1 W wall alcove F3 (left) fireplace F2 (centre) window W12 | | |
| 4369 | (right) | 47 | W |
| 4370 | Room 1 F3 | 48 | W |
| 4371 | Room 1 F2 | 49 | W |
| 4372 | Room 1 W12 | 50 | W |
| 4373 | Room 1 N wall D6 (right) | 48 | N |
| 4374 | Room 1 E wall D9 | 50 | E |
| 4375 | Room 4 divided c2010 to form inside bathroom | 52 | E |
| 4376 | Room 4 N wall W3 | 53 | N |
| 4377 | Room 4 alcove under stair | 52 | S |
| 4378-79 | Room 4 W wall | 54 | W |
| 4380 | D7 through to hallway Room 5 | 55 | Е |
| 4381-2 | D2 | 56 | SE |
| 4383 | D8 into Room 2 | 57 | Е |
| 4384-5 | Room 5 bathroom built c2010 | 58 | NNW |
| 4386 | D7 through to hallway Room 5 | 55 | Е |
| 4387 | Room 5 E wall fireplace F4 | 59 | NE |
| 4388 | Room 5 F4 | 60 | E |
| 4389 | Room 5 N wall | 61 | N |
| 4390 | Room 5 W wall | 62 | WNW |
| 4391 | Room 5 W wall | 62 | W |
| 4392 | Room 5 S wall W5 | 63 | S |
| 4393 | Room 5 E wall fireplace F4 | 59 | NE |
| 4394 | Room 5 wood board ceiling | 59 | E |
| 4395 | Corridor Room 5 | 59 | W |
| 4396-7 | Steep stair F5 | 56 | N |
| 4398 | Room 6 | 66 | W |
| 4398 | | 65 | S |
| | Room 6 Skylight W10 | | |
| 4400-1 | Room 6 E wall | 65 | E |
| 4402 | Room 7 | 63 | E |
| 4403 | Room 8 | 64 | E |
| 4404 | Room 7 | 64 | W |
| 4405 | Stair F5 | 63 | S |
| 4406 | Room 1 W wall alcove F3 (left) fireplace F2 (centre) window W12 (right) | 55 | NW |
| 4407 | Building 2 the byre | 31 | NE |
| 4408 | Building 2 S wall D5 | 67 | N |
| 4409 | Building 2 D5 | 68 | N |

| 4410 | Building 2 D5 | 69 | S |
|---------|---------------------------|-----|-----|
| 4411-12 | Building 2 S wall D5 | 70 | S |
| 4413-14 | Building 2 E wall | 69 | E |
| 4415-16 | Building 2 N wall | 69 | N |
| 4417-18 | Building 2 W wall | 71 | W |
| 4419 | Building 2 S wall D5 | 72 | N |
| 4420 | Building 2 E gable | 73 | W |
| 4421 | Croft from E | 74 | WSW |
| 4422 | Croft from E | 75 | W |
| 4423 | Building 2 E gable | 76 | W |
| 4424 | Building 2 N wall | 77 | S |
| 4425 | Building 2 | 78 | SE |
| 4426 | Building 2 W gable | 79 | E |
| 4427-8 | Building 2 W gable | 79A | E |
| 4429 | Building 2 | 80 | ENE |
| 4430 | Building 2 concrete floor | 81 | N |
| 4431 | Building 2 concrete floor | 82 | Е |
| 4432 | Croft from N | 78 | S |
| 4433 | Croft from N | 30 | S |
| 4434 | Croft from N | 35 | S |
| 4435 | Croft from N | 31 | S |
| 4436 | Croft from N | 67 | S |
| 4437-8 | House from NE | 68 | SW |









DSC_4438

DSC_4436

DSC_4437