LAKESIDE SCHOOL, CHANDLERS FORD, HAMPSHIRE

AN ARCHAEOLOGICAL WATCHING BRIEF REPORT




LOCAL PLANNING AUTHORITY: EASTLEIGH BOROUGH COUNCIL

PCA REPORT NO: R13789

SITE CODE: LCFH17

DECEMBER 2019



PRE-CONSTRUCT ARCHAEOLOGY

LAKESIDE SCHOOL, CHANDLERS FORD, HAMPSHIRE: AN ARCHAEOLOGICAL WATCHING BRIEF

Local Planning Authority: Eastleigh Borough Council

Planning Reference: CS/17/80763

Site Code: LCFH 17

Central NGR: SU 44641 21698

Commissioning Client: Hampshire County Council

Written/Researched by: Gareth Howland BSc, PCA Ltd (Winchester)

Project Manager: Paul McCulloch BA (MlfA), PCA Ltd (Winchester)

Contractor: Pre-Construct Archaeology Ltd (Winchester)

5 Red Deer Court

Elm Road Winchester Hampshire SO22 5LX

Tel: 01962 849 549

E-mail: pmcculloch@pre-construct.com

Web: <u>www.pre-construct.com</u>

© Pre-Construct Archaeology Limited August 2019

© The material contained herein is and remains the sole property of Pre-Construct Archaeology Limited and is not for publication to third parties without prior consent. Whilst every effort has been made to provide detailed and accurate information, Pre-Construct Archaeology Limited cannot be held responsible for errors or inaccuracies herein contained.

DOCUMENT VERIFICATION

Site Name: Lakeside School, Chandlers Ford, Hampshire

Type of project: Archaeological Watching Brief

Report: R13789

Quality Control

Pre-Construct Archaeology Limited Project Code		K5163
	Name & Title	Date
Written by:	G. Howland	19/12/2019
Graphics by:	H. Baxter	09/08/2019
Graphics checked:	M Roughley	09/08/2019
Project Manager:	P. McCulloch, Regional Manager	19/12/2019

Revision No.	Checked	Approved	Date

CONTENTS

1	Abstract	4
2	Introduction	5
	Aim	
	Results	
5	Archive Preparation and Deposition	8
6	Acknowlendgements	9
Арр	endix 1: Photographs	.10
Арр	endix 2: OASIS Record	11

LIST OF FIGURES

Figure 1: Site Location Figure 2: Detailed Site Location

1 ABSTRACT

Pre-Construct Archaeology Ltd was appointed by Hampshire County Council to undertake an archaeological watching brief during groundworks at Lakeside School, Chandlers Ford, Hampshire. The watching brief was carried out on a visit on the 15th August 2017.

The ground investigations revealed a general deposition sequence for the Site, no significant archaeological remains were encountered during the course of the watching brief.

2 INTRODUCTION

2.1 Project Background

- 2.1.1 Pre-Construct Archaeology Ltd was appointed by Hampshire County Council (HHC) to undertake an archaeological watching brief, at Lakeside School, Chandlers Ford, Hampshire, hereafter 'the site' (**Figure 1 and 2**). The site is the subject of a proposed development comprising the construction of 1 modular classroom and other related works.
- 2.1.2 The archaeological watching brief and subsequent reporting are being undertaken on advice from Neil Adam, Senior Archaeologist for HCC and reflect the potential of the site to contain archaeological resources that may be put at risk by the development.
- 2.1.3 This document provides a report on the results of the Watching Brief, carried out on the 15th of August 2017 and has been prepared in accordance with the Chartered Institute for Archaeologists standard and guidance for archaeological watching briefs (ClfA 2014) and Management of Research Projects in the Historic Environment (Historic England, 2015).

2.2 Location, Topography and Geology

- 2.2.1 The site (**Figure** 2) is located on the northeast edge of Chandlers Ford, a civil parish in the Borough of Eastleigh, Hampshire and is comprised of Lakeside School, including buildings and playing fields, which cover an area of approximately 3 hectares. It is bounded by Winchester Road to the west, Thornden School to the north and north east and residential housing to the south east and south.
- 2.2.2 The Site is relatively flat with an approximate height above the Ordnance Datum (aOD) of 51m.
- 2.2.3 The British Geological Survey records the bedrock geology as consisting of London Clay formation, with no superficial deposits mapped for the site area.

2.3 Archaeological and Historical Background

2.3.1 The site lies approximately 25m south east of the projected line of a Roman road. With a high chance of contemporary activity in the vicinity (pers comm. Adam, 2017).

3 AIM

3.1 Archaeological Watching brief

- 3.1.1 The aim of the archaeological watching brief was to monitor groundworks for the proposed building and investigate and record archaeological resources that are identified, taking account of the date, nature, extent, bio-archaeological and palaeo-environmental potential of the resources and the research aims and questions that have been identified.
- 3.1.2 The aim of this report is to provide an account of the watching brief and any observations that were made. The report is intended to satisfy the Planning Authority that the watching brief was carried out in accordance with the relevant planning condition.

4 RESULTS

4.1 Introduction

4.1.1 The following presents a summary of the watching brief results based upon the Site archive, which comprises a Site diary, written and sketched records and digital photographs. Photographs of the Site are provided in **Appendix 1** and an OASIS report is provided in **Appendix 2**. The Site archive is held at PCA's Winchester office under the Site code **LCFH17** and will in due course be deposited with the Hampshire Cultural Trust.

4.2 Methodology

- 4.2.1 The archaeological watching brief was undertaken following the Standard Best Practice in accordance with the Chartered Institute for Archaeologists standard and guidance for an archaeological watching brief (CIfA 2014).
- 4.2.2 The watching brief took place on the 15th of August 2017. The monitored works included 20 foundation pits arranged across the site dug to 1m below ground level (BGL).

4.3 Summary of Deposition Sequence

- 4.3.1 A single deposition sequence was observed during the course of the watching brief. The earliest deposit seen was a layer of brownish yellow clay natural, at depths between 0.17-0.37m BGL, overlying this was a layer of topsoil, the modern ground surface.
- 4.3.2 A clear horizon was observed between to the topsoil and natural clay, suggesting that the site has been previously levelled.

4.4 Archaeological Features

4.4.1 No significant archaeological features or artefacts were uncovered during the course of the watching brief.

4.5 Conclusion

4.5.1 The ground investigations revealed a general sequence for the Site, with no significant archaeological features, deposits, artefacts or ecofacts, observed during the course of the watching brief. However, a clear horizon was observed between to the topsoil and natural, suggesting that the site has been previously levelled.

5 ARCHIVE PREPARATION AND DEPOSITION

5.1 The Site Archive

5.1.1 The Site archive, to include all project records and cultural material produced by the project, is to be prepared in accordance with Guidelines for the Preparation of Excavation Archives for Long-term Storage (UKIC 1990). On completion of the project Pre-Construct Archaeology Ltd will arrange for the archive to be deposited in a designated museum or repository. Any alternative arrangements will be agreed with the County Archaeological Officer and the Local Planning Authority.

5.2 Copyright

- 5.2.1 The full copyright of the written/illustrative archive relating to the site will be retained by Pre-Construct Archaeology Ltd under the Copyright, Designs and Patents Act 1988 with all rights reserved. Hampshire County Council, however, will be granted an exclusive licence for the use of the archive for educational purposes, including academic research, providing that such use shall be non-profitmaking, and conforms to the Copyright and Related Rights regulations 2003. Further distribution and uses of the report either in its entirety or part thereof in paper or electronic form is prohibited without the prior consent of Pre-Construct Archaeology Ltd.
- 5.2.2 The licence extends to the use of all documents arising from this project in all matters relating directly to the project, as well as for bona fide research purposes (which includes the Hampshire County Council Archaeology and Historic Building Record).
- 5.2.3 Pre-Construct Archaeology Ltd has made every effort to ensure the accuracy of the content of this report. However, Pre-Construct Archaeology Ltd cannot accept any liability in respect of, or resulting from, errors, inaccuracies or omissions this report contains.

6 ACKNOWLENDGEMENTS

Pre-Construct Archaeology is grateful to Hampshire County Council for commissioning the watching brief and to Rollalong Ltd for their assistance on site. The watching brief was undertaken by Gareth Howland. This report was prepared by Gareth Howland. The report illustrations were prepared by Hayley Baxter and the project was managed for PCA by Paul McCulloch.

Appendix 1: Photographs



Plate 1 - Section of Foundation Pit Looking South



Plate 2 - Shot of Site Looking North West

Appendix 2: OASIS Record

OASIS ID: preconst1-362234

Project details

Project name Lakeside School, Chandlers Ford

Short description of Pre-Construct Archaeology Ltd was appointed by Hampshire County

the project Council to undertake an archaeological watching brief during ground works

at Lakeside School, Chandlers Ford, Hampshire. This report concerns the results of the watching brief, which comprised of monitoring of groundworks across the site on the 15th of August 2017. The ground investigations

revealed a general deposition sequence for the Site, no significant

archaeological remains were encountered during the course of the

watching brief.

Project dates Start: 15-08-2017 End: 15-08-2017

Previous/future Not kn

work

Not known / Not known

Any associated CS/17/80763 - Planning Application No.

project codes

Any associated LCFH 17 - Sitecode

project reference

codes

Type of project Field evaluation

Site status None

Current Land use Community Service 1 - Community Buildings

Monument type NONE None

Significant Finds NONE None

Project location

Country England

Site location HAMPSHIRE EASTLEIGH EASTLEIGH Lakeside School, Chandlers Ford

Postcode SO53 2DW

Study area 0 Square metres

Site coordinates SU 44641 21698 50.992403898087 -1.363852940667 50 59 32 N 001 21

49 W Point

Project creators

Name of PCA Winchester

Organisation

Project brief Hampshire County Council

originator

Project design PCA Winchester

originator

Project Paul McCulloch

director/manager

Project supervisor Gareth Howland

Type of Developer

sponsor/funding

body

Name of Hampshire County Council

sponsor/funding

body

Project archives

Physical Archive No

Exists?

Digital Archive Hampshire Cultural Trust

recipient

Digital Contents "none"

Digital Media "Database", "GIS", "Images raster / digital photography", "Text"

available

Paper Archive Hampshire Cultural Trust

recipient

Paper Contents "none"

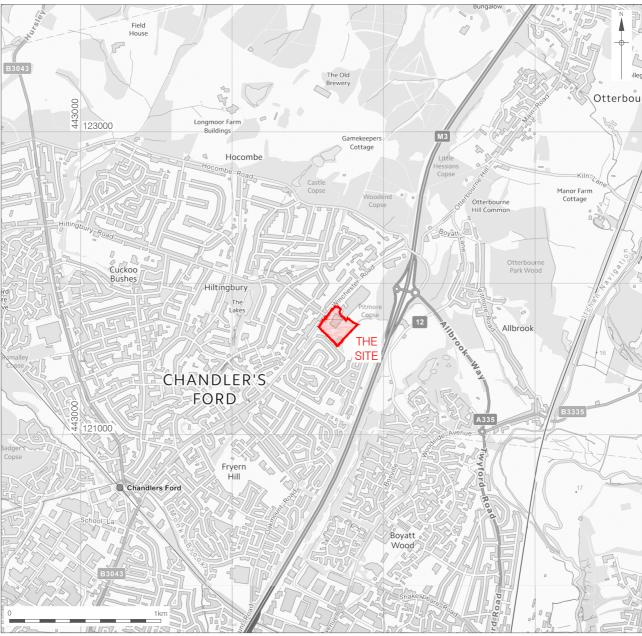
Paper Media "Diary", "Notebook - Excavation', 'Research', 'General Notes", "Photograph"

available

Entered by Gareth Howland (gareth.hatt@googlemail.com)

Entered on 5 August 2019





Contains Ordnance Survey data © Crown copyright and database right 2017 © Pre-Construct Archaeology Ltd 2017 25/10/17 HB

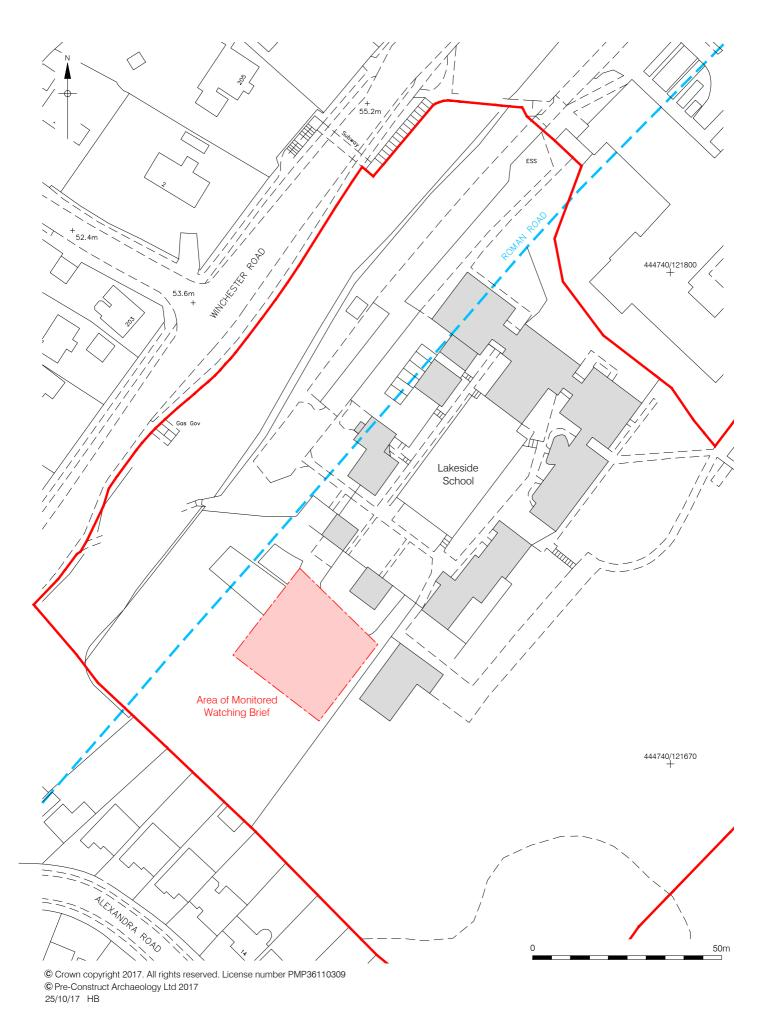


Figure 2 Detailed Site Location 1:1,000 at A4

PCA

PCA CAMBRIDGE

THE GRANARY, RECTORY FARM BREWERY ROAD, PAMPISFORD CAMBRIDGESHIRE CB22 3EN t: 01223 845 522

e: cambridge@pre-construct.com

PCA DURHAM

THE ROPE WORKS, BROADWOOD VIEW
CHESTER-LE-STREET
DURHAM DH3 3AF
t: 0191 377 1111

e: durham@pre-construct.com

PCA LONDON

UNIT 54, BROCKLEY CROSS BUSINESS CENTRE
96 ENDWELL ROAD, BROCKLEY
LONDON SE4 2PD
t: 020 7732 3925

e: london@pre-construct.com

PCA NEWARK

OFFICE 8, ROEWOOD COURTYARD
WINKBURN, NEWARK
NOTTINGHAMSHIRE NG22 8PG
t: 01636 370 410

e: newark@pre-construct.com

PCA NORWICH

QUARRY WORKS, DEREHAM ROAD
HONINGHAM
NORWICH NR9 5AP
T: 01603 863 108

e: norwich@pre-construct.com

PCA WARWICK

UNIT 9, THE MILL, MILL LANE LITTLE SHREWLEY, WARWICK WARWICKSHIRE CV35 7HN t: 01926 485 490

e: warwick@pre-construct.com

PCA WINCHESTER

5 RED DEER COURT, ELM ROAD
WINCHESTER
HAMPSHIRE SO22 5LX
t: 01962 857 330
e: winchester@pre-construct.com



