# Area adjacent St. Mary's Church Dover Castle Kent

Archaeological Watching Brief Report

Project Code: SMDC-WB-13 Planning Ref: n/a NGR: 632622 141836 Report No: 2013/171 Archive No: 3325

December 2013

#### **Document Record**

This report has been issued and amended as follows:

Version	Prepared by	Position	Date	Approved by
01	Keith Parfitt	Field Officer	December 2013	P.Bennett (Director)

Conditions of Release

This document has been prepared for the titled project, or named part thereof, and should not be relied on or used for any other project without an independent check being carried out as to its suitability and prior written authority of Canterbury Archaeological Trust Ltd being obtained. Canterbury Archaeological Trust Ltd accepts no responsibility or liability for this document to any party other than the person by whom it was commissioned. This document has been produced for the purpose of assessment and evaluation only. To the extent that this report is based on information supplied by other parties, Canterbury Archaeological Trust Ltd accepts no liability for any loss or damage suffered by the client, whether contractual or otherwise, stemming from any conclusions based on data supplied by parties other than Canterbury Archaeological Trust Ltd in preparing this report. This report must not be altered, truncated, précised or added to except by way of addendum and/or errata authorized and executed by Canterbury Archaeological Trust Ltd.

All rights including translation, reserved. No part of this publication may be reproduced, stored in a retrieval system, or transmitted in any form or by any means electronic, mechanical, photocopying, recording or otherwise without the prior written permission of Canterbury Archaeological Trust Limited

©Canterbury Archaeological Trust Limited 92a Broad Street · Canterbury · Kent· CT1 2LU Tel +44 (0)1227 462062 · Fax +44 (0)1227 784724 · email: admin@canterburytrust.co.uk www.canterburytrust.co.uk



## Area adjacent St Mary's Church, Dover Castle –

### SITE REPORT SHEET

COUNTY: Kent TOWN/PARISH: I	Jover	DATE: 16/12/13			
RECORDING BODY: Canterbury Archa	Individual: K. Parfitt				
SITE NAME: Area adjacent to St Mary i	CAT Archive Number: 3325				
Dover Castle, Kent (Frontispiece, Figs 1-	CATT Attenive Authority 5525				
CAT SITE CODE: SMDC-WB-13	(part of) Scheduled Ancient Monument No. 30281				
NGR: 632622 141836 to 632635 141834	· ELE	EVATION: c. 111m. OD			
TOPOGRAPHY: Area of level ground,	NAT	NATURAL:			
within Horseshoe earthwork, immediatel of St Mary's Church (Frontispiece, Fig. 1	• IInn	N Upper chalk (presumed; not exposed)			
FORMER LAND-USE:	FUTURI	E LAND-USE:			
Tarmac roadway (Frontispiece)	As previously; section of water main				
	replaced. Tarmac replaced				
LAND-OWNER: English Heritage	TENANT: X				
<ul> <li>TYPE OF EXCAVATION: Hand excavation of tarmac roadway and re-excavation of a backfilled service trench (F. 3) to allow replacement of a live water main (Frontispiece, Fig. 2).</li> <li>EXTENT OF EXCAVATION (Frontispiece, Fig. 2): Total length of trench dug: 13.50m Width of excavated trench: 0.40m; depth, 0.40–0.65m</li> </ul>					
NATURE OF ARCHAEOLOGICAL OBSERVATION: Close observation of all excavation work					
GENERAL SOIL SEQUENCE:					
1 Tarmac, modern roadway surface; 0.08m, over Contexts 2 and 4					
2 Light grey clay with frequent small & medium chalk lumps, flints and occasional red brick fragments; contained armoured electric cable; filling of service trench ( $\mathbf{F.3}$ )					
<b>F.3</b> Modern service trench, running E–W; live armoured electric cable in base. Up to 0.57m deep. Dug into the top of earlier water pipe trench (?1930s–1950s).					
4 Light grey gritty clay loam with moderate numbers of red brick fragments (some with cream lime mortar adhering) and natural flints; base layer for tarmac surface (1); 0.10m thick. Cut by <b>F. 3</b> , <i>over</i> Context <b>5</b>					

**5** Mixed light grey and brown clay containing frequent small and medium chalk lumps with moderate numbers of natural flint nodules. Probably represents undisturbed tail of adjacent medieval rampart bank; 0.15m (min.) thick. Cut by **F. 3**, *under* Context **4** 

#### FINDS AND NOTES:

No finds of archaeological interest were revealed. The bulk of the trench was cut along the line of an earlier service trench (**F. 3**). The filling of this (Context **2**) may be broadly dated by a discarded potato crisp packet it contained. This was priced at  $2\frac{1}{2}p$  (therefore post Feb. 1971 decimalisation).

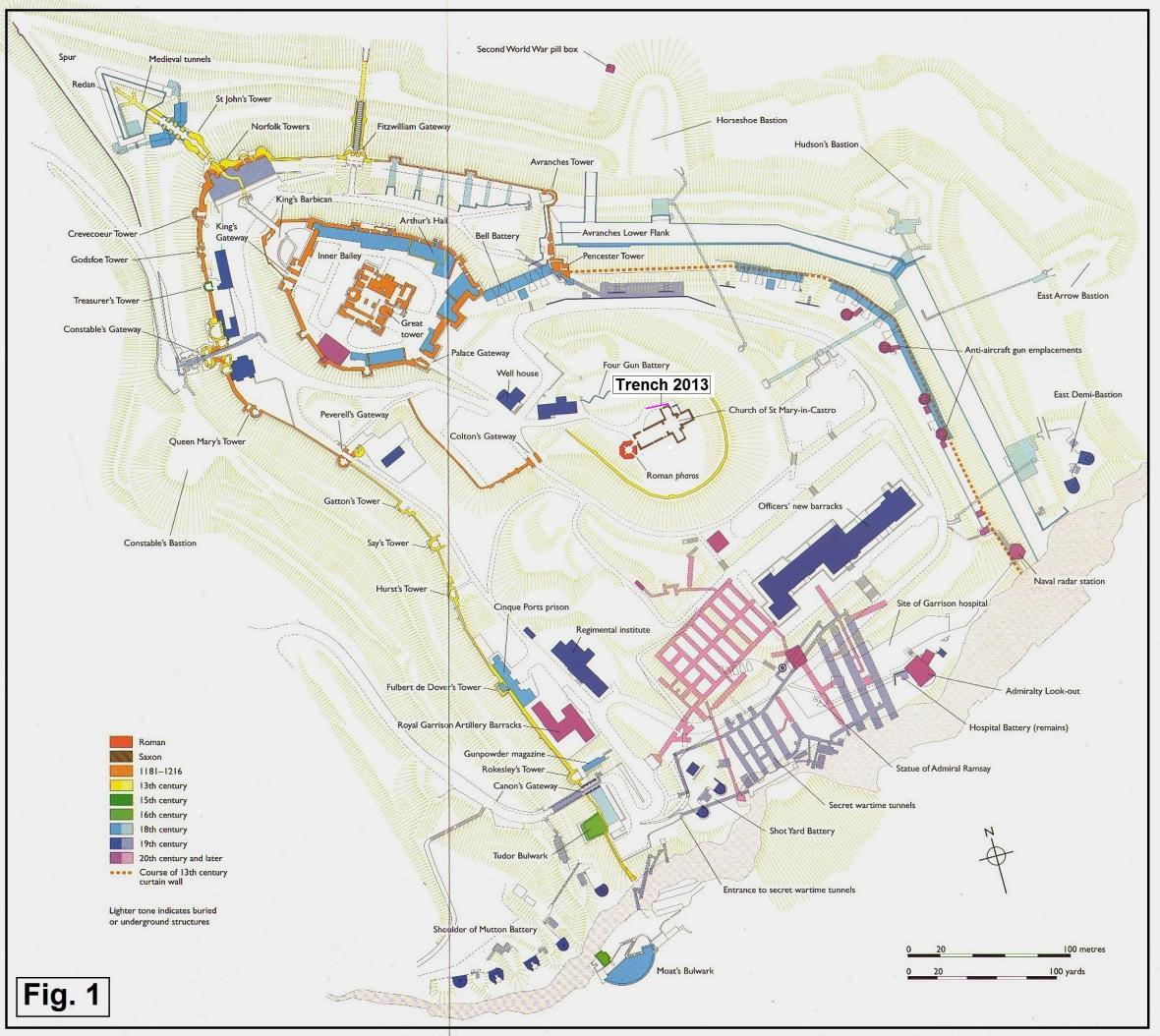
At one point, opposite the NW corner of the church's north transept, a small area of undisturbed deposits was revealed in the south side of the trench (Contexts 4 & 5). Buried at a depth of about 0.20m, the lower layer (5) appeared to represent the first significant stratified archaeological deposit and probably constituted the tail of the adjacent medieval rampart bank (Frontispiece, Fig. 2).

The general absence of any disturbed human bones within the excavations could suggest that few, if any, burials had been made outside this part of the church.

No unauthorised damage to the Scheduled Ancient Monument occurred. No further study of the recorded information is required.

FUTURE POTENTIAL OF AREA:

The St Mary's Church area remains a key location for reaching the origins of Dover Castle. Every opportunity to investigate sub-surface remains in this area should be fully taken-up.



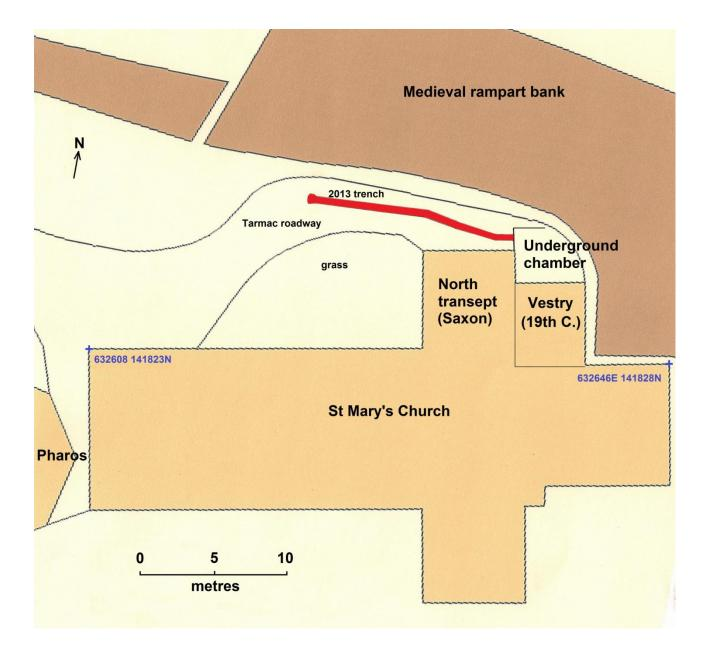


Fig. 2 Plan of St Mary's Church showing location of trench excavated in 2013




Fig. 3 Engraving of the north side of the ruined church of St Mary, made by the Buck brothers during the early eighteenth century