NY	CC HER
SNY	18544
ENY	58 64
CNY	10007
Parish	3147
Rec'd	3016/11

### LOW LANE, WESTOW.


1

1

### REPORT ON AN ARCHAEOLOGICAL WATCHING BRIEF

### OSA REPORT No: OSA11WB01

May 2011



# OSA

### ON SITE ARCHÆOLOGY LTD

25A Milton Street • York • North Yorkshire • YO10 3EP telephone • 01904 411673 • fax • 01904 414522 • mobile • 07767 385766 e-mail • onsitearchaeology@gmail.com• website • www. onsitearchaeology.co.uk © On-Site Archaeology 2011. OSA11WB01 Low Lane, Westow

,

. .

)

)

)

)

)

)

)

)

)

)

)

D

D

D

D

D

Report on an Archaeological Watching Brief

Report Summary.	×
REPORT NO:	OSA11WB01
SITE NAME:	Low Lane, Westow
COUNTY:	North Yorkshire
NATIONAL GRID REFERENCE:	SE 762 652
PLANNING REFERENCE NUMBER:	10/00691/FUL
SMR CASE NUMBER:	3147/LH/CNY100007
ON BEHALF OF:	Simon Pelly
an a	Roundhouse Building Solutions Ltd Harmire Enterprise Park Barnard Castle DL12 8EH
TEXT:	Tim Robinson
GRAPHICS:	Joe Walters
FIELDWORK:	Tim Robinson
TIMING:	Fieldwork-March 2011
	Report preparation-May 2011
ENQUIRIES TO: tel	Nick Pearson On-Site Archaeology Ltd 25A Milton Street York YO10 3EP (01904) 411673
fax	(01904) 414522
mobile	(07767) 385766
e-mail	onsitearchaeology@gmail.com
web	www.onsitearchaeology.co.uk

1

### Table of Contents.

	Abstract.	
2.0	Site Location, Topography and Land Use	3
3.0	Archaeological Background	3
4.0	Results	5
5.0	Appendix 1 ~ List of Contexts.	6
6.0	Appendix 2 ~ Archive Index	6
7.0	Appendix 4 ~ The Plates	7

### List of Figures.

Figure 1.	Site Location	NGR SE 762 653)	4
-----------	---------------	-----------------	---

## List of Plates.

Plate 1.	General	view of	xcavation area	7
----------	---------	---------	----------------	---

E

C

#### OSA11WB01 Low Lane, Westow

Report on an Archaeological Watching Brief

#### 1.0 Abstract.

An archaeological watching brief was carried out during the machine excavation of one 16m x 30m trench associated with the proposed erection of a circular agricultural livestock building to the south of Low Lane, Westow. The trench was excavated at the top of a slope in the field and involved the excavation of material that was then tipped down slope in a levelling exercise.

#### 2.0 Site Location, Topography and Land Use.

The proposed development site lies in a field to the south of Low Lane, Westow. The large field slopes steeply at the western end, with the gradient of slope easing toward the eastern end. The site of the proposed structure is at the top of the slope toward the northwest corner of the field. At the time of the visit cattle were grazing the field.

#### 3.0 Archaeological Background.

In the past aerial photographs have revealed a linear settlement of probable prehistoric/Romano-British date close to the proposed development area.

.

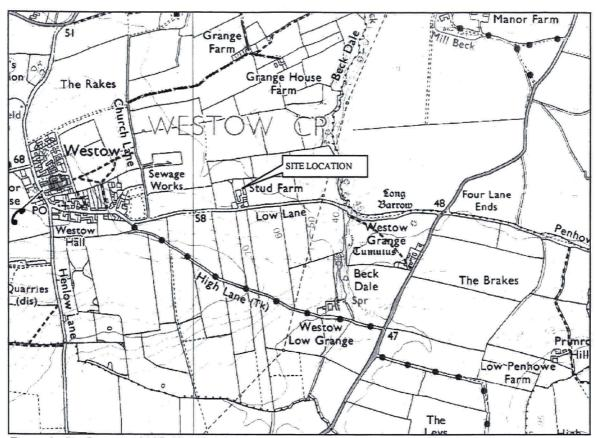


Figure 1. Site Location (NGR SE 762 653). Reproduced from the 2000 Ordnance Survey 1:25 000 maps with the permission of The Controller of Her Majesty's Stationery Office. © Crown copyright. OSA Licence No: AL 52132A0001

È

Ĩ

Ĩ

T

Û

È

<u>P</u>

V

È

B

H

(III

Ē

(III

C.W.

THE .

E

E

Œ

E

E

Œ

Œ

Œ

Œ

E

E

H

E

E

IN\_

đ.

OSA11WB01 Low Lane, Westow

61<sup>20</sup>

42

#### 4.0 Results.

The machining was carried out by a mini tracked excavator fitted with a ditching bucket. No archaeological features or remains were discovered.

Within the trench (Plate 1) natural soft yellow clayey sand (101) was exposed throughout the trench at an average depth of 0.20m below the existing ground surface. Sealing the natural was a thickness (avg 0.35m) of mid reddish brown silty loam topsoil (100).

No archaeological features or deposits were observed during the watching brief, and as such, potentially, erection of a structure within the confines of the observed trench could be undertaken without fear of damage to archaeology.

## 5.0 Appendix 1 ~ List of Contexts.

Context no.	Description	Thickness	Extent
100	Mid reddish brown silty loam topsoil	0.35	Tr.
101	Soft yellow clayey sand - natural	Un-ex	Tr.

## 6.0 Appendix 2 ~ Archive Index.

## 6.1 Drawing Register.

Dwg No	Description	Scale	Date	Initials
1	Tr 1 Plan (Sketch)	1.50	18/03/11	TPR

### 6.2 Photographic Register.

Frame	Description	Scale	Date	Initials
Film digit	tal 18/03/11			
1	Tr, east facing section.	1m	18/03/11	TPR
2	Tr, east facing section.	1m	18/03/11	TPR
3	Tr, east facing section.	1m	18/03/11	TPR
4	Tr looking south.	N/A	18/03/11	TPR
5	Working shot looking north.	N/A	18/03/11	TPR
6	Working shot looking north.	N/A	18/03/11	TPR
7	Tr looking south-east.	N/A	18/03/11	TPR
8	Tr looking south.	N/A	18/03/11	TPR
9	Tr looking south-east.	N/A	18/03/11	TPR
10	Tr looking south-east.	N/A	18/03/11	TPR
11	Working shot looking north.	N/A	18/03/11	TPR
12	Tr looking south-east.	N/A	18/03/11	TPR
13	Tr looking north.	N/A	18/03/11	TPR
14	Tr looking north-east.	N/A	18/03/11	TPR
15	Tr, east facing section.	N/A	18/03/11	TPR
16	Tr, east facing section.	1m	18/03/11	TPR

(

6

€


C

M

1

1

## 7.0 Appendix 4 ~ The Plates.



\_\_\_\_

Plate 1. General view of excavation area.