

Plate 1. General view of site. Facing east.



Plate 2.
General view of hedges 1 and 2. Facing north-west.



Plate 3. View of hedge bank 1. Facing west.




Plate 4. View of hedge bank 2. Facing south-west.



Plate 5. View of hedge bank 3. Facing east.



Plate 6. View of hedge bank 4. Facing north.



Plate 7. View of land to the south of hedge bank 3. Facing south.



Plate 8. View of wall. Facing south.




Plate 9. View of wall. Facing west.



Plate 10.
Slope to south of wall and hedge 3. Facing east.



Plate 11. View of Ellerton Bridge. Facing north.




Plate 12. View of Ellerton Bridge. Facing north.



Plate 13.
General view of the farm building. Facing east



Plate 14.
Internal view of the farm building. Facing east.




Plate 15.
North extent of farm building. Facing south-east.



Plate 16.
South extent of farm building. Facing south-east.




Plate 17.
Interior walls of farm building. Facing north-east.




Plate 18.
Interior walls of farm building. Facing north-east.