

Figure 1. Site Location.

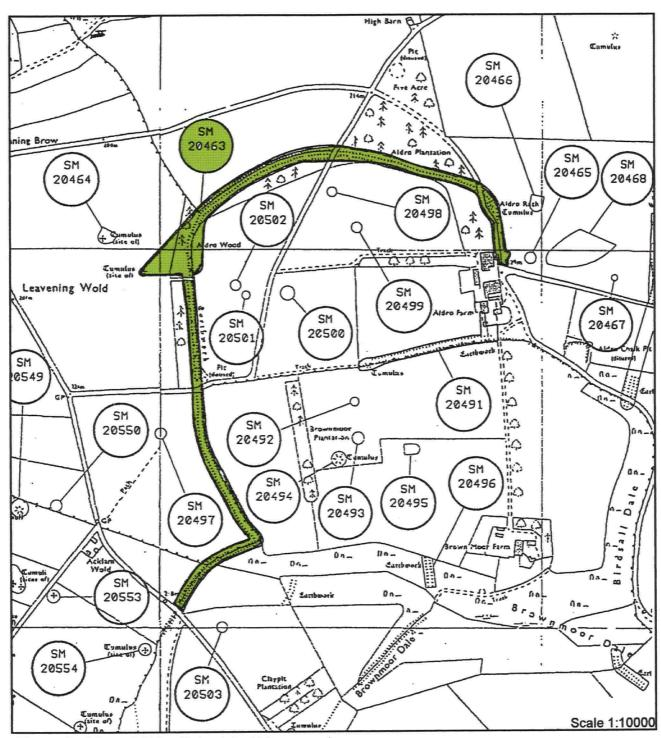


Figure 2. Map of Aldro Scheduled Monument.

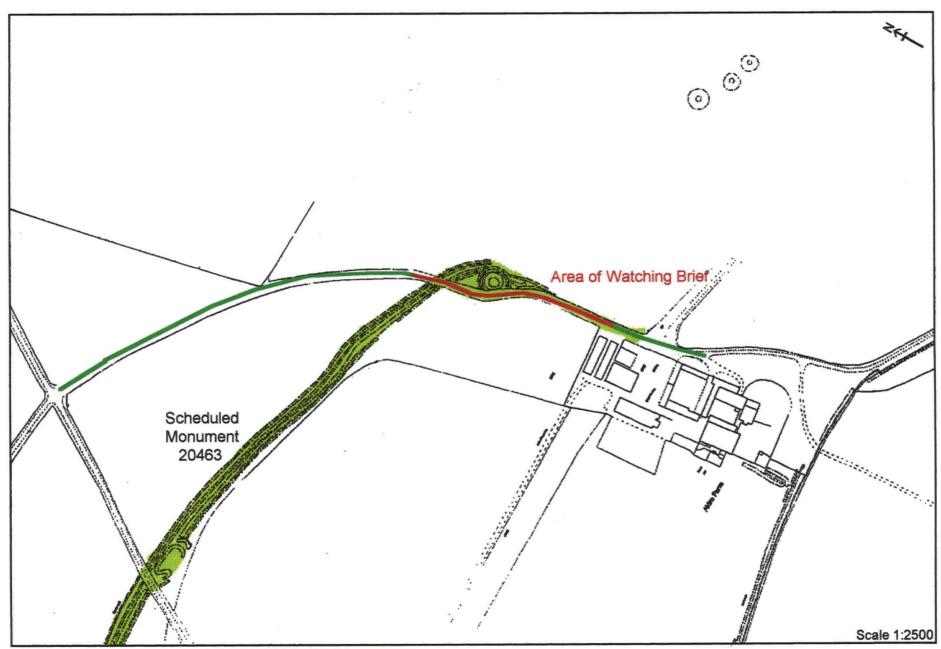


Figure 3. Location of Trench.



Plate 1. View Showing Southern End of Linear Earthwork and Road Embankment. Facing South.




Plate 2. Aldro Rath Barrow, Showing Truncation by Road. Facing North-East.



Plate 3. Aldro Rath: Northern Arm of Barrow Bank. Facing East.



Plate 4. Aldro Rath: Southern Arm of Barrow Bank. Facing East.



Plate 5. View of Infilled Earthwork Ditch. Facing North-West.



Plate 6. Section Through Northern Earthwork Bank. Facing East.