

Drawing No

BWA 020419/I/A/01

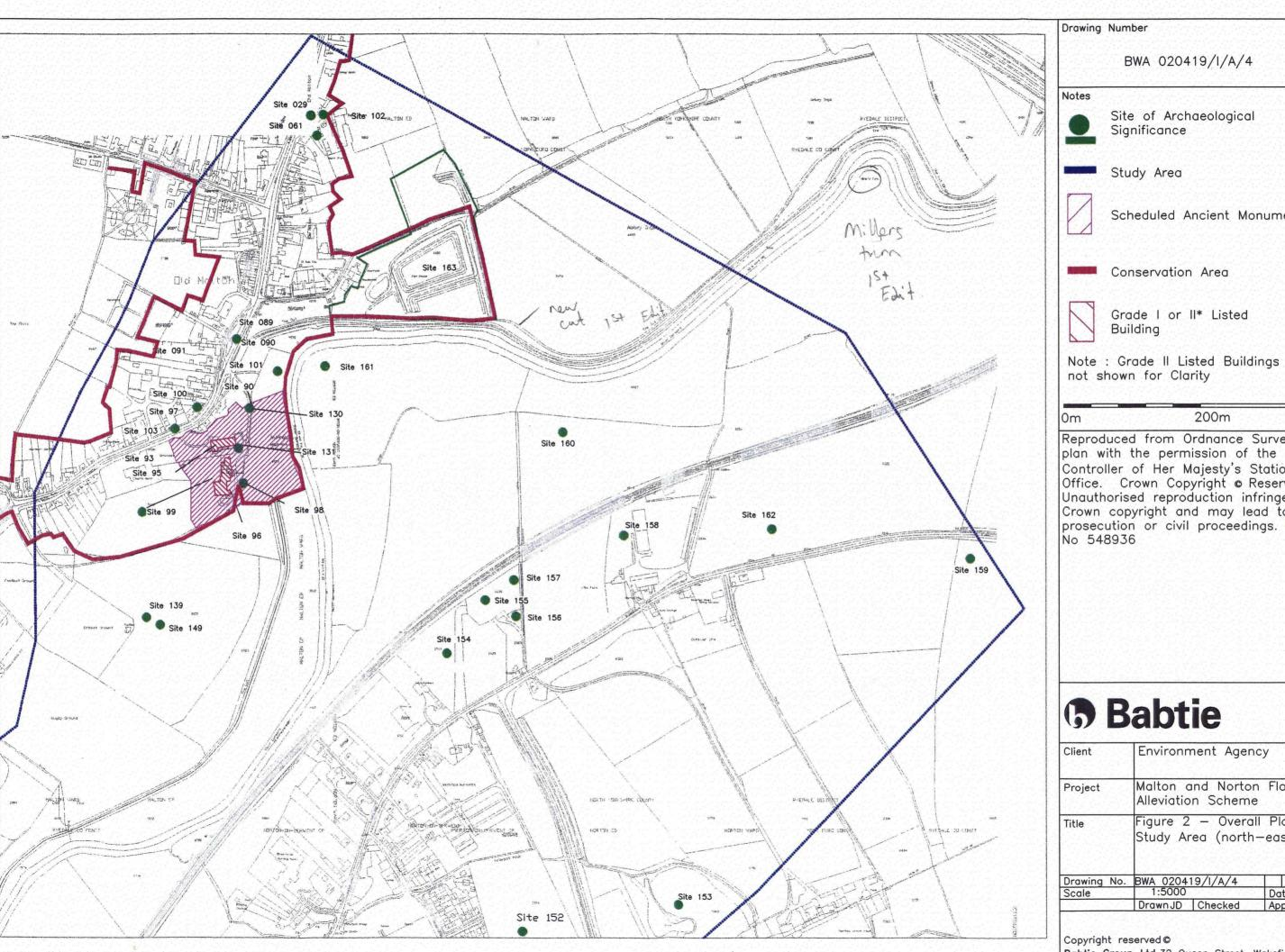
Figure 1 : General Location of Study Area



Checked

Client	Environment	Agency
Project	Malton and N Alleviation	orton Flood
Title	Figure 1 : Malton Flood Alleviation – Archaeological Study Area	
Drawing No	BWA 020419	/I/A/01
Drawing No Scale	BWA 020419 1:10000	/I/A/01 Date

© Copyright Reserved Babtie Group Ltd



BWA 020419/I/A/4

Scheduled Ancient Monument

Grade I or II* Listed



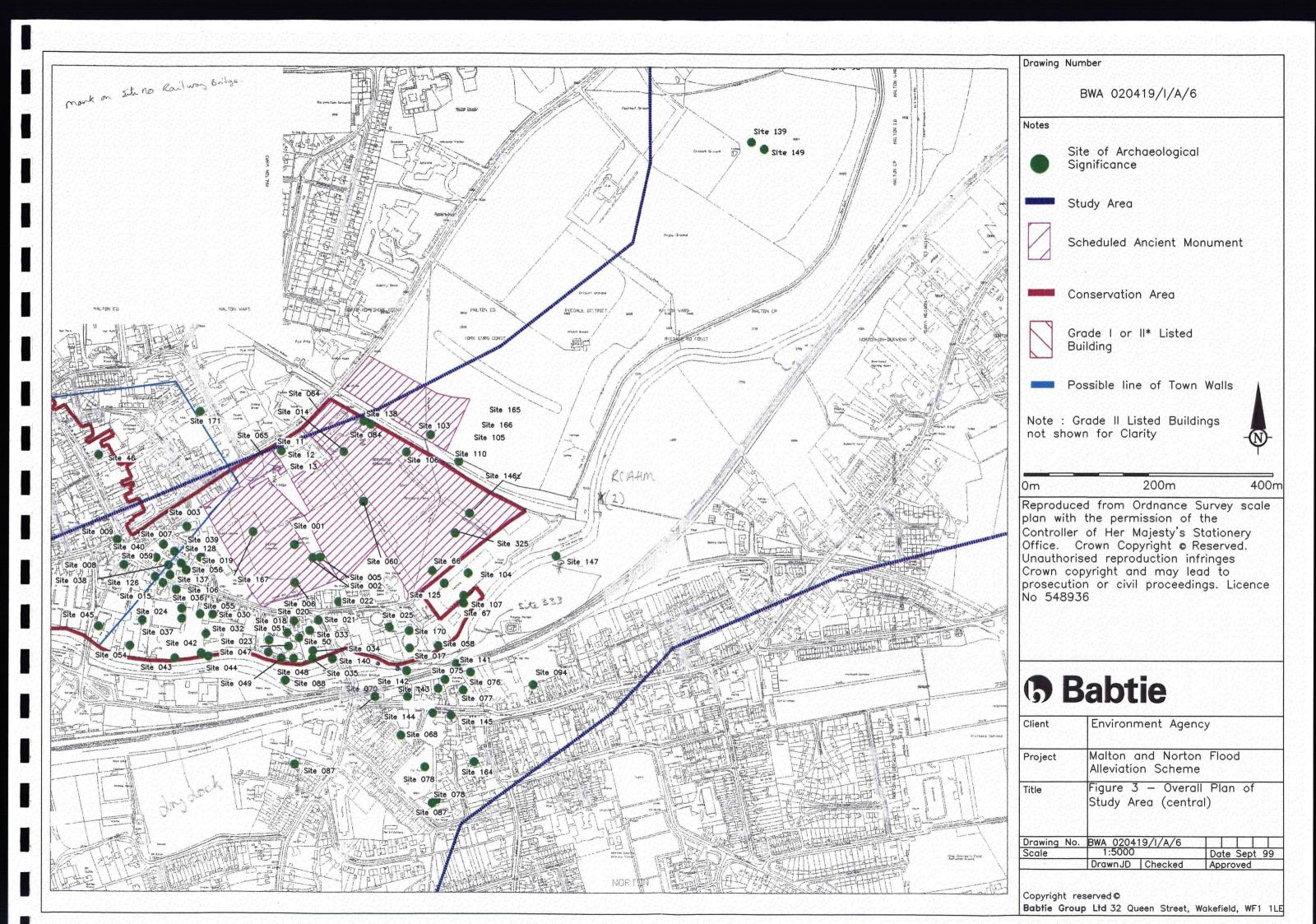
400m

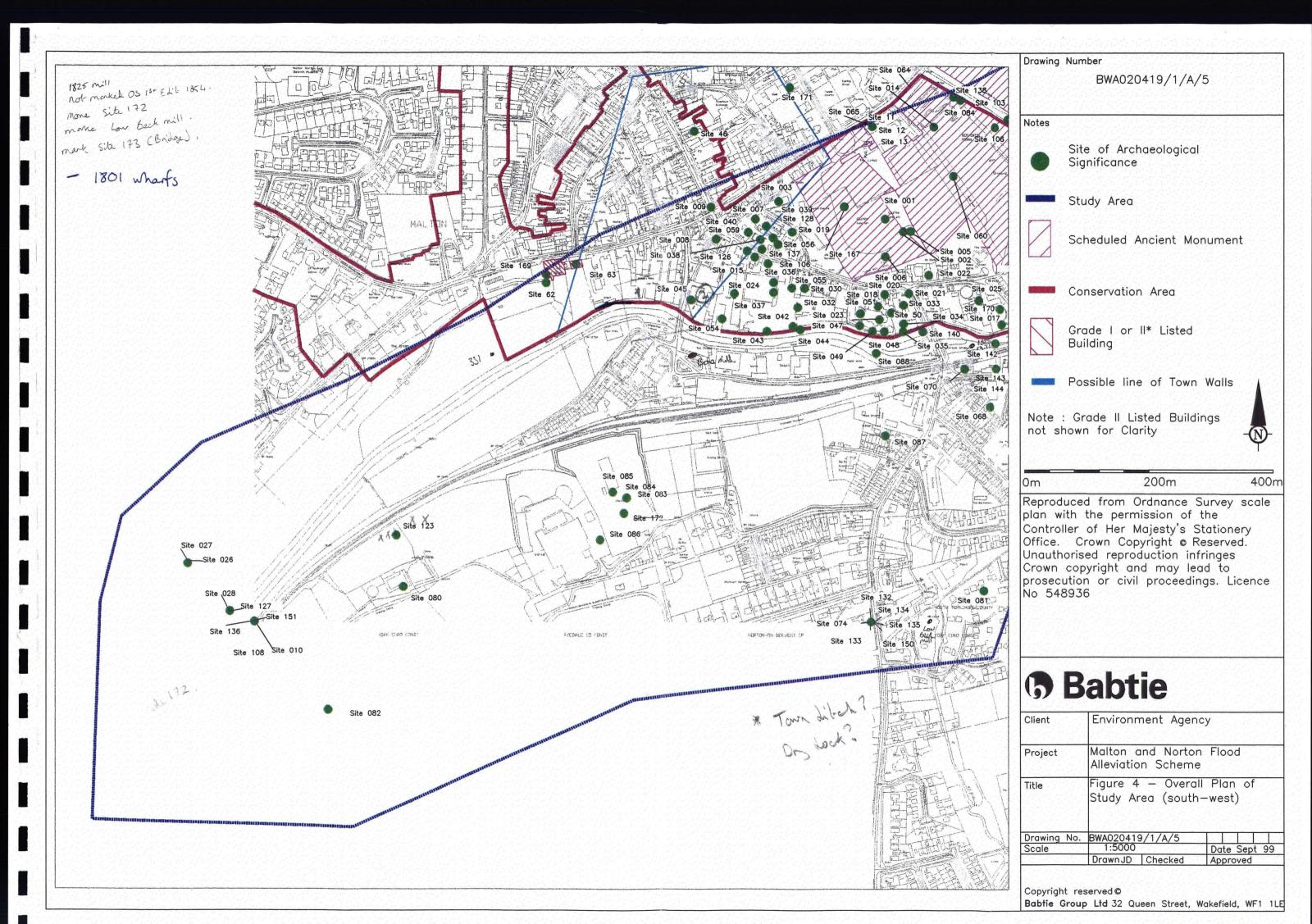
The same of			
n		200m	

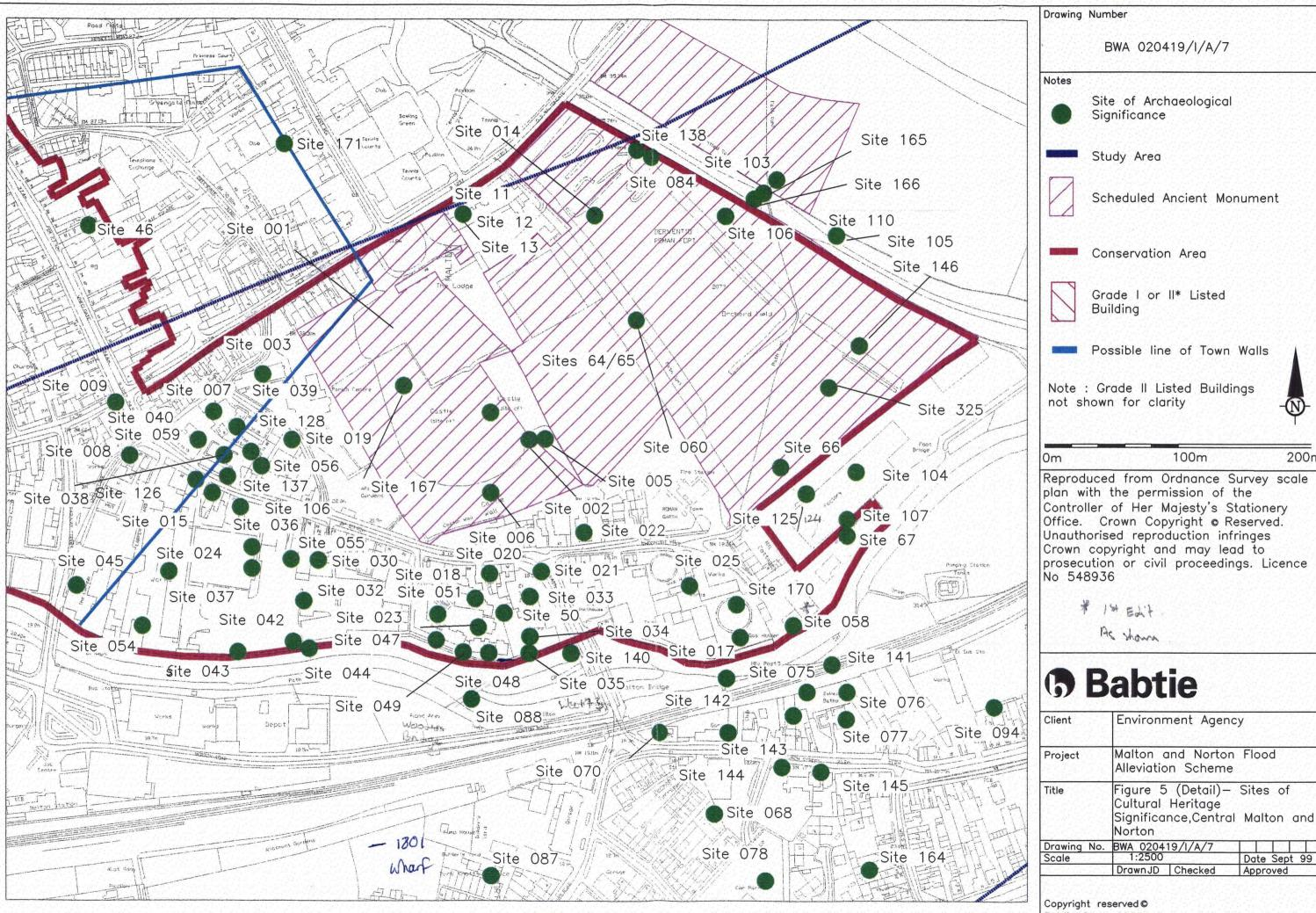
Reproduced from Ordnance Survey scale plan with the permission of the Controller of Her Majesty's Stationery Office. Crown Copyright © Reserved. Unauthorised reproduction infringes Crown copyright and may lead to prosecution or civil proceedings. Licence No 548936

Client	Environment Agency		
Project	Malton and Norton Alleviation Scheme	Flood	
Title	Figure 2 — Overall Study Area (north-		
Drawing No.	BWA 020419/I/A/4 1:5000	Date Sept 99	
Scale	DrawnJD Checked	Approved	

Babtie Group Ltd 32 Queen Street, Wakefield, WF1 1LE







Scheduled Ancient Monument

Reproduced from Ordnance Survey scale plan with the permission of the Controller of Her Majesty's Stationery Office. Crown Copyright @ Reserved. Unauthorised reproduction infringes Crown copyright and may lead to prosecution or civil proceedings. Licence

Client	Environment Agency	
Project	Malton and Norton Flood Alleviation Scheme	
Title	Figure 5 (Detail)— Sites of Cultural Heritage Significance,Central Malton and Norton	
Drawing No.	BWA 020419/I/A/7	

Babtie Group Ltd 32 Queen Street, Wakefield, WF1 1LE

