

Plate 1. Low Farm paddock. Facing west.



Plate 2. Low Farm paddock. Facing east.



Plate 3. Low Farm paddock. Location of Trench 2 Prior to excavation. Facing north.



Plate 4. Low Farm paddock. Location of Trench 2 Prior to excavation. Facing south.



Plate 5. Low Farm paddock. Western sector. Facing south.



Plate 6. Low Farm - Barn. Facing south.



Plate 7. Low Farm garden. Location of Trench 4, prior to excavation. Facing west.



Plate 8. Low Farm garden. Location of Trench 4, prior to excavation. Facing east.



Plate 9. Trench 1. Facing West. Scale 2x1m



Plate 10. Trench 2. Facing East. Scale 2x1m



Plate 11. Trench 2. Ditch Section 2010. Facing South-East. Scale 1m




Plate 12. Trench 2. Small North-South Running Ditch 2005. Facing South. Scale 1m




Plate 13. Trench 3. Facing South. Scale 2 x 1m



Plate 14. Trench 3. Infant Burial. 0.25m Trowel Scale



Plate 15. Small Finds. Whetstone, Ring, Carved Stone



Plate 16. Trench 3. Double Ditches. Facing North-West. Scale 2 x 1m




Plate 17. Beehive Quern Stone. Trowel Scale



Plate 18. Trench 3. Collapsed Pot (In Situ). Scale 0.25m Trowel



Plate 19. Trench 4. Section of Made Ground Deposits. Facing West. Scale 2m