
ISSN 1749-8775

CHURCH OF ST MARY AND ST MILBURGH, OFFENHAM, WORCESTERSHIRE TREE-RING ANALYSIS OF TIMBERS FROM THE TOWER ROOF

SCIENTIFIC DATING REPORT

Martin Bridge





ARCHAEOLOGICAL SCIENCE Research Department Report Series 54-2010

CHURCH OF ST MARY AND ST MILBURGH, OFFENHAM, WORCESTERSHIRE

TREE-RING ANALYSIS OF TIMBERS FROM THE TOWER ROOF

Dr M C Bridge

NGR: SP 05314 46221

© English Heritage

ISSN 1749-8775

The Research Department Report Series incorporates reports from all the specialist teams within the English Heritage Research Department: Archaeological Science; Archaeological Archives; Historic Interiors Research and Conservation; Archaeological Projects; Aerial Survey and Investigation; Archaeological Survey and Investigation; Architectural Investigation; Imaging, Graphics and Survey, and the Survey of London. It replaces the former Centre for Archaeology Reports Series, the Archaeological Investigation Report Series and the Architectural Investigation Report Series.

Many of these are interim reports which make available the results of specialist investigations in advance of full publication. They are not usually subject to external refereeing, and their conclusions may sometimes have to be modified in the light of information not available at the time of the investigation. Where no final project report is available, readers must consult the author before citing these reports in any publication. Opinions expressed in Research Department reports are those of the author(s) and are not necessarily those of English Heritage.

Requests for further hard copies, after the initial print run, can be made by emailing: Res.reports@english-heritage.org.uk or by writing to: English Heritage, Fort Cumberland, Fort Cumberland Road, Eastney, Portsmouth PO4 9LD Please note that a charge will be made to cover printing and postage.

SUMMARY

Sampling of the roof structure of the tower at the Church of St Mary and St Milburgh was curtailed when the three most promising timbers that were sampled were found to contain fewer rings than expected. None of the three tree ring series matched each other, and neither could they be dated individually against dated reference material. The timbers therefore remain undated and hence provide no dating evidence for this part of the church.

CONTRIBUTOR

Dr M C Bridge

ACKNOWLEDGEMENTS

The sampling and analysis of these timbers was funded by English Heritage (EH), and requested by Chris Miners (EH Historic Buildings Architect). The work was commissioned by John Meadows (EH Scientific Dating Team). I am grateful to the secretary to the PCC, Alex Christison for arranging access, and accompanying me on site. Cathy Tyers (Sheffield University) and John Meadows (EH) are thanked for their comments on an earlier draft of this report.

ARCHIVE LOCATION

Worcestershire Historic Environment Record Worcester Historic Environment and Archaeology Service University of Worcester Worcester WR2 6AJ

DATE OF INVESTIGATION

2008

CONTACT DETAILS

Dr M C Bridge UCL Institute of Archaeology, 31–34 Gordon Square, London WC1H 0PY E-mail: martin.bridge@ucl.ac.uk

CONTENTS

Introduction	I
Methodology	I
Ascribing felling dates and date ranges	.4
Results and Discussion	4
Bibliography	5
Appendix	6

INTRODUCTION

This church is located in the village of Offenham, some 4km north-east of central Evesham (Figs I and 2). The tower is thought to be of fifteenth-century century construction, whilst the rest of the church was rebuilt in the nineteenth century. The roof to the tower is of simple construction, with coupled rafters sat on wallplates and two swept tiebeams set against the roof gable stonework. It is not clear whether the roof is the original fifteenth-century build, or whether it may have been reset or imported from another structure. Dendrochronological dating was requested by the English Heritage Historic Buildings Architect, Chris Miners, to inform decisions over the roof repairs being carried out at the time of the investigation.

METHODOLOGY

The timbers were originally assessed and sampling was carried out in May 2008. Sampling was far more limited than had been initially expected. Cores were taken from *in-situ* timbers from the tower roof using a 15mm auger attached to an electric drill. The cores were glued to wooden laths, labelled, and stored for subsequent analysis.

The cores were polished on a belt sander using 80 to 400 grit abrasive paper to allow the ring boundaries to be clearly distinguished. The samples had their tree-ring sequences measured to an accuracy of 0.01 mm, using a specially constructed system utilising a binocular microscope with the sample mounted on a travelling stage with a linear transducer linked to a PC, which recorded the ring widths into a dataset. The software used in measuring and subsequent analysis was written by lan Tyers (2004). Cross-matching was attempted by a combination of visual matching and a process of qualified statistical comparison by computer. The ring-width series were compared for statistical cross-matching, using a variant of the Belfast CROS program (Baillie and Pilcher 1973). Ring sequences were plotted to allow visual comparisons to be made between sequences on a light table. This method provides a measure of quality control in identifying any potential errors in the measurements when the samples cross-match.

In comparing one sample or site master against other samples or chronologies, *t*-values over 3.5 are considered significant, although in reality it is common to find demonstrably spurious *t*-values of 4 and 5 because more than one matching position is indicated. For this reason, dendrochronologists prefer to see some *t*-value ranges of 5, 6, and higher, and for these to be well replicated from different, independent chronologies with both local and regional chronologies well represented, except where imported timbers are identified. Where two individual samples match together with a *t*-value of 10 or above, and visually exhibit exceptionally similar ring patterns, they may have originated from the same parent tree. Same-tree matches can also be identified through the external characteristics of the timber itself, such as knots and shake patterns. Lower *t*-values however do not preclude same-tree derivation.

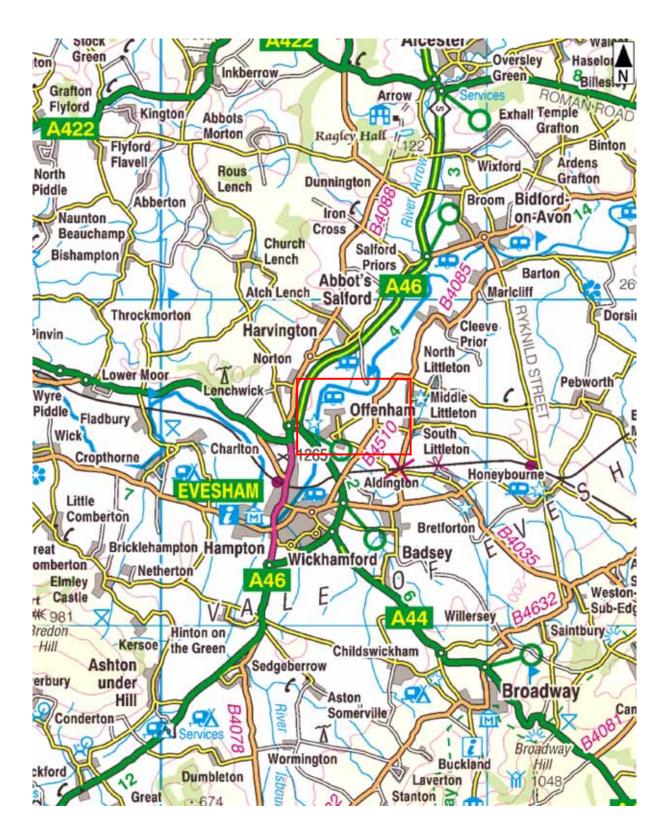


Figure 1. Map to show the location of Offenham (based on the Ordnance Survey map with permission of the Controller of Her Majesty's Stationery Office, ©Crown Copyright)

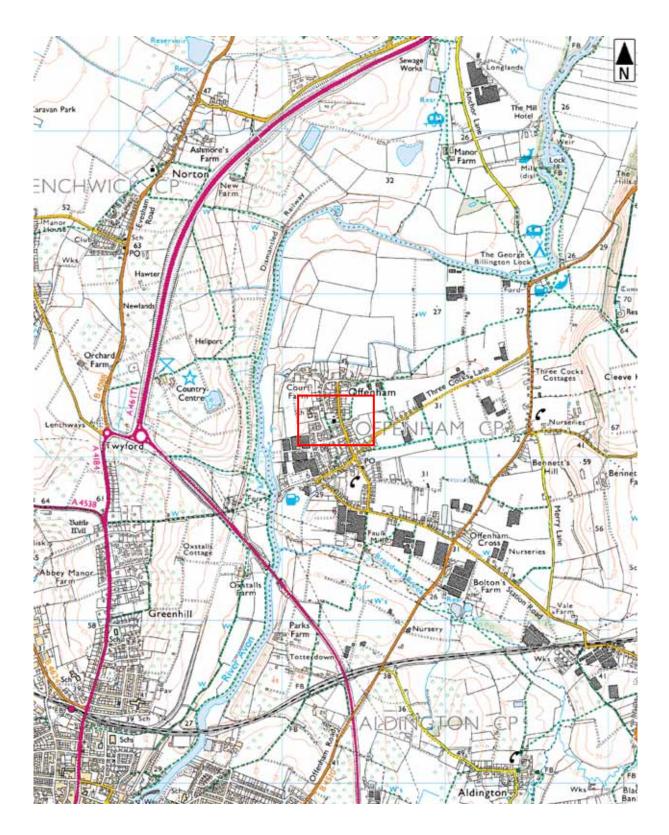


Figure 2. Map showing the location of the church within its immediate environs (based on the Ordnance Survey map with permission of the Controller of Her Majesty's Stationery Office, ©Crown Copyright)

Ascribing felling dates and date ranges

Once a tree-ring sequence has been firmly dated in time, a felling date, or date range, is ascribed where possible. With samples which have sapwood complete to the underside of, or including bark, this process is relatively straightforward. Depending on the completeness of the final ring, ie if it has only the spring vessels or early wood formed, or the latewood or summer growth, a precise felling date and season can be given. If the sapwood is partially missing, or if only a heartwood/sapwood transition boundary survives, then an estimated felling date range can be given for each sample. The number of sapwood rings can be estimated by using an empirically derived sapwood estimate with a given confidence limit. If no sapwood or heartwood/sapwood boundary survives then the minimum number of sapwood rings from the appropriate sapwood estimate is added to the last measured ring to give a *terminus post quem (tpq)* or felled-after date.

A review of the geographical distribution of dated sapwood data from historic timbers has shown that a sapwood estimate relevant to the region of origin should be used in interpretation, which in this area is 11–41 rings (Miles 1997). It must be emphasised that dendrochronology can only date when a tree has been felled, not when the timber was used to construct the structure or object under study.

RESULTS AND DISCUSSION

Fewer timbers than expected were sampled. An assessment of the timbers suggested that they were rather marginal for dendrochronological dating, because they looked to have only 60–70 rings maximum, but some retained complete sapwood, and the decision was taken to sample the most promising-looking timbers. However, it soon became apparent that the inner rings of the timbers were much more widely spaced than those near the surface, and the sapwood was so degraded that it could not be kept intact on coring. Sampling was therefore curtailed after the first three cores, from the most promising timbers, were seen to have fewer rings than expected. The west wallplate was not accessible, and the rafter couples contained too few rings.

Basic information about the samples taken is presented in Table 1.

	,		Ξ,				
Sample	Description	Rings	Sapwood	Mean ring-width (mm)	Date of measured sequence (AD)		
off01	East wallplate	54	h/s*	1.30	unknown		
off02	North tie (reused)	52	h/s	1.66	unknown		
off03	South tie (reused)	58	-	0.94	unknown		

Table I. Details of the samples taken for dendrochronology

h/s = heartwood-sapwood boundary

* NB complete sapwood was present on this timber, but so decayed that it could not be successfully sampled

These three relatively short sequences did not give satisfactory cross-matches with each other, neither did the individual sequences give acceptable consistent matches against the dated reference material, and they therefore remain undated. The tiebeams appeared to have been reused in their present positions, but at least one of them was thought to have come from a previous bellframe within the tower. The data for the measured sequences can be found in the Appendix.

BIBLIOGRAPHY

Baillie, M G L, and Pilcher, J R, 1973 A simple cross-dating program for tree-ring research, *Tree Ring Bulletin*, **33**, 7–14

Miles, D H, 1997 The interpretation, presentation, and use of tree-ring dates, *Vernacular Architect*, **28**, 40–56

Tyers, I, 2004 Dendro for Windows Program Guide 3rd edn, ARCUS Report, 500b

APPENDIX

off01 137 256 116 171 185 186	42 50 9 74 24 09	126 130 86 110 179 129	75 146 134 157 126 108	79 203 99 103 103	82 151 100 107 39	53 171 105 129 46	69 277 91 151 64	176 159 135 214 73	127 136 92 171 158
off02 147 118 103 96 103 64	4 37 20 78 99 97	115 83 113 516 109	102 103 98 492 190	169 158 114 557 161	142 203 92 234 246	55 290 83 195 127	95 225 127 153 353	109 336 141 286 148	191 156 83 138 83
off03 135 105 45 121 86 55	143 101 57 116 104 63	123 121 41 90 69 54	103 87 78 101 57 102	75 93 61 66 68 70	115 78 128 48 100 60	119 56 190 60 123 81	161 63 131 101 86 232	183 60 124 56 52	168 57 106 56 89

Ring width values (0.01mm) for the sequences measured



ENGLISH HERITAGE RESEARCH DEPARTMENT

English Heritage undertakes and commissions research into the historic environment, and the issues that affect its condition and survival, in order to provide the understanding necessary for informed policy and decision making, for sustainable management, and to promote the widest access, appreciation and enjoyment of our heritage.

The Research Department provides English Heritage with this capacity in the fields of buildings history, archaeology, and landscape history. It brings together seven teams with complementary investigative and analytical skills to provide integrated research expertise across the range of the historic environment. These are:

- * Aerial Survey and Investigation
- * Archaeological Projects (excavation)
- * Archaeological Science
- * Archaeological Survey and Investigation (landscape analysis)
- * Architectural Investigation
- Imaging, Graphics and Survey (including measured and metric survey, and photography)
- * Survey of London

The Research Department undertakes a wide range of investigative and analytical projects, and provides quality assurance and management support for externally-commissioned research. We aim for innovative work of the highest quality which will set agendas and standards for the historic environment sector. In support of this, and to build capacity and promote best practice in the sector, we also publish guidance and provide advice and training. We support outreach and education activities and build these in to our projects and programmes wherever possible.

We make the results of our work available through the Research Department Report Series, and through journal publications and monographs. Our publication Research News, which appears three times a year, aims to keep our partners within and outside English Heritage up-to-date with our projects and activities. A full list of Research Department Reports, with abstracts and information on how to obtain copies, may be found on www.english-heritage. org.uk/researchreports

For further information visit www.english-heritage.org.uk

