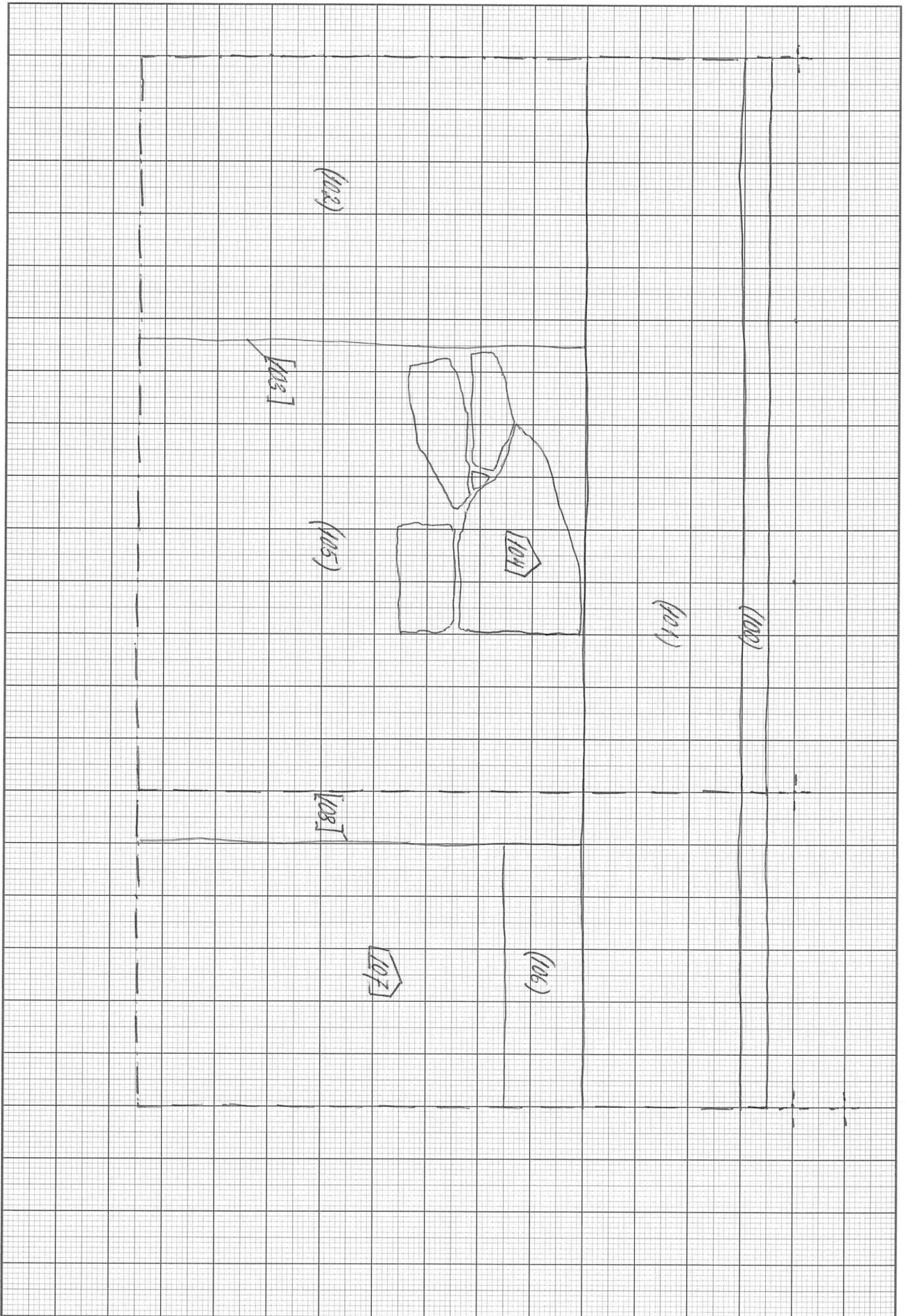




SITE NAME <i>4157 Exeter High Street</i>		SITE CODE <i>EX1412</i>		AREA	TRENCH No. <i>1</i>
Length <i>2.80m</i>	Width <i>1.40m</i>	Ground level (AOD)		Max. depth <i>2.40m</i>	
Plan Nos	Section Nos	Colour photos Film Frames	B & W photos Film Frames	Co-ordinates <input type="checkbox"/> Site Grid <input type="checkbox"/> OS	
		<i>22-1-13 0001-0008</i>	<i>1/2-9 & 14-17</i>		
		<i>23-1-13 0001-0004</i>			
Context No.	Context type	Description			Dimensions
<i>Trench 1</i>	<i>North Section</i>				
<i>100</i>	<i>Surface</i>	<i>Slabs</i>			
<i>101</i>	<i>Layer</i>	<i>Concrete</i>			
<i>102</i>	<i>Fill</i>	<i>Service trench fill</i>			
<i>103</i>	<i>Cut</i>	<i>Service trench</i>			
<i>104</i>	<i>Structure</i>	<i>Volcanic trap</i>			
<i>105</i>	<i>Layer/Fill</i>	<i>Mid to dark reddish-brown silty clay (poss. backfill of earlier manhole?)</i>			
<i>Trench 1</i>	<i>East Section</i>				
<i>106</i>	<i>Layer/Fill</i>	<i>washed breccia</i>			
<i>107</i>	<i>Structure</i>	<i>Brick manhole (post-war?)</i>			
<i>108</i>	<i>Cut</i>	<i>Foundation trench</i>			
<i>Trench 1</i>	<i>South Section</i>				
<i>109</i>	<i>Structure</i>	<i>Brick culvert (post-war?)</i>			
<i>110</i>	<i>Cut</i>	<i>Foundation trench</i>			
FINDS					
Material	Context No.	Qty	Material	Context No.	Qty
RF No.	Sample Nos				
Recorded by: <i>MS</i>	Date <i>24-1-13</i>	Checked by:	Date		

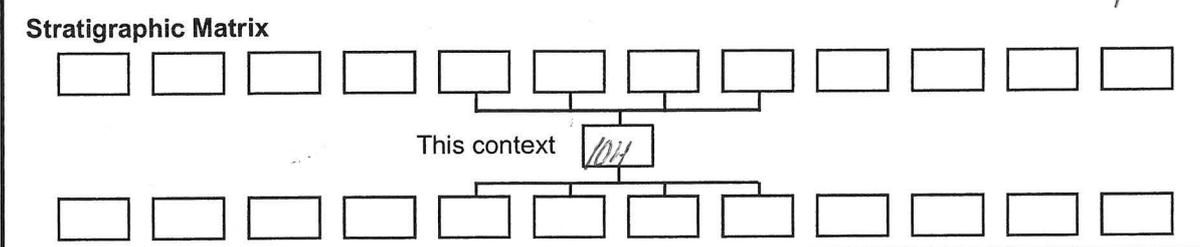


MASONRY RECORDING SHEET

Site Code: EXH 13 Location: 4157 High Stuct, Exeter
 Grid Ref: Structure No: Context No: 104

Wall :	
1. Materials	<i>Volcanic trap</i>
2. Size of materials	<i>40-80cm x 14-44cm</i>
3. Stone finish/ coursing	<i> rubble (smooth face visible)</i>
4. Brick bond	<i>na</i>
5. Form	<i>unclear</i>
6. Direction of face(s)	<i>na</i>
7. Bonding material	<i>na</i>
8. Other comments	<i>na</i>

Plan No: Section No: Lgth: Width: *1.08m* Hgt/Dpth: *0.70m*



Physical relationships

Earlier	Covered by:	Contemporary	Part of:	Later than	Covers:
	Cut by:		Includes:		Cuts:
	Butted by:		Same as:		Butts:

Interpretation and discussion: Internal External

Due to depth of trench unable to clean and inspect structure, all recording done from top of trench. Possible remnant of v trap wall although from visual inspection no coursing or bonding material, such as lime mortar, was visible

Provisional date:

Samples:

Petrological:	Regular bricks:
Mortar:	Other bricks:
Finds: (specify)	Worked stone:





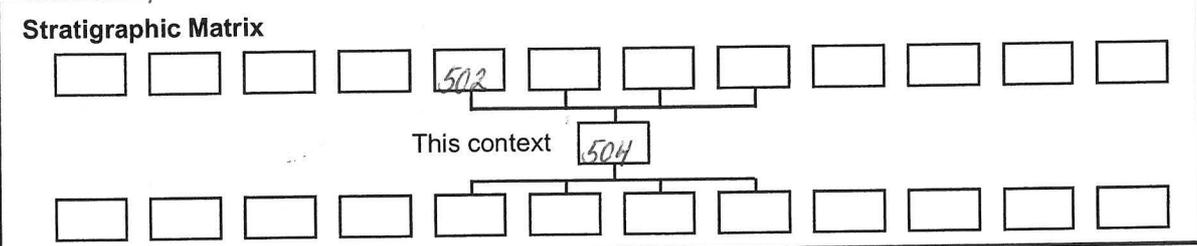
SITE NAME <i>4157 Exeter High Street</i>		SITE CODE <i>ExH 13</i>		AREA	TRENCH No. <i>3</i>
Length <i>3.5m</i>	Width <i>0.8m</i>	Ground level (AOD)		Max. depth <i>0.50m</i>	
Plan Nos	Section Nos	Colour photos Film Frames	B & W photos Film Frames	Co-ordinates <input type="checkbox"/> Site Grid <input type="checkbox"/> OS	
		<i>30-1-13 0001-0002</i>	<i>1/18-19</i>		
		<i>1-2-13 0001-0002</i>	<i>1/24-25</i>		
Context No.	Context type	Description			Dimensions
<i>300</i>	<i>Surface</i>	<i>Slabs</i>			<i>0-0.10m</i>
<i>301</i>	<i>Layer</i>	<i>Concrete</i>			<i>0.10-0.25m</i>
<i>302</i>	<i>Layer</i>	<i>Concrete</i>			<i>0.25-0.50m</i>
<i>303</i>	<i>Layer/Kill</i>	<i>Mid reddish brown silty clay - probable Service trench backfill</i>			<i>0.50+</i>
FINDS					
Material	Context No.	Qty	Material	Context No.	Qty
RF No.	Sample Nos				
Recorded by: <i>MS</i>	Date <i>30-1-13</i>	Checked by:	Date		

MASONRY RECORDING SHEET

Site Code: EXH 13 Location: 4157 Exeter High Street
 Grid Ref: Structure No: Context No: 504

Wall :	
1. Materials	<i>Volcanic trap</i>
2. Size of materials	<i>45cm x 30cm x 20cm</i>
3. Stone finish/ coursing	<i>ashlar block with rough back</i>
4. Brick bond	<i>n/a</i>
5. Form	<i>Linear N-S aligned</i>
6. Direction of face(s)	<i>n/a</i>
7. Bonding material	<i>n/a</i>
8. Other comments	<i>light yellow lime mortar</i>
	<i>n/a</i>

Plan No: <i>5.1</i>	Section No:	Lgth: <i>0.50m</i>	Width: <i>0.30m</i>	Hgt/Dpth: <i>0.6+</i>
---------------------	-------------	--------------------	---------------------	-----------------------



Physical relationships					
Earlier	Covered by:	Contemporary	Part of:	Later than	Covers:
	Cut by:		Includes:		Cuts:
	Butted by:		Same as:		Butts:

Interpretation and discussion:	Internal	External
<i>Volcanic trap wall foundation in line with current property boundary. Probably late medieval / post-medieval in date.</i>		
		Provisional date:

Samples:	
Petrological:	Regular bricks:
Mortar:	Other bricks:
Finds: (specify)	Worked stone:

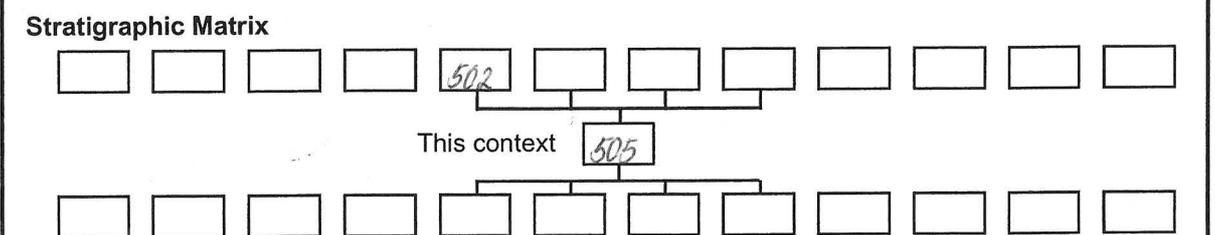


MASONRY RECORDING SHEET

Site Code: ExH 13 Location: 4157 Exeter High Street
 Grid Ref: Structure No: Context No: 505

Wall :	
1. Materials	<i>Heavitree stone</i>
2. Size of materials	<i>22cm x 15cm x 20cm</i>
3. Stone finish/ coursing	<i>roughly squared</i>
4. Brick bond	<i>na</i>
5. Form	<i>Lower E-W aligned</i>
6. Direction of face(s)	<i>na</i>
7. Bonding material	<i>na</i>
8. Other comments	<i>na</i>

Plan No: <i>51</i>	Section No:	Lgth:	Width:	Hgt/Dpth:
--------------------	-------------	-------	--------	-----------



Physical relationships					
Earlier	Covered by:	Contemporary	Part of:	Later than	Covers:
	Cut by:		Includes:		Cuts:
	Butted by:		Same as:		Butts:

Interpretation and discussion:	Internal	External
---------------------------------------	----------	----------

*Heavitree stone steps, prob. late medieval / post-medieval in date.
 Steps presumably would have led down undercroft/basement*

	Provisional date:
--	-------------------

Samples:	
Petrological:	Regular bricks:
Mortar:	Other bricks:
Finds: (specify)	Worked stone:





SITE NAME <i>4157 Exeter High Street</i>		SITE CODE <i>EXH12</i>		AREA	TRENCH No. <i>6</i>
Length	Width	Ground level (AOD)		Max. depth	
Plan Nos	Section Nos	Colour photos Film Frames	B & W photos Film Frames	Co-ordinates <input type="checkbox"/> Site Grid <input type="checkbox"/> OS	
		<i>6-2-13 0001-0006</i>	<i>1/32-36</i>		
		<i>7-2-13 0001-0008</i>	<i>2/2-3 & 4-11</i>		
Context No.	Context type	Description		Dimensions	
<i>600</i>	<i>Surface</i>	<i>Slabs</i>		<i>0-0.13m</i>	
<i>601</i>	<i>Layer</i>	<i>Concrete</i>		<i>0.13-0.50m</i>	
<i>602</i>	<i>Cut</i>	<i>Service trench</i>		<i>0.50-1.40m</i>	
<i>603</i>	<i>Kill</i>	<i>Service trench backfill</i>		<i>0.50-1.40m</i>	
<i>604</i>	<i>Cut</i>	<i>Culvert trench</i>		<i>0.60-1.40m</i>	
<i>605</i>	<i>Kill</i>	<i>Culvert trench backfill</i>		<i>0.60-1.40m</i>	
<i>606</i>	<i>Layer</i>	<i>mid grey silty clay</i>		<i>1.25+</i>	
<i>607</i>	<i>Layer</i>	<i>light yellow brown silty clay</i>		<i>1.20+</i>	
<i>608</i>	<i>Layer</i>	<i>mid grey silty clay</i>		<i>1.18-1.32m</i>	
<i>609</i>	<i>Layer</i>	<i>light yellow brown silty clay</i>		<i>1.05-1.22m</i>	
<i>610</i>	<i>Layer</i>	<i>mid grey brown silty clay</i>		<i>0.98-1.15m</i>	
<i>611</i>	<i>Layer</i>	<i>light yellowish brown silty clay</i>		<i>0.93-1.04m</i>	
<i>612</i>	<i>Cut</i>	<i>Robber trench</i>		<i>1.07-1.40m</i>	
<i>613</i>	<i>Kill</i>	<i>Kill of robber trench</i>		<i>1.07-1.40m</i>	
<i>614</i>	<i>Kill/layer</i>	<i>mid grey silty clay</i>		<i>0.60-1.10m</i>	
<i>615</i>	<i>Kill/layer</i>	<i>mid reddish brown silty clay</i>		<i>0.50-0.94m</i>	
<i>616</i>	<i>Layer</i>	<i>mid to dark blackish brown silty clay</i>		<i>0.88-1.20m</i>	
<i>617</i>	<i>Kill</i>	<i>Mid to dark brown silty clay</i>		<i>0.40-1.20m</i>	
<i>618</i>	<i>Structure</i>	<i>Brick wall (19th-20th century)</i>		<i>0.40-1.20m</i>	
<i>619</i>	<i>Cut</i>	<i>Service trench</i>		<i>0.40-1.20m</i>	
<i>620</i>	<i>Kill</i>	<i>Service trench backfill</i>		<i>0.40-1.20m</i>	
<i>621</i>	<i>Cut</i>	<i>Service trench</i>		<i>0.40-1.20m</i>	
FINDS					
Material	Context No.	Qty	Material	Context No.	Qty
RF No.			Sample Nos		
Recorded by: <i>HK</i>	Date: <i>7-2-13</i>	Checked by:	Date:		

CONTEXT RECORDING SHEET

Cotswold Archaeology



SITE CODE: <i>ExH13</i>	Location <i>4157 High Street</i>	Grid Ref:	Type <i>Layer</i>	Context No. <i>607</i>																										
DEPOSIT			CUT																											
1. Colour <i>light reddish brown</i> 2. Composition/Particle size <i>Silty clay</i> 3. Compaction <i>loose</i> 4. Inclusions <i>mortar flecks (35-40%)</i> 5. Horizon Clarity <i>clear</i> 6. Contamination risk <i>possible</i> 7. Methods and conditions <i>exposed in section only</i> 8. Other comments			1. Shape in plan 2. Corners 3. Sides 4. Base 5. Orientation 6. Other comments Draw profile overleaf																											
Plan No.	Section No. <i>6.1</i>	Lgth	Width/ Diam <i>1.0m</i>	Hgt/Dpth <i>0.12m</i>																										
STRATIGRAPHIC MATRIX																														
<div style="border: 1px solid black; width: 30px; height: 30px; margin: 5px;"></div> <div style="border: 1px solid black; width: 30px; height: 30px; margin: 5px;"></div> <div style="border: 1px solid black; width: 30px; height: 30px; margin: 5px;"></div> <div style="border: 1px solid black; width: 30px; height: 30px; margin: 5px;"></div> <div style="border: 1px solid black; width: 30px; height: 30px; margin: 5px;"></div> <div style="border: 1px solid black; width: 30px; height: 30px; margin: 5px;"></div> <div style="border: 1px solid black; width: 30px; height: 30px; margin: 5px;"></div> <div style="border: 1px solid black; width: 30px; height: 30px; margin: 5px;"></div>	<i>608</i> This context <i>607</i> <i>606</i>	<div style="border: 1px solid black; width: 30px; height: 30px; margin: 5px;"></div> <div style="border: 1px solid black; width: 30px; height: 30px; margin: 5px;"></div> <div style="border: 1px solid black; width: 30px; height: 30px; margin: 5px;"></div> <div style="border: 1px solid black; width: 30px; height: 30px; margin: 5px;"></div> <div style="border: 1px solid black; width: 30px; height: 30px; margin: 5px;"></div> <div style="border: 1px solid black; width: 30px; height: 30px; margin: 5px;"></div> <div style="border: 1px solid black; width: 30px; height: 30px; margin: 5px;"></div> <div style="border: 1px solid black; width: 30px; height: 30px; margin: 5px;"></div>																												
Earlier than	Covered by: <i>(608), (613), (605)</i> Filled by: Cut by: <i>[604], [612]</i> Butted by:	Contemporary with	PHYSICAL RELATIONSHIPS	Later than	Covers: <i>(606)</i> Fill of Cuts: Butts:																									
INTERPRETATION AND DISCUSSION			Internal	External	Structural	Other																								
<i>Undated deposit, exposed in section only</i>																														
						Provisional date:																								
<div style="border: 1px solid black; padding: 5px;"> Special Finds (number and type) </div>																														
<div style="border: 1px solid black; padding: 5px;"> Environmental samples (number) </div>			<div style="border: 1px solid black; padding: 5px;"> Finds <table style="width: 100%; border-collapse: collapse;"> <tr> <td colspan="8" style="text-align: right;">Specify anything not below <input style="width: 100px;" type="text"/></td> </tr> <tr> <td style="text-align: center;">None</td> <td style="text-align: center;">Pot</td> <td style="text-align: center;">Bone</td> <td style="text-align: center;">Glass</td> <td style="text-align: center;">Metal</td> <td style="text-align: center;">Wood</td> <td style="text-align: center;">Leather</td> <td style="text-align: center;">Flint</td> </tr> <tr> <td style="text-align: center;"><input checked="" type="checkbox"/></td> <td style="text-align: center;"><input type="checkbox"/></td> <td style="text-align: center;"><input type="checkbox"/></td> <td style="text-align: center;"><input type="checkbox"/></td> <td style="text-align: center;"><input type="checkbox"/></td> <td style="text-align: center;"><input type="checkbox"/></td> <td style="text-align: center;"><input type="checkbox"/></td> <td style="text-align: center;"><input type="checkbox"/></td> </tr> </table> </div>				Specify anything not below <input style="width: 100px;" type="text"/>								None	Pot	Bone	Glass	Metal	Wood	Leather	Flint	<input checked="" type="checkbox"/>	<input type="checkbox"/>	<input type="checkbox"/>	<input type="checkbox"/>	<input type="checkbox"/>	<input type="checkbox"/>	<input type="checkbox"/>	<input type="checkbox"/>
Specify anything not below <input style="width: 100px;" type="text"/>																														
None	Pot	Bone	Glass	Metal	Wood	Leather	Flint																							
<input checked="" type="checkbox"/>	<input type="checkbox"/>	<input type="checkbox"/>	<input type="checkbox"/>	<input type="checkbox"/>	<input type="checkbox"/>	<input type="checkbox"/>	<input type="checkbox"/>																							

CONTEXT RECORDING SHEET

Cotswold Archaeology



SITE CODE: <i>EXH 13</i>	Location <i>4157 High Street</i>	Grid Ref:	Type <i>Layer</i>	Context No. <i>608</i>																							
DEPOSIT			CUT																								
1. Colour <i>mid grey</i>			1. Shape in plan																								
2. Composition/Particle size <i>silty clay</i>			2. Corners																								
3. Compaction <i>loose to friable</i>			3. Sides																								
4. Inclusions <i>charcoal flecks (1%), oyster frags (1%)</i>			4. Base																								
5. Horizon Clarity <i>clear</i>			5. Orientation																								
6. Contamination risk <i>possible</i>			6. Other comments																								
7. Methods and conditions <i>exposed in section only</i>			Draw profile overleaf																								
8. Other comments																											
Plan No.	Section No. <i>6.1</i>	Lgth	Width/ Diam <i>1.0m</i>	Hgt/Dpth <i>0.10m</i>																							
STRATIGRAPHIC MATRIX																											
<input type="checkbox"/>	<input type="checkbox"/>	<input type="checkbox"/>	<input type="checkbox"/>	<input type="checkbox"/>	<input type="checkbox"/>	<input type="checkbox"/>	<input type="checkbox"/>	<input type="checkbox"/>	<input type="checkbox"/>	<input type="checkbox"/>	<input type="checkbox"/>																
This context <i>608</i>																											
<input type="checkbox"/>	<input type="checkbox"/>	<input type="checkbox"/>	<input type="checkbox"/>	<input type="checkbox"/>	<input type="checkbox"/>	<input type="checkbox"/>	<input type="checkbox"/>	<input type="checkbox"/>	<input type="checkbox"/>	<input type="checkbox"/>	<input type="checkbox"/>																
Earlier than	Covered by: <i>(609), (613), (605)</i>	Contemporary with	PHYSICAL RELATIONSHIPS		Later than	Covers:																					
	Filled by:		Part of:			Fill of <i>(607)</i>																					
	Cut by: <i>[612], [604]</i>		Includes:			Cuts:																					
	Butted by:		Same as:			Butts:																					
INTERPRETATION AND DISCUSSION			Internal	External	Structural	Other																					
<i>Undated deposit exposed in section only</i>																											
Provisional date;																											
<div style="display: flex; justify-content: space-between;"> <div style="width: 45%;"> <p> Special Finds (number and type)</p> <p><input type="checkbox"/></p> </div> <div style="width: 50%;"> <p>Finds</p> <p style="text-align: right;">Specify anything not below <input style="width: 100px;" type="text"/></p> <table style="width: 100%; text-align: center;"> <tr> <td>None</td> <td>Pot</td> <td>Bone</td> <td>Glass</td> <td>Metal</td> <td>Wood</td> <td>Leather</td> <td>Flint</td> </tr> <tr> <td><input checked="" type="checkbox"/></td> <td><input type="checkbox"/></td> <td><input type="checkbox"/></td> <td><input type="checkbox"/></td> <td><input type="checkbox"/></td> <td><input type="checkbox"/></td> <td><input type="checkbox"/></td> <td><input type="checkbox"/></td> </tr> </table> </div> </div>												None	Pot	Bone	Glass	Metal	Wood	Leather	Flint	<input checked="" type="checkbox"/>	<input type="checkbox"/>	<input type="checkbox"/>	<input type="checkbox"/>	<input type="checkbox"/>	<input type="checkbox"/>	<input type="checkbox"/>	<input type="checkbox"/>
None	Pot	Bone	Glass	Metal	Wood	Leather	Flint																				
<input checked="" type="checkbox"/>	<input type="checkbox"/>	<input type="checkbox"/>	<input type="checkbox"/>	<input type="checkbox"/>	<input type="checkbox"/>	<input type="checkbox"/>	<input type="checkbox"/>																				

CONTEXT RECORDING SHEET

Cotswold Archaeology



SITE CODE: <i>ExH 13</i>	Location <i>4157 High Street</i>	Grid Ref:	Type <i>Layer</i>	Context No. <i>609</i>																	
DEPOSIT			CUT																		
1. Colour	<i>light yellowish brown</i>			1. Shape in plan																	
2. Composition/Particle size	<i>silty clay</i>			2. Corners																	
3. Compaction	<i>loose</i>			3. Sides																	
4. Inclusions	<i>mortar flecks (35-40%)</i>			4. Base																	
5. Horizon Clarity	<i>clear</i>			5. Orientation																	
6. Contamination risk	<i>possible</i>			6. Other comments																	
7. Methods and conditions	<i>exposed in section only</i>			Draw profile overleaf																	
8. Other comments																					
Plan No.	Section No. <i>6.1</i>	Lgth	Width/ Diam <i>1.0m</i>	Hgt/Dpth <i>0.15m</i>																	
STRATIGRAPHIC MATRIX																					
[]	[]	[]	[]	[]																	
	<i>612</i>		<i>610</i>																		
	This context																				
	<i>609</i>																				
	<i>608</i>																				
Earlier than	Covered by: <i>(613), (614), (605), (610)</i>	Contemporary with	PHYSICAL RELATIONSHIPS		Later than																
	Filled by:		Part of:	Covers: <i>(608)</i>																	
	Cut by: <i>[612], [604]</i>		Includes:	Fill of																	
	Butted by:		Same as:	Cuts:																	
				Butts:																	
INTERPRETATION AND DISCUSSION			Internal	External	Structural																
<i>Undated deposit exposed in section only</i>																					
Provisional date;																					
<div style="display: flex; justify-content: space-between;"> <div style="width: 45%;"> <p>△ Special Finds (number and type)</p> </div> <div style="width: 45%;"> <p>◇ Environmental samples (number)</p> </div> </div>																					
<div style="display: flex; justify-content: space-between;"> <div style="width: 45%;"> <p>Finds</p> <p style="text-align: center;">Specify anything not below <input style="width: 100px;" type="text"/></p> <table style="width: 100%; text-align: center;"> <tr> <td>None</td> <td>Pot</td> <td>Bone</td> <td>Glass</td> <td>Metal</td> <td>Wood</td> <td>Leather</td> <td>Flint</td> </tr> <tr> <td><input checked="" type="checkbox"/></td> <td><input type="checkbox"/></td> <td><input type="checkbox"/></td> <td><input type="checkbox"/></td> <td><input type="checkbox"/></td> <td><input type="checkbox"/></td> <td><input type="checkbox"/></td> <td><input type="checkbox"/></td> </tr> </table> </div> <div style="width: 45%;"></div> </div>						None	Pot	Bone	Glass	Metal	Wood	Leather	Flint	<input checked="" type="checkbox"/>	<input type="checkbox"/>	<input type="checkbox"/>	<input type="checkbox"/>	<input type="checkbox"/>	<input type="checkbox"/>	<input type="checkbox"/>	<input type="checkbox"/>
None	Pot	Bone	Glass	Metal	Wood	Leather	Flint														
<input checked="" type="checkbox"/>	<input type="checkbox"/>	<input type="checkbox"/>	<input type="checkbox"/>	<input type="checkbox"/>	<input type="checkbox"/>	<input type="checkbox"/>	<input type="checkbox"/>														

CONTEXT RECORDING SHEET

Cotswold Archaeology



SITE CODE: <i>EXH13</i>	Location <i>4157 High Street</i>	Grid Ref:	Type <i>Layer</i>	Context No. <i>610</i>						
DEPOSIT			CUT							
1. Colour	<i>mid brownish grey</i>			1. Shape in plan						
2. Composition/Particle size	<i>silty clay</i>			2. Corners						
3. Compaction	<i>loose to friable</i>			3. Sides						
4. Inclusions	<i>*1</i>			4. Base						
5. Horizon Clarity	<i>clear</i>			5. Orientation						
6. Contamination risk	<i>possible</i>			6. Other comments						
7. Methods and conditions	<i>exposed in section only</i>			Draw profile overleaf						
8. Other comments										
<i>*1 slate frags (5%), mortar flecks (2-3%), charcoal flecks (1%), gravel (1%)</i>										
Plan No.	Section No. <i>6.1</i>	Lgth	Width/ Diam <i>0.87m</i>	Hgt/Dpth <i>0.13m</i>						
STRATIGRAPHIC MATRIX										
[]	[]	[]	[]	[]						
This context 610										
[]	[]	[]	[]	[]						
[]	[]	[]	[]	[]						
Earlier than	Covered by: <i>(611), (614), (605)</i>	Contemporary with	PHYSICAL RELATIONSHIPS		Covers:					
	Filled by:		Part of:		<i>(609)</i>					
	Cut by: <i>[604]</i>		Includes:		Fill of					
	Butted by:		Same as:		Cuts:					
					Butts:					
INTERPRETATION AND DISCUSSION			Internal	External	Structural	Other				
<i>Undated deposit exposed in section only</i>										
Provisional date:										
<input type="checkbox"/> Special Finds (number and type)										
<input type="checkbox"/> Environmental samples (number)			Finds Specify anything not below <input style="width: 100px;" type="text"/>							
			None	Pot	Bone	Glass	Metal	Wood	Leather	Flint
			<input checked="" type="checkbox"/>	<input type="checkbox"/>	<input type="checkbox"/>	<input type="checkbox"/>	<input type="checkbox"/>	<input type="checkbox"/>	<input type="checkbox"/>	<input type="checkbox"/>

CONTEXT RECORDING SHEET

Cotswold Archaeology



SITE CODE: <i>ExH 13</i>	Location <i>4157 High Street</i>	Grid Ref:	Type <i>Layer</i>	Context No. <i>611</i>						
DEPOSIT			CUT							
1. Colour	<i>light brownish-yellow</i>			1. Shape in plan						
2. Composition/Particle size	<i>Silty clay</i>			2. Corners						
3. Compaction	<i>loose</i>			3. Sides						
4. Inclusions	<i>mortar flecks (35-40%)</i>			4. Base						
5. Horizon Clarity	<i>diffuse</i>			5. Orientation						
6. Contamination risk	<i>possible</i>			6. Other comments						
7. Methods and conditions	<i>exposed in section only</i>			Draw profile overleaf						
8. Other comments										
Plan No.	Section No. <i>6.1</i>	Lgth	Width/ Diam <i>0.65m</i>	Hgt/Dpth <i>0.06m</i>						
STRATIGRAPHIC MATRIX										
[]	[]	[]	[]	[]						
			614							
			This context	611						
			610							
Earlier than	Covered by: <i>(605), (614)</i>	Contemporary with	PHYSICAL RELATIONSHIPS		Covers:					
	Filled by:		Part of:		<i>(610)</i>					
	Cut by: <i>[604]</i>		Includes:		Fill of					
	Butted by:		Same as:		Cuts:					
					Butts:					
INTERPRETATION AND DISCUSSION			Internal	External	Structural	Other				
<i>Undated deposit exposed in section only</i>										
Provisional date;										
<div style="display: flex; align-items: center;"> <div style="margin-right: 10px;">△</div> <div>Special Finds (number and type)</div> </div>										
<div style="display: flex; align-items: center;"> <div style="margin-right: 10px;">◇</div> <div>Environmental samples (number)</div> </div>			<div style="display: flex; align-items: center;"> <div style="margin-right: 10px;">Finds</div> <div style="flex-grow: 1;">Specify anything not below <input style="width: 100%;" type="text"/></div> </div>							
			None	Pot	Bone	Glass	Metal	Wood	Leather	Flint
			<input checked="" type="checkbox"/>	<input type="checkbox"/>	<input type="checkbox"/>	<input type="checkbox"/>	<input type="checkbox"/>	<input type="checkbox"/>	<input type="checkbox"/>	<input type="checkbox"/>

CONTEXT RECORDING SHEET

Cotswold Archaeology



SITE CODE: <i>ExH 13</i>	Location <i>4157 High Street</i>	Grid Ref:	Type <i>Fill</i>	Context No. <i>613</i>						
DEPOSIT			CUT							
1. Colour	<i>Mid to dark reddish brown</i>		1. Shape in plan							
2. Composition/Particle size	<i>silty clay</i>		2. Corners							
3. Compaction	<i>friable</i>		3. Sides							
4. Inclusions	<i>*1</i>		4. Base							
5. Horizon Clarity	<i>clear</i>		5. Orientation							
6. Contamination risk	<i>possible</i>		6. Other comments							
7. Methods and conditions	<i>exposed in section only</i>		Draw profile overleaf							
8. Other comments										
<i>*1 trap rubble (25-30%), waterworn pebbles (5%), heavytree stone rubble (10%), white lime mortar frags (5%), slate frags (2-3%), mid reddish orange clay (2-3%)</i>										
Plan No.	Section No. <i>6.1</i>	Lgth	Width/ Diam <i>0.30m</i>	Hgt/Dpth <i>0.32m</i>						
STRATIGRAPHIC MATRIX										
[]	[]	[]	[]	[]						
			614							
			This context	613						
			612							
Earlier than	Covered by: <i>(603), (614)</i>	Contemporary with	PHYSICAL RELATIONSHIPS		Covers: <i>(606), (607), (608), (609)</i>					
	Filled by:		Part of:	Fill of						
	Cut by: <i>[602]</i>		Includes:	[612]						
	Butted by:		Same as:	Butts:						
INTERPRETATION AND DISCUSSION			Internal	External	Structural	Other				
<i>Kill of Robber trench [612] - presence of heavytree stone would suggest late/medieval/post-medieval date.</i>										
Provisional date;										
<div style="display: flex; align-items: center;"> <div style="margin-right: 10px;">△</div> <div>Special Finds (number and type)</div> </div>										
<div style="display: flex; align-items: center;"> <div style="margin-right: 10px;">◇</div> <div>Environmental samples (number)</div> </div>			<div style="display: flex; align-items: center;"> <div style="margin-right: 10px;">Finds</div> <div style="flex-grow: 1;">Specify anything not below <input style="width: 100%;" type="text"/></div> </div>							
			None	Pot	Bone	Glass	Metal	Wood	Leather	Flint
			<input checked="" type="checkbox"/>	<input type="checkbox"/>	<input type="checkbox"/>	<input type="checkbox"/>	<input type="checkbox"/>	<input type="checkbox"/>	<input type="checkbox"/>	<input type="checkbox"/>

CONTEXT RECORDING SHEET

Cotswold Archaeology



SITE CODE: <i>ExH13</i>	Location <i>4157 High Street</i>	Grid Ref:	Type <i>Kill/Layer</i>	Context No. <i>614</i>						
DEPOSIT			CUT							
1. Colour 2. Composition/Particle size 3. Compaction 4. Inclusions 5. Horizon Clarity 6. Contamination risk 7. Methods and conditions 8. Other comments			1. Shape in plan 2. Corners 3. Sides 4. Base 5. Orientation 6. Other comments Draw profile overleaf							
<i>Mid grey silty clay friable to *1 clear possible exposed in section only</i>										
<i>*1 cbm frags (1%), charcoal flecks (1%), slate frags (5%), trap frags (5%)</i>										
Plan No.	Section No. <i>6.1</i>	Lgth	Width/ Diam <i>1.30m</i>	Hgt/Dpth <i>0.33m</i>						
STRATIGRAPHIC MATRIX										
<div style="display: flex; justify-content: space-around; align-items: center;"> <div style="border: 1px solid black; width: 30px; height: 30px; margin: 5px;"></div> <div style="border: 1px solid black; width: 30px; height: 30px; margin: 5px;"></div> <div style="border: 1px solid black; width: 30px; height: 30px; margin: 5px;"></div> <div style="border: 1px solid black; width: 30px; height: 30px; margin: 5px;"></div> <div style="border: 1px solid black; width: 30px; height: 30px; margin: 5px;"></div> <div style="border: 1px solid black; width: 30px; height: 30px; margin: 5px;"></div> <div style="border: 1px solid black; width: 30px; height: 30px; margin: 5px;"></div> <div style="border: 1px solid black; width: 30px; height: 30px; margin: 5px;"></div> <div style="border: 1px solid black; width: 30px; height: 30px; margin: 5px;"></div> <div style="border: 1px solid black; width: 30px; height: 30px; margin: 5px;"></div> <div style="border: 1px solid black; width: 30px; height: 30px; margin: 5px;"></div> </div> <p style="text-align: center;">This context <i>614</i></p> <div style="display: flex; justify-content: space-around; align-items: center;"> <div style="border: 1px solid black; width: 30px; height: 30px; margin: 5px;"></div> <div style="border: 1px solid black; width: 30px; height: 30px; margin: 5px;"></div> <div style="border: 1px solid black; width: 30px; height: 30px; margin: 5px;"></div> <div style="border: 1px solid black; width: 30px; height: 30px; margin: 5px;"></div> <div style="border: 1px solid black; width: 30px; height: 30px; margin: 5px;"></div> <div style="border: 1px solid black; width: 30px; height: 30px; margin: 5px;"></div> <div style="border: 1px solid black; width: 30px; height: 30px; margin: 5px;"></div> <div style="border: 1px solid black; width: 30px; height: 30px; margin: 5px;"></div> <div style="border: 1px solid black; width: 30px; height: 30px; margin: 5px;"></div> <div style="border: 1px solid black; width: 30px; height: 30px; margin: 5px;"></div> </div>										
Earlier than	Covered by: <i>(603), (605), (615)</i> Filled by: Cut by: <i>[602], [604]</i> Butted by:	Contemporary with	PHYSICAL RELATIONSHIPS	Later than	Covers: <i>(609), (610), (611), (613)</i> Fill of Cuts: Butts:					
INTERPRETATION AND DISCUSSION		Internal	External	Structural	Other					
<i>Probably disturbed service trench fill relating to earlier service run in High Street</i>										
Provisional date;										
<input type="checkbox"/> Special Finds (number and type)										
<input type="checkbox"/> Environmental samples (number)			Finds Specify anything not below <input style="width: 100px;" type="text"/>							
			None	Pot	Bone	Glass	Metal	Wood	Leather	Flint
			<input checked="" type="checkbox"/>	<input type="checkbox"/>	<input type="checkbox"/>	<input type="checkbox"/>	<input type="checkbox"/>	<input type="checkbox"/>	<input type="checkbox"/>	<input type="checkbox"/>

CONTEXT RECORDING SHEET

Cotswold Archaeology



SITE CODE: <i>ExH 13</i>	Location <i>4157 High Street</i>	Grid Ref:	Type <i>Kill/Layer</i>	Context No. <i>615</i>			
DEPOSIT			CUT				
1. Colour	<i>mid reddish brown</i>			1. Shape in plan			
2. Composition/Particle size	<i>silty clay</i>			2. Corners			
3. Compaction	<i>unable to compact</i>			3. Sides			
4. Inclusions	<i>* 1</i>			4. Base			
5. Horizon Clarity	<i>clear</i>			5. Orientation			
6. Contamination risk	<i>possible</i>			6. Other comments			
7. Methods and conditions	<i>exposed in section only</i>			Draw profile overleaf			
8. Other comments							
Plan No.	Section No. <i>6.1</i>	Lgth	Width/ Diam <i>1.30m</i>	Hgt/Dpth <i>0.48m</i>			
STRATIGRAPHIC MATRIX							
[]	[]	[]	[]	[]			
This context 615							
[]	[]	[]	[]	[]			
[]	[]	[]	[]	[]			
Earlier than	Covered by:	Contemporary with	PHYSICAL RELATIONSHIPS		Later than		
	<i>(601), (603), (605)</i>		Part of:				
	Filled by:		Includes:				
	Cut by:		Same as:				
<i>[602], [604]</i>	Butted by:			Covers:			
				<i>(614)</i>			
				Fill of:			
				Cuts:			
				Butts:			
INTERPRETATION AND DISCUSSION			Internal	External	Structural	Other	
<i>Reworked soil deposit through Service activity</i>							
						Provisional date;	
<input type="checkbox"/> Special Finds (number and type)							
<input type="checkbox"/> Environmental samples (number)				Finds			
				Specify anything not below <input style="width: 100px;" type="text"/>			
None	Pot	Bone	Glass	Metal	Wood	Leather	Flint
<input checked="" type="checkbox"/>	<input type="checkbox"/>	<input type="checkbox"/>	<input type="checkbox"/>	<input type="checkbox"/>	<input type="checkbox"/>	<input type="checkbox"/>	<input type="checkbox"/>

CONTEXT RECORDING SHEET

Cotswold Archaeology



SITE CODE: <i>ExH 13</i>	Location <i>4157 High Street</i>	Grid Ref:	Type <i>Layer</i>	Context No. <i>616</i>						
DEPOSIT			CUT							
1. Colour <i>mid to dark blackish brown</i> 2. Composition/Particle size <i>silty clay</i> 3. Compaction <i>friable</i> 4. Inclusions <i>*1</i> 5. Horizon Clarity <i>clear</i> 6. Contamination risk <i>possible</i> 7. Methods and conditions <i>exposed in section only</i> 8. Other comments			1. Shape in plan 2. Corners 3. Sides 4. Base 5. Orientation 6. Other comments Draw profile overleaf							
<i>*1 oyster frags (1%), slate frags (2-3%), mortar flecks (2-3%)</i>										
Plan No.	Section No. <i>6-2</i>	Lgth	Width/ Diam <i>0.69m</i>	Hgt/Dpth <i>0.30m</i>						
STRATIGRAPHIC MATRIX										
<div style="display: flex; justify-content: space-around; align-items: center;"> <div style="border: 1px solid black; width: 30px; height: 30px; margin: 5px;"></div> <div style="border: 1px solid black; width: 30px; height: 30px; margin: 5px;"></div> <div style="border: 1px solid black; width: 30px; height: 30px; margin: 5px;"></div> <div style="border: 1px solid black; width: 30px; height: 30px; margin: 5px;"></div> <div style="border: 1px solid black; width: 30px; height: 30px; margin: 5px; text-align: center;"><i>617</i></div> <div style="border: 1px solid black; width: 30px; height: 30px; margin: 5px;"></div> <div style="border: 1px solid black; width: 30px; height: 30px; margin: 5px;"></div> <div style="border: 1px solid black; width: 30px; height: 30px; margin: 5px;"></div> <div style="border: 1px solid black; width: 30px; height: 30px; margin: 5px;"></div> <div style="border: 1px solid black; width: 30px; height: 30px; margin: 5px;"></div> <div style="border: 1px solid black; width: 30px; height: 30px; margin: 5px;"></div> </div> <p style="text-align: center;">This context <i>616</i></p>										
Earlier than	Covered by: <i>(617), (620)</i>	Contemporary with	PHYSICAL RELATIONSHIPS		Later than					
	Filled by:		Part of:			Covers:				
	Cut by: <i>[619]</i>		Includes:			Fill of:				
	Butted by:		Same as:			Cuts:				
INTERPRETATION AND DISCUSSION			Internal	External	Structural	Other				
<i>Undated deposit exposed in section only</i>										
					Provisional date;					
<div style="display: flex; align-items: center;"> <div style="border: 1px solid black; width: 20px; height: 20px; margin-right: 5px;"></div> <div>Special Finds (number and type)</div> </div>										
<div style="display: flex; align-items: center;"> <div style="border: 1px solid black; width: 20px; height: 20px; margin-right: 5px;"></div> <div>Environmental samples (number)</div> </div>			Finds Specify anything not below <input style="width: 100px;" type="text"/>							
			None	Pot	Bone	Glass	Metal	Wood	Leather	Flint
			<input checked="" type="checkbox"/>	<input type="checkbox"/>	<input type="checkbox"/>	<input type="checkbox"/>	<input type="checkbox"/>	<input type="checkbox"/>	<input type="checkbox"/>	<input type="checkbox"/>

CONTEXT RECORDING SHEET

Cotswold Archaeology



SITE CODE: <i>ExH13</i>	Location <i>4157 High Street</i>	Grid Ref:	Type <i>Layer</i>	Context No. <i>618</i>						
DEPOSIT			CUT							
1. Colour 2. Composition/Particle size 3. Compaction 4. Inclusions 5. Horizon Clarity 6. Contamination risk 7. Methods and conditions 8. Other comments	<i>Mid to dark reddish-brown silty clay friable to compact *1 clear possible exposed in section only</i>		1. Shape in plan 2. Corners 3. Sides 4. Base 5. Orientation 6. Other comments Draw profile overleaf							
<i>*1 cbm frags (1%), animal bone (1%), gravel (1%), charcoal flecks (1%), mortar flecks (1%), slate frags (1%)</i>										
Plan No.	Section No. <i>6-2</i>	Lgth	Width/ Diam <i>1.28m</i>	Hgt/Dpth <i>0.80m</i>						
STRATIGRAPHIC MATRIX										
<div style="display: flex; justify-content: space-around; align-items: center;"> <div style="border: 1px solid black; width: 30px; height: 30px; margin: 5px;"></div> <div style="border: 1px solid black; width: 30px; height: 30px; margin: 5px;"></div> <div style="border: 1px solid black; width: 30px; height: 30px; margin: 5px;"></div> <div style="border: 1px solid black; width: 30px; height: 30px; margin: 5px;"></div> <div style="border: 1px solid black; width: 30px; height: 30px; margin: 5px;"></div> <div style="border: 1px solid black; width: 30px; height: 30px; margin: 5px;"></div> <div style="border: 1px solid black; width: 30px; height: 30px; margin: 5px;"></div> <div style="border: 1px solid black; width: 30px; height: 30px; margin: 5px;"></div> <div style="border: 1px solid black; width: 30px; height: 30px; margin: 5px;"></div> <div style="border: 1px solid black; width: 30px; height: 30px; margin: 5px;"></div> <div style="border: 1px solid black; width: 30px; height: 30px; margin: 5px;"></div> </div> <p style="text-align: center;">This context <i>618</i></p> <div style="display: flex; justify-content: space-around; align-items: center;"> <div style="border: 1px solid black; width: 30px; height: 30px; margin: 5px;"></div> <div style="border: 1px solid black; width: 30px; height: 30px; margin: 5px;"></div> <div style="border: 1px solid black; width: 30px; height: 30px; margin: 5px;"></div> <div style="border: 1px solid black; width: 30px; height: 30px; margin: 5px;"></div> <div style="border: 1px solid black; width: 30px; height: 30px; margin: 5px;"></div> <div style="border: 1px solid black; width: 30px; height: 30px; margin: 5px;"></div> <div style="border: 1px solid black; width: 30px; height: 30px; margin: 5px;"></div> <div style="border: 1px solid black; width: 30px; height: 30px; margin: 5px;"></div> <div style="border: 1px solid black; width: 30px; height: 30px; margin: 5px;"></div> <div style="border: 1px solid black; width: 30px; height: 30px; margin: 5px;"></div> <div style="border: 1px solid black; width: 30px; height: 30px; margin: 5px;"></div> </div>										
Earlier than	Covered by: <i>(620), (601)</i> Filled by:	Contemporary with	PHYSICAL RELATIONSHIPS	Later than	Covers: <i>(617)</i> Fill of					
	Cut by: <i>[619]</i> Butted by:		Part of:		Fill of					
			Includes:		Cuts:					
			Same as:		Butts:					
INTERPRETATION AND DISCUSSION			Internal	External	Structural	Other				
<i>Probable disturbed service trench fill</i>										
Provisional date;										
<div style="display: flex; align-items: center;"> <div style="border: 1px solid black; width: 20px; height: 20px; margin-right: 5px;"></div> <div>Special Finds (number and type)</div> </div>										
<div style="display: flex; align-items: center;"> <div style="border: 1px solid black; width: 20px; height: 20px; margin-right: 5px;"></div> <div>Environmental samples (number)</div> </div>			<div style="display: flex; align-items: center;"> <div style="margin-right: 10px;">Finds</div> <div style="border: 1px solid black; flex-grow: 1; padding: 2px;">Specify anything not below</div> </div>							
			None	Pot	Bone	Glass	Metal	Wood	Leather	Flint
			<input checked="" type="checkbox"/>	<input type="checkbox"/>	<input type="checkbox"/>	<input type="checkbox"/>	<input type="checkbox"/>	<input type="checkbox"/>	<input type="checkbox"/>	<input type="checkbox"/>

CONTEXT RECORDING SHEET

Cotswold Archaeology



SITE CODE: <i>EXH 13</i>	Location <i>4157 High Street</i>	Grid Ref:	Type <i>layer</i>	Context No. <i>705</i>						
DEPOSIT			CUT							
1. Colour	<i>Mid brownish red</i>			1. Shape in plan						
2. Composition/Particle size	<i>silty clay</i>			2. Corners						
3. Compaction	<i>strong to compact</i>			3. Sides						
4. Inclusions	<i>charcoal flecks (1%)</i>			4. Base						
5. Horizon Clarity	<i>clear</i>			5. Orientation						
6. Contamination risk	<i>possible</i>			6. Other comments						
7. Methods and conditions	<i>exposed in section only</i>			Draw profile overleaf						
8. Other comments										
Plan No.	Section No. <i>7.1</i>	Lgth	Width/ Diam	Hgt/Dpth <i>0.10m</i>						
STRATIGRAPHIC MATRIX										
<div style="display: flex; justify-content: space-around; align-items: center;"> <div style="border: 1px solid black; width: 30px; height: 30px; margin: 2px;"></div> <div style="border: 1px solid black; width: 30px; height: 30px; margin: 2px;"></div> <div style="border: 1px solid black; width: 30px; height: 30px; margin: 2px;"></div> <div style="border: 1px solid black; width: 30px; height: 30px; margin: 2px;"></div> <div style="border: 1px solid black; width: 30px; height: 30px; margin: 2px; text-align: center;"><i>704</i></div> <div style="border: 1px solid black; width: 30px; height: 30px; margin: 2px;"></div> <div style="border: 1px solid black; width: 30px; height: 30px; margin: 2px;"></div> <div style="border: 1px solid black; width: 30px; height: 30px; margin: 2px;"></div> <div style="border: 1px solid black; width: 30px; height: 30px; margin: 2px;"></div> <div style="border: 1px solid black; width: 30px; height: 30px; margin: 2px;"></div> <div style="border: 1px solid black; width: 30px; height: 30px; margin: 2px;"></div> </div> <p style="text-align: center; margin-top: 5px;">This context <i>705</i></p>										
Earlier than	Covered by:	Contemporary with	PHYSICAL RELATIONSHIPS		Later than					
	<i>(704)</i> Filled by:		Part of:	Covers:						
	Cut by:		Includes:	Fill of:						
	Butted by:		Same as:	Cuts:						
				Butts:						
INTERPRETATION AND DISCUSSION			Internal	External	Structural	Other				
<i>Probable late Roman deposit</i>										
			Provisional date;							
<div style="display: flex; align-items: center;"> <div style="margin-right: 10px;">△</div> Special Finds (number and type) </div>										
<div style="display: flex; align-items: center;"> <div style="margin-right: 10px;">◇</div> Environmental samples (number) </div>			Finds							
			Specify anything not below <i>cbm</i>							
			None	Pot	Bone	Glass	Metal	Wood	Leather	Flint
			<input type="checkbox"/>	<input type="checkbox"/>	<input type="checkbox"/>	<input type="checkbox"/>	<input type="checkbox"/>	<input type="checkbox"/>	<input type="checkbox"/>	<input type="checkbox"/>

CONTEXT RECORDING SHEET

Cotswold Archaeology



SITE CODE: <i>EXH 13</i>	Location <i>4157 High Street</i>	Grid Ref:	Type <i>Layer</i>	Context No. <i>805</i>						
DEPOSIT			CUT							
1. Colour	<i>mid to dark brown</i>		1. Shape in plan							
2. Composition/Particle size	<i>silty clay</i>		2. Corners							
3. Compaction	<i>variable</i>		3. Sides							
4. Inclusions	<i>*1</i>		4. Base							
5. Horizon Clarity	<i>clear</i>		5. Orientation							
6. Contamination risk	<i>possible</i>		6. Other comments							
7. Methods and conditions	<i>exposed in section only</i>		Draw profile overleaf							
8. Other comments										
<i>*1 oyster shell fragments (1%), mortar flecks (1%), trap frags (2-3%)</i>										
Plan No.	Section No. <i>8.1</i>	Lgth	Width/ Diam	Hgt/Dpth <i>0.30m</i>						
STRATIGRAPHIC MATRIX										
803										
This context 805										
	806									
Earlier than	Covered by: <i>(802)</i>	Contemporary with	PHYSICAL RELATIONSHIPS		Covers:					
	Filled by:		Part of:		<i>(806), (807)</i>					
	Cut by:		Includes:		Fill of					
	Butted by: <i>[803]</i>		Same as:		Cuts:					
					Butts:					
INTERPRETATION AND DISCUSSION			Internal	External	Structural	Other				
<i>Probable early post-Roman accumulated soil following reduction/abandonment of activity within city</i>										
						Provisional date;				
<div style="display: flex; align-items: center;"> <div style="border: 1px solid black; width: 20px; height: 20px; margin-right: 5px;"></div> <div>Special Finds (number and type)</div> </div>										
<div style="display: flex; align-items: center;"> <div style="border: 1px solid black; width: 20px; height: 20px; margin-right: 5px;"></div> <div>Environmental samples (number)</div> </div>			Finds Specify anything not below <input style="width: 100px;" type="text"/>							
			None	Pot	Bone	Glass	Metal	Wood	Leather	Flint
			<input checked="" type="checkbox"/>	<input type="checkbox"/>	<input type="checkbox"/>	<input type="checkbox"/>	<input type="checkbox"/>	<input type="checkbox"/>	<input type="checkbox"/>	<input type="checkbox"/>

CONTEXT RECORDING SHEET

Cotswold Archaeology



SITE CODE: <i>EXH 13</i>	Location <i>4157 High Street</i>	Grid Ref:	Type <i>Layer</i>	Context No. <i>806</i>						
DEPOSIT			CUT							
1. Colour 2. Composition/Particle size 3. Compaction 4. Inclusions 5. Horizon Clarity 6. Contamination risk 7. Methods and conditions 8. Other comments			1. Shape in plan 2. Corners 3. Sides 4. Base 5. Orientation 6. Other comments Draw profile overleaf							
<i>frag rubble clear possible disturbed by machine</i>										
Plan No.	Section No. <i>8.1</i>	Lgth	Width/ Diam	Hgt/Dpth <i>0.10m</i>						
STRATIGRAPHIC MATRIX										
<div style="display: flex; justify-content: space-around; align-items: center;"> <div style="border: 1px solid black; padding: 5px; margin: 2px;">805</div> <div style="border: 1px solid black; padding: 5px; margin: 2px;">806</div> <div style="border: 1px solid black; padding: 5px; margin: 2px;">807</div> </div> <p style="text-align: center;">This context 806</p>										
Earlier than	Covered by: <i>(802), (805)</i> Filled by:	Contemporary with	PHYSICAL RELATIONSHIPS	Later than	Covers: <i>(807)</i> Fill of:					
	Cut by: <i>[803]</i>		Part of:		Cuts:					
	Butted by:		Includes:		Butts:					
			Same as:							
INTERPRETATION AND DISCUSSION			Internal	External	Structural	Other				
<i>Volcanic frag rubble overlying dark soil horizon. Probably relating to demolition of Roman buildings in the late Roman/early post-Roman period</i>										
Provisional date;										
<input type="checkbox"/> Special Finds (number and type)										
<input type="checkbox"/> Environmental samples (number)			Finds Specify anything not below <input style="width: 100px;" type="text"/>							
			None	Pot	Bone	Glass	Metal	Wood	Leather	Flint
			<input checked="" type="checkbox"/>	<input type="checkbox"/>	<input type="checkbox"/>	<input type="checkbox"/>	<input type="checkbox"/>	<input type="checkbox"/>	<input type="checkbox"/>	<input type="checkbox"/>

CONTEXT RECORDING SHEET

Cotswold Archaeology



SITE CODE: <i>ExH 13</i>	Location <i>4157 High Street</i>	Grid Ref:	Type <i>Lager</i>	Context No. <i>807</i>						
DEPOSIT			CUT							
1. Colour 2. Composition/Particle size 3. Compaction 4. Inclusions 5. Horizon Clarity 6. Contamination risk 7. Methods and conditions 8. Other comments			1. Shape in plan 2. Corners 3. Sides 4. Base 5. Orientation 6. Other comments Draw profile overleaf							
<i>dark blackish brown</i> <i>silty clay</i> <i>friable</i> <i>*1</i> <i>clear</i> <i>possible</i> <i>in plan and section only</i>										
<i>*1 slate frags (1%), trap frags (2-3%), charcoal flecks (1%)</i>										
Plan No. <i>8.2</i>	Section No. <i>8.1</i>	Lgth	Width/ Diam	Hgt/Dpth <i>0.15+</i>						
STRATIGRAPHIC MATRIX										
<div style="display: flex; justify-content: space-around; align-items: center;"> <div style="border: 1px solid black; width: 30px; height: 30px; margin: 5px;"></div> <div style="border: 1px solid black; width: 30px; height: 30px; margin: 5px;"></div> <div style="border: 1px solid black; width: 30px; height: 30px; margin: 5px;"></div> <div style="border: 1px solid black; width: 30px; height: 30px; margin: 5px;"></div> <div style="border: 1px solid black; width: 30px; height: 30px; margin: 5px;"></div> <div style="border: 1px solid black; width: 30px; height: 30px; margin: 5px;"></div> <div style="border: 1px solid black; width: 30px; height: 30px; margin: 5px;"></div> <div style="border: 1px solid black; width: 30px; height: 30px; margin: 5px;"></div> <div style="border: 1px solid black; width: 30px; height: 30px; margin: 5px;"></div> <div style="border: 1px solid black; width: 30px; height: 30px; margin: 5px;"></div> <div style="border: 1px solid black; width: 30px; height: 30px; margin: 5px;"></div> </div> <p style="text-align: center; margin: 10px 0;">This context <i>807</i></p>										
Earlier than	Covered by: <i>(802), (805), (806)</i>	Contemporary with	PHYSICAL RELATIONSHIPS Part of: Includes: Same as:	Later than	Covers: Fill of: Cuts: Butts:					
	Cut by: <i>[803]</i>									
	Butted by:									
INTERPRETATION AND DISCUSSION			Internal	External	Structural	Other				
<i>Late/post-Roman dark soil horizon</i>										
			Provisional date;							
<div style="display: flex; align-items: center;"> <div style="border: 1px solid black; width: 20px; height: 20px; margin-right: 5px;"></div> <div>Special Finds (number and type)</div> </div>										
<div style="display: flex; align-items: center;"> <div style="border: 1px solid black; width: 20px; height: 20px; margin-right: 5px;"></div> <div>Environmental samples (number)</div> </div>			Finds Specify anything not below <input style="width: 100px;" type="text"/>							
			None	Pot	Bone	Glass	Metal	Wood	Leather	Flint
			<input checked="" type="checkbox"/>	<input type="checkbox"/>	<input type="checkbox"/>	<input type="checkbox"/>	<input type="checkbox"/>	<input type="checkbox"/>	<input type="checkbox"/>	<input type="checkbox"/>

CONTEXT RECORDING SHEET

Cotswold Archaeology



SITE CODE: <i>Ex 13</i>	Location <i>4157 High Street</i>	Grid Ref:	Type <i>Layer</i>	Context No. <i>904</i>	
DEPOSIT			CUT		
1. Colour	<i>dark blackish brown</i>			1. Shape in plan	
2. Composition/Particle size	<i>clayey silt</i>			2. Corners	
3. Compaction	<i>friable</i>			3. Sides	
4. Inclusions	<i>*1</i>			4. Base	
5. Horizon Clarity	<i>clear</i>			5. Orientation	
6. Contamination risk	<i>possible</i>			6. Other comments	
7. Methods and conditions	<i>in plan only</i>			Draw profile overleaf	
8. Other comments					
<i>*1 charcoal flecks (1%), animal bone (1%), mid reddish brown sand (2-3%)</i>					
Plan No. <i>9.1</i>	Section No. <i>9.2</i>	Lgth <i>0.80m</i>	Width/ Diam <i>0.34m</i>	Hgt/Dpth	
STRATIGRAPHIC MATRIX					
[]	[]	[]	[]	[]	
This context <i>904</i>			[]	[]	
[]	[]	[]	[]	[]	
Earlier than	Covered by: <i>(905), (907), (903)</i>	Contemporary with	PHYSICAL RELATIONSHIPS		Covers:
	Filled by:		Part of:		Fill of
	Cut by:		Includes:		Cuts:
	Butted by:		Same as:		Butts:
INTERPRETATION AND DISCUSSION			Internal	External	Structural
<i>dark soil layer containing 4 shards of black burnish ware. Underlying wall 907 and construction/deposition deposit 905. Probably mid to late Roman civil in date.</i>					
					Provisional date;
<div style="display: flex; align-items: center;"> <div style="margin-right: 10px;">△</div> <div>Special Finds (number and type)</div> </div>					
<div style="display: flex; align-items: center;"> <div style="margin-right: 10px;">◇</div> <div>Environmental samples (number)</div> </div>			<div style="display: flex; align-items: center;"> <div style="margin-right: 10px;">Finds</div> <div style="flex-grow: 1;">Specify anything not below <input style="width: 100px;" type="text"/></div> </div>		
None <input type="checkbox"/>		Pot <input checked="" type="checkbox"/>		Bone <input type="checkbox"/>	
Glass <input type="checkbox"/>		Metal <input type="checkbox"/>		Wood <input type="checkbox"/>	
Leather <input type="checkbox"/>		Flint <input type="checkbox"/>			

CONTEXT RECORDING SHEET

Cotswold Archaeology



SITE CODE: <i>ExH 13</i>	Location <i>4157 High Street</i>	Grid Ref:	Type <i>Layer</i>	Context No. <i>905</i>																																		
DEPOSIT			CUT																																			
1. Colour 2. Composition/Particle size 3. Compaction 4. Inclusions 5. Horizon Clarity 6. Contamination risk 7. Methods and conditions 8. Other comments	<i>Mid reddish brown silty clay friable *1 clear possible in plan only</i>			1. Shape in plan 2. Corners 3. Sides 4. Base 5. Orientation 6. Other comments Draw profile overleaf																																		
<i>*1 frog rubble and fragments (5%), white lime mortar (10-15%), charcoal flecks (1%)</i>																																						
Plan No. <i>9.1</i>	Section No.	Lgth <i>0.84m</i>	Width/ Diam <i>0.55m</i>	Hgt/Dpth																																		
STRATIGRAPHIC MATRIX																																						
<table border="1" style="width: 100%; height: 100px;"> <tr> <td style="width: 10%;"></td><td style="width: 10%;"></td><td style="width: 10%;"></td><td style="width: 10%;"></td><td style="width: 10%; text-align: center;"><i>903</i></td><td style="width: 10%;"></td><td style="width: 10%;"></td><td style="width: 10%;"></td><td style="width: 10%;"></td><td style="width: 10%;"></td><td style="width: 10%;"></td> </tr> <tr> <td colspan="5" style="text-align: center;">This context</td> <td style="width: 10%; text-align: center;"><i>905</i></td> <td colspan="5"></td> </tr> <tr> <td style="width: 10%;"></td><td style="width: 10%;"></td><td style="width: 10%;"></td><td style="width: 10%;"></td><td style="width: 10%;"></td><td style="width: 10%; text-align: center;"><i>906</i></td><td style="width: 10%;"></td><td style="width: 10%;"></td><td style="width: 10%;"></td><td style="width: 10%;"></td><td style="width: 10%;"></td> </tr> </table>					<i>903</i>							This context					<i>905</i>											<i>906</i>										
				<i>903</i>																																		
This context					<i>905</i>																																	
					<i>906</i>																																	
Earlier than	Covered by: <i>(903)</i> Filled by: Cut by: Butted by:	Contemporary with	PHYSICAL RELATIONSHIPS Part of: Includes: Same as:	Later than	Covers: <i>(904), (906)</i> Fill of: Cuts: Butts:																																	
INTERPRETATION AND DISCUSSION			Internal	External	Structural	Other																																
<i>Construction/demolition deposit, relationship with wall 907 uncertain</i>																																						
					Provisional date;																																	
<div style="display: flex; align-items: flex-start;"> <div style="margin-right: 20px;"> <p>△ Special Finds (number and type)</p> </div> <div> <p>◇ Environmental samples (number)</p> </div> </div>																																						
			Finds Specify anything not below <input style="width: 100px;" type="text"/>																																			
			None	Pot	Bone	Glass	Metal	Wood	Leather	Flint																												
			<input checked="" type="checkbox"/>	<input type="checkbox"/>	<input type="checkbox"/>	<input type="checkbox"/>	<input type="checkbox"/>	<input type="checkbox"/>	<input type="checkbox"/>	<input type="checkbox"/>																												

CONTEXT RECORDING SHEET

Cotswold Archaeology



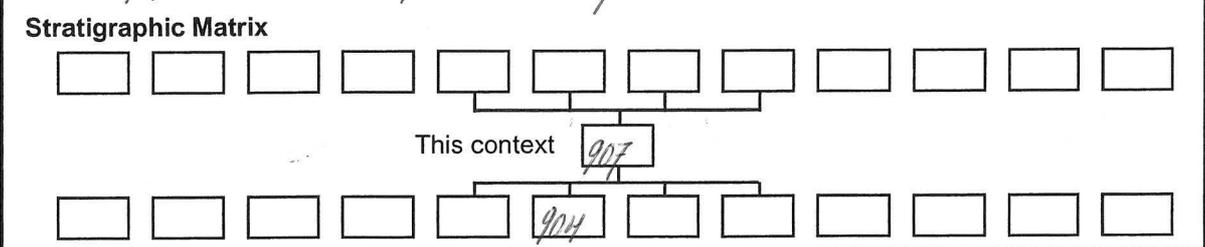
SITE CODE: <i>Ex4 13</i>	Location <i>4157 High Street</i>	Grid Ref:	Type <i>Layer</i>	Context No. <i>906</i>							
DEPOSIT			CUT								
1. Colour <i>dark reddish brown</i>	2. Composition/Particle size <i>silty clay</i>		3. Compaction <i>fragile</i>								
4. Inclusions <i>slate frags (1%), charcoal flecks (1%)</i>	5. Horizon Clarity <i>clear</i>		6. Contamination risk <i>possible</i>								
7. Methods and conditions <i>in plan only</i>	8. Other comments		1. Shape in plan								
			2. Corners								
			3. Sides								
			4. Base								
			5. Orientation								
			6. Other comments								
Draw profile overleaf											
Plan No. <i>91</i>	Section No.	Lgth <i>0.34 m</i>	Width/ Diam <i>0.16 m</i>	Hgt/Dpth							
STRATIGRAPHIC MATRIX											
<input type="checkbox"/>	<input type="checkbox"/>	<input type="checkbox"/>	<input type="checkbox"/>	<input type="checkbox"/>	<input type="checkbox"/>	<input type="checkbox"/>	<input type="checkbox"/>	<input type="checkbox"/>	<input type="checkbox"/>	<input type="checkbox"/>	<input type="checkbox"/>
This context <i>906</i>											
<input type="checkbox"/>	<input type="checkbox"/>	<input type="checkbox"/>	<input type="checkbox"/>	<input type="checkbox"/>	<input type="checkbox"/>	<input type="checkbox"/>	<input type="checkbox"/>	<input type="checkbox"/>	<input type="checkbox"/>	<input type="checkbox"/>	<input type="checkbox"/>
Earlier than	Covered by: <i>(905), (903)</i>	Contemporary with	PHYSICAL RELATIONSHIPS			Later than	Covers:				
	Filled by:		Part of:	Fill of							
	Cut by:		Includes:	Cuts:							
	Butted by:		Same as:	Butts:							
INTERPRETATION AND DISCUSSION			Internal	External	Structural	Other					
<i>Undated soil deposit</i>											
Provisional date;											
<input type="checkbox"/> Special Finds (number and type)											
<input type="checkbox"/> Environmental samples (number)			Finds Specify anything not below <input style="width: 100px;" type="text"/>								
			None	Pot	Bone	Glass	Metal	Wood	Leather	Flint	
			<input checked="" type="checkbox"/>	<input type="checkbox"/>	<input type="checkbox"/>	<input type="checkbox"/>	<input type="checkbox"/>	<input type="checkbox"/>	<input type="checkbox"/>	<input type="checkbox"/>	

MASONRY RECORDING SHEET

Site Code: ExH 13 Location: 4157 High Street
 Grid Ref: Structure No: Context No: 907

Wall :	
1. Materials	<i>Volcanic trap</i>
2. Size of materials	<i>12-30cm long, 12-16cm wide and 12-14cm high</i>
3. Stone finish/ coursing	<i>rubble</i>
4. Brick bond	<i>na</i>
5. Form	<i>NW-SE linear</i>
6. Direction of face(s)	<i>na</i>
7. Bonding material	<i>na</i>
8. Other comments	<i>mid reddish-brown clay</i>

Plan No: 9.1 Section No: 9.2 Lgth: 0.70+ Width: 0.70+ Hgt/Dpth: 0.12m



Physical relationships

Earlier	Covered by:	Contemporary	Part of:	Later than	Covers:
	Cut by:		Includes:		Cuts:
	Butted by:		Same as:		Butts:

(903) *(904)*

Interpretation and discussion: Internal External

NW-SE aligned rubble wall foundation. Probably mid to late Roman civil in date

Provisional date:

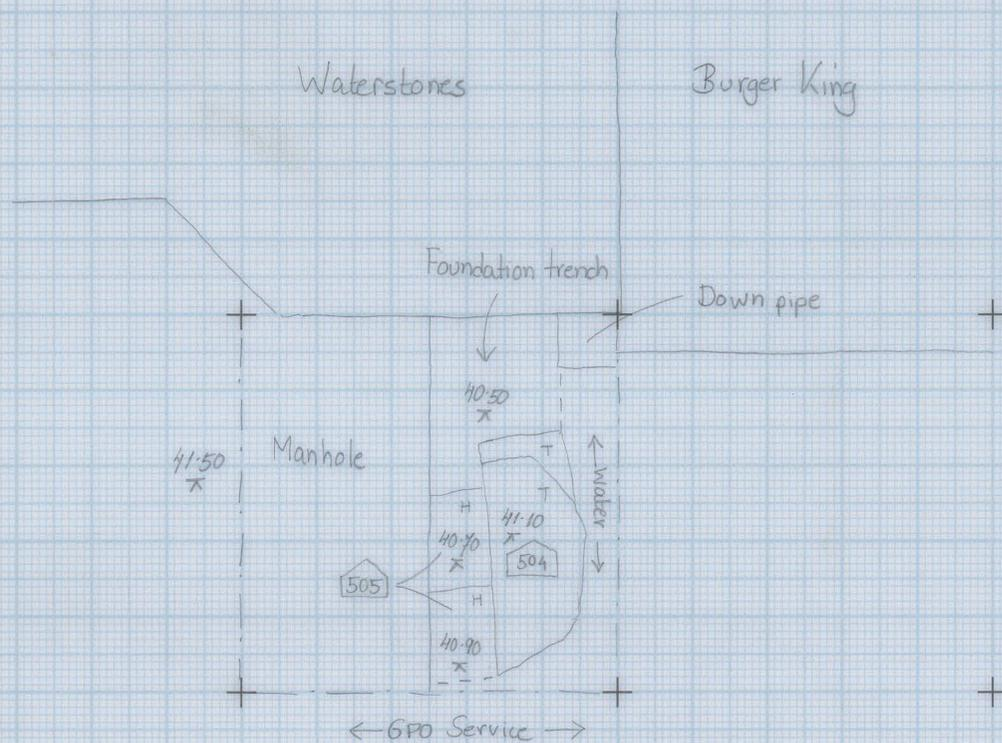
Samples:

Petrological:	Regular bricks:
Mortar:	Other bricks:
Finds: (specify)	Worked stone:





Cotswold
Archaeology



TITLE

Plan of Tr 5

Scale

1:20

Drawn by

MS

Date

5-2-13

Site Code

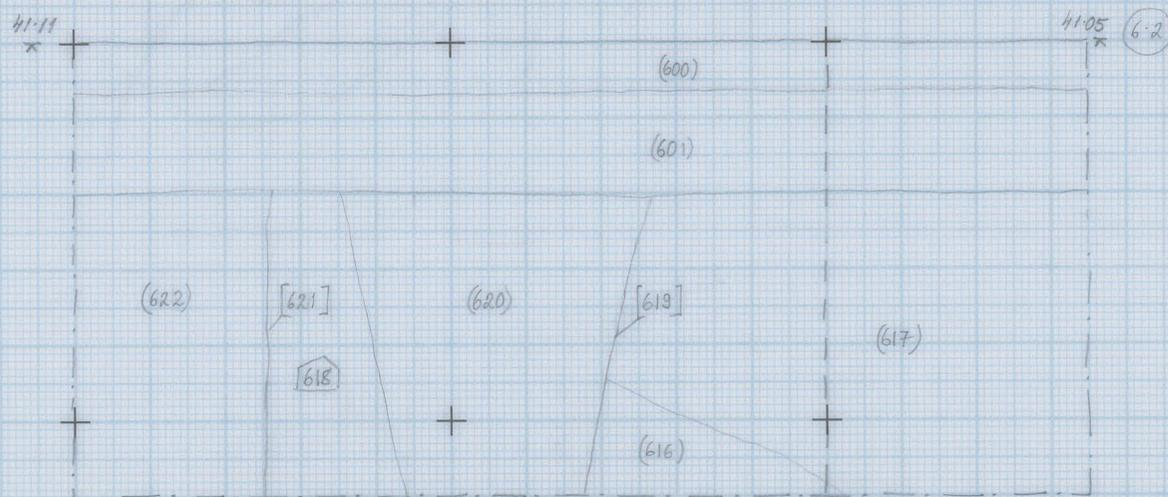
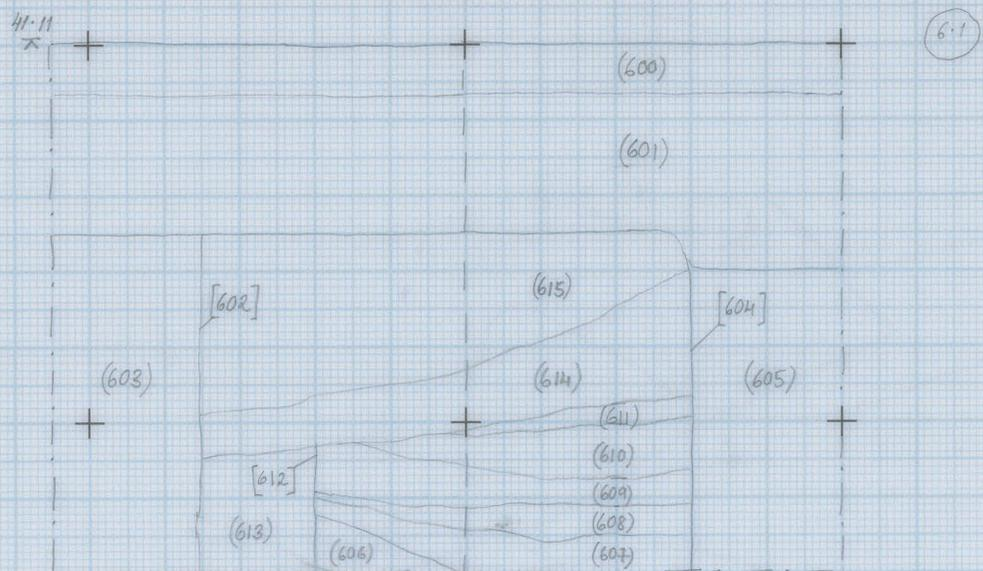
EXH 13

Dwg No

5.1



Cotswold
Archaeology



TITLE

Sections through
Trench 6

Scale

1:20

Drawn by

MS

Date

7.2.13

Site Code

EXH 13

Dwg No

6.1 & 6.2



Cotswold
Archaeology



TITLE
Section and
Plan Tr 7

Scale
1:20

Drawn by
MK


Date
10-2-13

Site Code
EXH 13

Dwg No
7.1 & 7.2



Cotswold
Archaeology



TITLE
Section and
Plan Tr 8

Scale
1:20

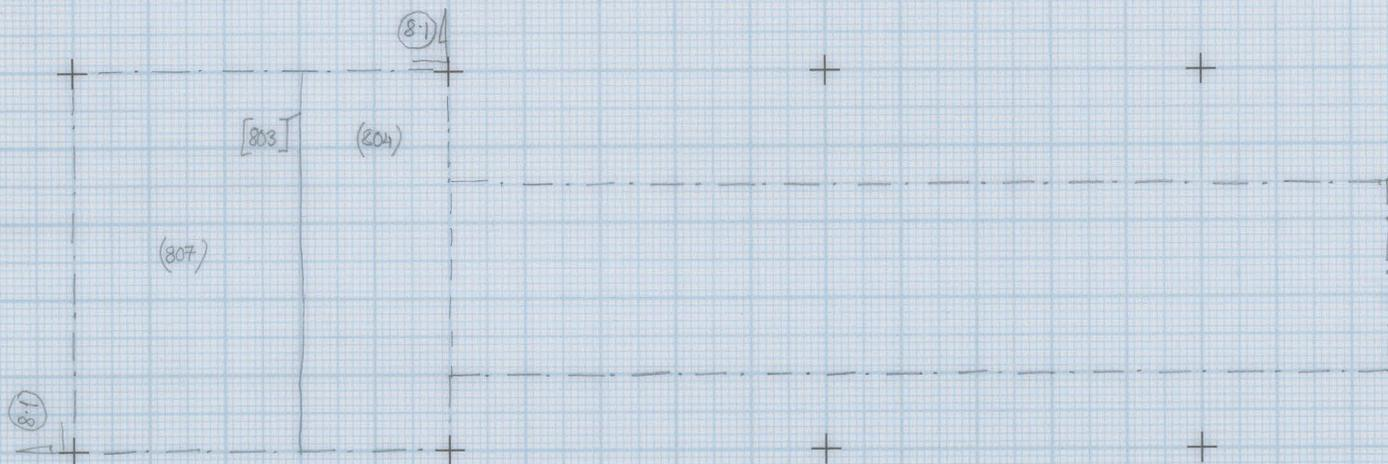
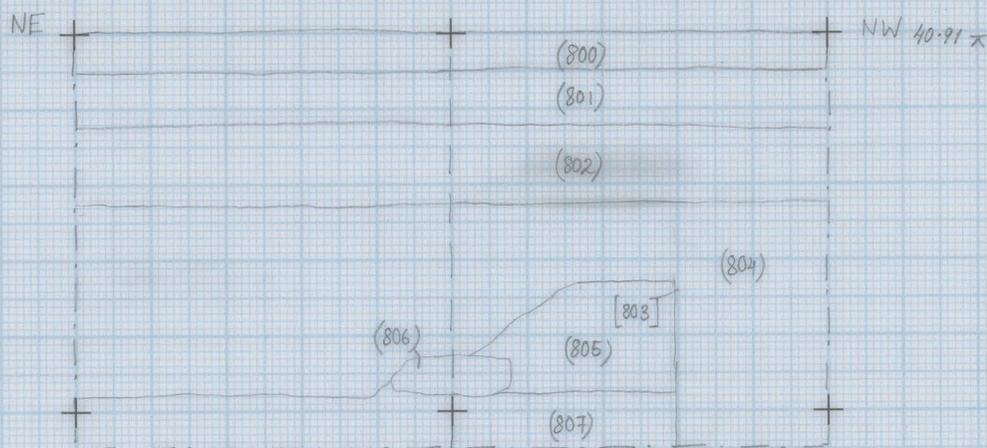
Drawn by
MS

Date
18-2-13

Site Code
EXH 13

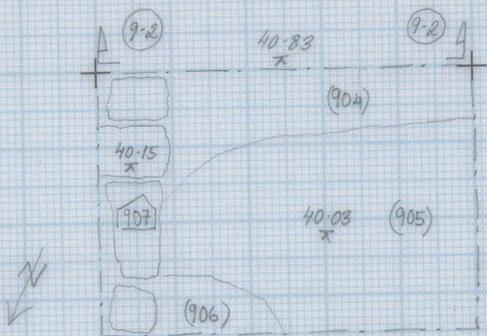
Dwg No
8.1 & 8.2

EXH 13
Section 8.1
1:20
MS

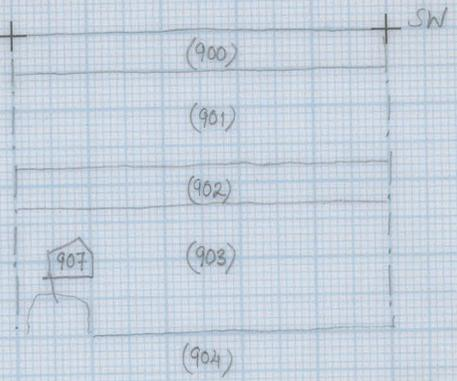


EXH 13
Plan 8.2
1:20
MS

EXH 13
Plan 9-1
1:20
MS



40-83
NE
x



EXH 13
Section 9-2
1:20
MS



Cotswold
Archaeology

TITLE
Plan and
Section Tr 9

Scale
1:20

Drawn by
MS

Date
18-2-13

Site Code
EXH 13

Dwg No
9-189-2