



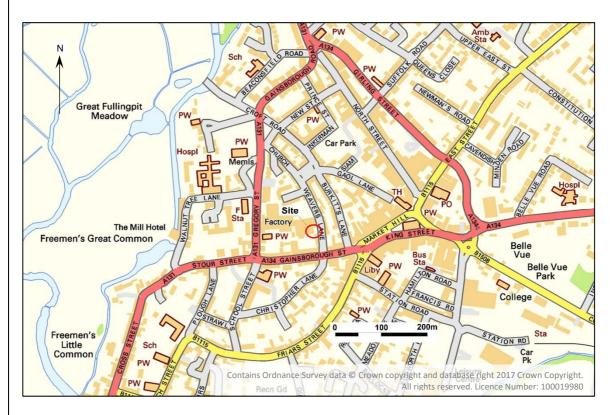
## ARCHAEOLOGICAL MONITORING REPORT

SACIC REPORT No. 2017/80	
Gainsborough's House,	Parish: Sudbury
Sudbury	Planning Application no.: N/A
SUY 164	OASIS no. suffolka1-295947
Address: Gainsborough's House,	Grid reference: TL 8723 4131
Weavers Lane,	Number of site visits: 1
Sudbury,	D ( 5 : 11 401) A ( 10047
Suffolk.	Date of visits: 18th August 2017

#### What was seen:

Two small test pits were opened on land off Weavers Lane, Sudbury, to the rear of Gainsborough's House, in advance of a proposed new building.

# Location Map:



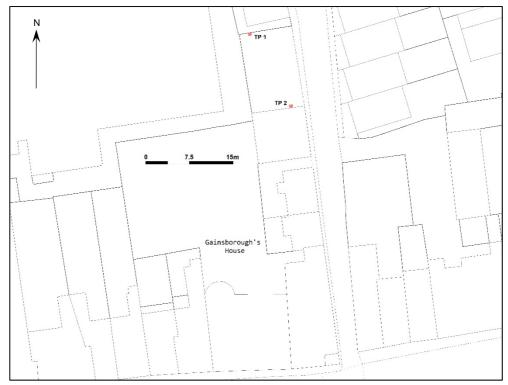


Figure 2. Location of monitored test pits

### Results:

Two test pits measuring approximately 0.5m x 0.5m were excavated against buildings adjacent to vacant land at the rear of Gainsborough's House, in order to establish the depth of the footings present. This work was monitored by an attending archaeologist in order to record the nature of the deposits exposed. Each was cut through tarmac and associated concrete and/or rubble sub-base *c*.0.25m thick, below which was a dark brown loamy sand containing Victorian/20th century brick, slate and mortar fragments. In Test Pit 1, a service pipe was encountered at a depth of 0.75m and the total excavated depth was 0.96m.

In Test Pit 2, the same dark brown material was present under the tarmac but had a much higher water content. At 0.27m deep, a deposit of rough concrete mixed with brick fragments, pebbles and post-medieval tile was noted throughout the northern half of the pit. It was not clear whether this was associated with a former E-W wall or some other structure. The pit was excavated to a depth of *c*.0.6m after which a probe was used to determine the depth of the footing. No pre-modern deposits was observed in either test pit.

Rec	orded by: Linzi Everett	Date: 01-09-2017



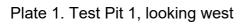




Plate 2. Test Pit 1, looking north



Plate 3. Test Pit 2, looking east



Plate 4. Test Pit 2, looking south

#### OASIS ID: suffolka1-295947

**Project details** 

Project name SUY 164 Gainsborough's House, Sudbury

Short description of the project Monitoring of two 0.5m x 0.5m test holes to the rear of

Gainsborough's House.

Project dates Start: 18-08-2017 End: 08-03-2018

Previous/future work No / Not known

Any associated project

reference codes

SUY 164 - Sitecode

Type of project Recording project

Site status Local Authority Designated Archaeological Area

Current Land use Other 15 - Other

Monument type WALL Post Medieval

Significant Finds N/A None

Investigation type "Watching Brief"

Prompt Direction from Local Planning Authority - PPS

**Project location** 

Country England

Site location SUFFOLK BABERGH SUDBURY SUY 164 Gainsborough's House

Study area 50 Square metres

Site coordinates TL 8723 4131 52.038041411547 0.730123858102 52 02 16 N 000

43 48 E Point

Height OD / Depth Min: 29m Max: 30m

**Project creators** 

Name of Organisation Suffolk Archaeology CIC

Project brief originator Local Planning Authority (with/without advice from County/District

Archaeologist)

Project design originator Dr Abby Antrobus
Project director/manager Rhodri Gardner

Project supervisor Linzi Everett

Type of sponsor/funding body Consultants/architects

Name of sponsor/funding body Artelia UK

**Project archives** 

Physical Archive recipient

Suffolk HER

Physical Archive ID

SUY 164

Physical Contents

"other"

Digital Archive recipient

ADHS

Digital Archive ID

SUY 164

Digital Contents "other"

Digital Media available "Images raster / digital photography", "Text"

Paper Archive recipient Suffolk HER
Paper Archive ID SUY 164
Paper Contents "other"

Paper Media available "Correspondence", "Photograph", "Unpublished Text"

### **Project bibliography 1**

Grey literature (unpublished document/manuscript)

Publication type

Title 2017/80 SUY 164 Gainsborough's House, Sudbury

Author(s)/Editor(s) Everett, L.

Other bibliographic details 2017/80

Date 2017

Issuer or publisher SACIC

Place of issue or publication Needham Market