Cable Route Study Area



Plate 1. RSK IDs 42 & 66. Earthwork ditches and enclosures $/\, trackway.$ RDX01/12-16. Aerial view.



Plate 2. RSK ID 3. Projected line of Roman Road possibly preserved as modern footpath/to left of fenceline. RDX03/02. Looking East.



Plate 3. RSK ID 196. Ridge and furrow earthworks. RDX04/02. Looking South East.



Plate 4. High-point RDX04/03. Overlooking former wetlands is considered suitable for prehistoric settlement.

Looking North from RDX01/11



Plate 5. RSK IDs 7 & 34. Iron Age or Roman trackway / U-trackway. Also Parish Boundary (Adur District – Upper Beeding CP) RDX05/03-04. Looking South East.



Plate 6. Overlooking RSK IDs 17 & 40. Iron Age or Roman settlement/field system visible on aerial photographs. RDX05/06. Looking East.



Plate 7. Aerial View. RSK ID 16. Medieval salt mounds. RDX 06/02 RSK ID 1. Adur Navigation / RSK ID 5. Horsham and Shoreham on Sea Branch Railway



Plate 8. RDX07/03. Aerial View. RSK ID 84. Possible ditches or geological marks. RSK ID 85. Two possible Bronze Age round barrows. RSK ID 199. Possible Bronze Age round barrow.



Plate 10. Mill Hill 'barrow cemetery' – no modern surface signature. RDX08/02. Looking North.



Plate 11. RSK ID 193. (Possible WWII?) Earthworks. RDX09/02. Aerial View.



Plate 12. Scheduled Monument RSK ID 99. Late Bronze Age Cross Dyke. RDX09/03. Looking North West.



Plate 13. Scheduled Monument RSK ID 99. Late Bronze Age Cross Dyke. RDX09/03. Aerial View.



Plate 14. RSK ID 202. Crop marks of former field system. RDX11/01. Aerial View.



Plate 15. Example of inland Low Weald plot – relative high point with archaeological potential. RDX12/07. Looking North.

Visual Study Area




Plate 16. RSK ID V7. RPG Woodvale Cemetery.



Plate 17. RSK ID V14. RPG Kemp Town Enclosures



Plate 18. RSK ID V15. RPG Queens Park.



Plate 19. RSK ID V26. Landscape position of SM Newhaven military fort and lunette battery.



Plate 20. RSK ID V78. SM Lord's Burghs round barrows; part of shared setting with RSK ID 50 Firle Beacon



Plate 21. RSK ID V87. SM Shoreham Fort.



Plate 22. RSK ID V287. SM Martello Tower No. 74, Seaford.



Plate 23. RSK ID V357. LBII* Royal Albion Hotel.




Plate 24. RSK ID V601. LB I The West Pier, Brighton.




Plate 25. RSK ID V606. LB II* The Palace Pier, Brighton.