



LEVELS REGISTER

SITE CODE X.A122.2016

SITE NAME LOVEL LANE, DUNTON RASSETT

SHEET NO 1

TBM	Backsite	Instrument Height (IH) (TBM+Backsight)	Level number	Foresight	Reduced Level (IH-Foresight)	Comments/Context No(s)/ Small Find No(s)/Plan or Section No(s)
72 133.41	0.49	133.90	1	0.49	133.41	French 7 p#400
			2	1.09	132.81	
			3	1.4	132.50	
			4	0.75	133.15	
			5	1.70	132.20	
			6	2.39	131.51	
			7	1.44	132.46	
			8	1.80	132.10	
			9	0.96	132.94 ^{132.94}	
			10	2.57	131.36	
			11	1.72	131.18	
			12	2.09	131.81	
			13	1.27	131.63	↓
			κ	1.57	131.33	S. 700
			κ	1.59	131.31	S. 702
			κ	1.35	131.55	S. 704
			κ	1.36	131.54	S. 703
			κ	0.93	132.97	S. 701
		133.80	1	3.68	130.22	P. 300
			2	4.43	128.47	
			3	3.69	130.21	
			4	2.98	130.92	
			5	3.56	130.34	
			6	3.27	130.63	
			7	2.87	131.03	
			8	4.08	129.82	
			9	3.16	130.74	
			10	2.68	131.22	
			11	3.03	130.87	
			12	3.03	130.87	↓
128.46 I.R.	3.76	132.22	1	3.76 2.77	128.45	P. 100
			2	2.37	129.95	J



LEVELS REGISTER

SITE CODE		SITE NAME				SHEET NO
X.0122 2016		Love's Lane, Dunbar Bassai				2
TBM	Backsite	Instrument Height (IH) (TBM+Backsight)	Level number	Foresight	Reduced Level (IH-Foresight)	Comments/Context No(s)/ Small Find No(s)/Plan or Section No(s)
128.46 1.1	3.76	134.22	3	2.39	131.83	P.100
↓	↓		4	3.03	131.19	↓
			5	3.16	131.06	
			6	2.54	131.68	
			7	4.19	130.03	
4.1/132.38	1.21	133.59	1	2.15	131.44	TR.4
			2	1.24	132.35	↓
			3	2.21	131.38	
			4	2.32	131.27	
			5	2.87	130.32	
			6	3.19	130.40	
			7	2.95	130.64	
			8	3.05	130.54	
			9	1.89	131.70	
			10	2.35	131.24	
			11	2.02	131.57	
5.1	2.58	133.59	1	3.34	130.25	TR.5
131.01			2	3.14	130.45	↓
			3	3.29	130.30	
			4	2.75	130.84	
			5	3.52	130.07	
18.4	1.34	136.73	1	1.82	134.91	TR 18
135.35			2	2.02	134.71	↓
			3	1.45	135.28	
			4	2.24	134.49	
			5	2.53	134.20	
		136.73	1	1.82	134.91	TR 20
			2	1.60	135.13	↓
			3	2.11	135.62	



LEVELS REGISTER

SITE CODE X.122.206

SITE NAME DOWNING STREET

SHEET NO 2 (+ REVERSE)

TBM	Backsite	Instrument Height (IH) (TBM+Backsight)	Level number	Foresight	Reduced Level (IH-Foresight)	Comments/Context No(s)/ Small Find No(s)/Plan or Section No(s)
18.4	1.34	135.73	4.	1.51	134.22	TR 20
¹¹ 135.39						
18.4		135.73	1			TR 20
			2			↓
			3			
			4			
			5			
			6			
			7			
			8			
			9			
			10			
^{135.35} 19.1	0.74	136.09	1	1.15	134.86	
↓	↓		2	1.29	134.70	↓
			3	0.89	134.20	
			4	1.55	134.54	
			5	1.35	134.74	
			6	2.04	134.05	
			1	2.07	134.02	TR 15
			2	2.30	133.79	↓
			3	1.60	134.49	
			4	2.52	133.57	
			5	2.88	133.21	
		136.09	1	3.16	132.93	TR 9
			2	3.56	132.53	↓
			3	4.00	132.09	
			4	3.32	132.77	
^{133.68} (9.7)	1.50	135.18	5	1.55 *	133.63	
			6	1.97	133.21	
			7	3.25	131.93	
			8	2.05	133.13	
			9	1.44	133.74	
			10	1.92	133.26	

TBM

BACK SIGHT

14

N°

FS

RL

TR N°

14.21

133.75

1.59

135.34

1	2.11	133.23
2	2.36	132.98
3	1.88	133.76
4	2.84	132.50
5	2.60	132.76
6	3.32	132.02



17

1	2.00	133.34
2	1.87	133.47
3	1.10	134.24
4	1.56	133.78



6.4 133.30

~~1.31~~^{0.88}

134.18

1	1.31	132.87
2	1.57	132.61
3	1.99	132.19
4	1.91	132.27
5	3.16	131.72
6	2.20	131.98
7	2.49	131.69
8	2.62	131.56
9	2.60	131.58
10	3.56	130.62
11	2.86	131.32
12	3.10	131.08
13	2.14	132.04
14	1.95	132.23
15	1.35	132.83

SOME'S S.600?



SITE X. A122. 2016		EVALUATION TRENCH RECORD SHEET		Trench No. 1
Trench orientation N-S		Grid reference		Field No.
Length 30	Width 2.	Average depth to top of natural	Was archaeology present? Y	
Plan Nos? 100		Section Nos? 100, 101, 102.	Were finds recovered? N.	

If a trench contains only a small number of contexts, and requires only one or two plans and sections, list plans and sections on this sheet. If the trench contains large numbers of contexts use a conventional context check list and plan and section list sheets as necessary.

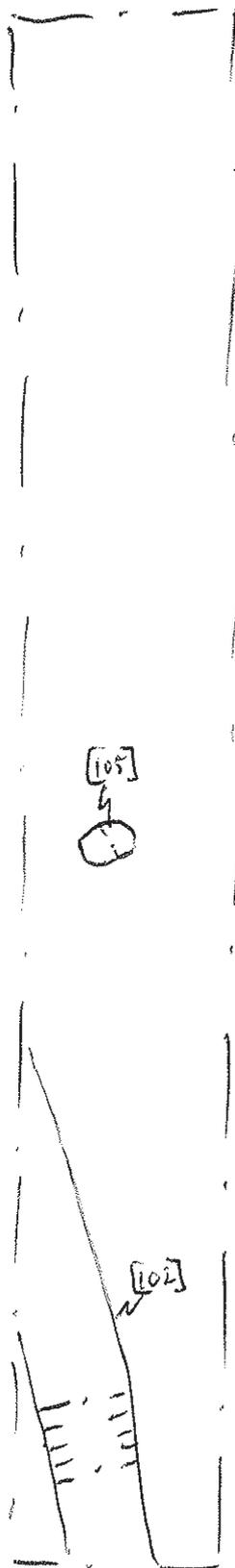
Context check list / Descriptions

Context No.	Description
100	Present topsoil/ploughsoil DARK GREY BROWN, SANDY SILT. (0.2m)
101	SUBSOIL - LIGHT GREEN BROWN, SILTY, SANDY CHANNEL. (0.2m)
102	DIRT
103	fill of [102]
104	NATURAL
105	P/HOLE
106	fill of [105]
107	" " "
108	Natural (describe) MIXED RED BROWN CLAY + L. BROWN SANDY GRAVELS.

Brief description of archaeology/comments

1 TRAILING DIRT + A POST HOLE
 NO DATING EVIDENCE, NATURE OF P/HOLE APPEARS TO
 BE EARLY LATE.

Recorder *AW*
 Date 28/10/16.



π on plane.



CONTEXT RECORD

Context No.

102

SITE X.A122.2016

ADDITIONAL SHEETS:

TYPE WT

Trench

Context Type: Deposit / Cut / Structure

Check Lists:

Site sub-div

Overlain by:

DEPOSIT:

- 1. compaction
- 2. colour
- 3. composition
- 4. inclusion
- 5. thickness
- 6. extent
- 7. comments
- 8. method & conditions

Structure No.

Abutted by:

Plan No.

100

Cut by:

Filled by: (103)

Section No.

100

Same as:

Part of:

CUT:

- 1. shape in plan
- 2. base/sides/top profile
- 3. dimension and depth
- 4. sketch
- 5. truncation
- 6. fill nos
- 7. other comments

Co-Ordinates

Consists of:

Overlies:

Level

Butts:

MASONRY:

- 1. materials
- 2. size of bricks etc
- 3. finish of stones
- 4. coursing/bond
- 5. form
- 6. faces
- 7. bond
- 8. dimensions as found
- 9. other comments

Slide No.

Cuts: (104)

Neg No.

Fill of:

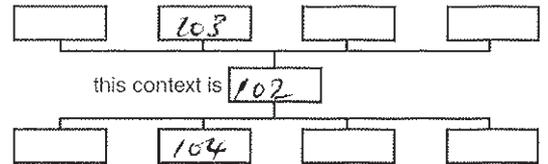
Matrix location

Relationships uncertain


Description (See check lists):

- 1. LINEAL (NNW - SSE)
- 2. MOD' SLOPED, ^{NNW} CONCAVE BASE
- 3. W - 1.1m D - 0.42m.

STRATIGRAPHIC MATRIX



6. (103)



Interpretation/Discussion:

Thin DITCH - SEEN IN OTHER PREVIOUS (3, 7)
ALSO ON GEOPHYSICS.

NO DATING - QUITE SPECIFIC.

Finds (tick): None [] Pot [] Bone [] Flint [] Stone [] Burnt stone [] Glass []
Metal [] CBM [] Wood [] Leather []

△ Small Finds

◇ Samples

□ Building Materials

Recorder *flay*

Date 28/10/16

Initials



CONTEXT RECORD

Context No.

103

SITE X A12.2016

ADDITIONAL SHEETS:

TYPE *Fill*

Trench

Context Type: Deposit / Cut / Structure

Check Lists:

Site sub-div

Overlain by: (107)

DEPOSIT:

Structure No.

Abutted by:

- 1. compaction
- 2. colour
- 3. composition
- 4. inclusion
- 5. thickness
- 6. extent
- 7. comments
- 8. method & conditions

Plan No.

Cut by:

100

Filled by:

CUT:

Section No.

Same as:

100

Part of:

- 1. shape in plan
- 2. base/sides/top profile
- 3. dimension and depth
- 4. sketch
- 5. truncation
- 6. ill nos
- 7. other comments

Co-Ordinates

Consists of:

Overlies:

Level

183 →

Butts:

MASONRY:

Slide No.

Cuts:

- 1. materials
- 2. size of bricks etc
- 3. finish of stones
- 4. coursing/bond
- 5. form
- 6. faces
- 7. bond
- 8. dimensions as found
- 9. other comments

Neg No.

Fill of: (102)

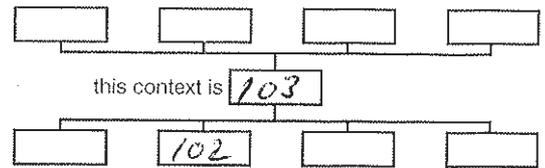
Matrix location

Relationships uncertain

Description (See check lists):

STRATIGRAPHIC MATRIX

- 1. v. compact.
- 2. mid reddish brown.
- 3. clay silt
- 4. fine rounded pebbles.
- 5. 0.42m.



Interpretation/Discussion:

SINGLE HOMOGENOUS, NARROWLY SIFTED DEPOSIT.

Finds (tick): None [] Pot [] Bone [] Flint [] Stone [] Burnt stone [] Glass []
Metal [] CBM [] Wood [] Leather []

△ Small Finds

◇ Samples

⬆ Building Materials

Recorder *R10*

Date *28/10/16.*

Initials



CONTEXT RECORD

Context No.

105

SITE X.A22.2016

ADDITIONAL SHEETS:

TYPE *cut*

Trench *1*

Context Type: Deposit / Cut / Structure

Check Lists:

Site sub-div

Overlain by:

DEPOSIT:

Structure No.

Abutted by:

- 1. compaction
- 2. colour
- 3. composition
- 4. inclusion
- 5. thickness
- 6. extent
- 7. comments
- 8. method & conditions

Plan No.

Cut by:

100

Filled by: *(106), (107)*

CUT:

Section No.

Same as:

102

Part of:

- 1. shape in plan
- 2. base/sides/top profile
- 3. dimension and depth
- 4. sketch
- 5. truncation
- 6. fill nos
- 7. other comments

Co-Ordinates

Consists of:

Overlies:

Level

Butts:

MASONRY:

Slide No.

Cuts:

(104)

- 1. materials
- 2. size of bricks etc
- 3. finish of stones
- 4. coursing/bond
- 5. form
- 6. faces
- 7. bond
- 8. dimensions as found
- 9. other comments

Neg No.

Fill of:

20


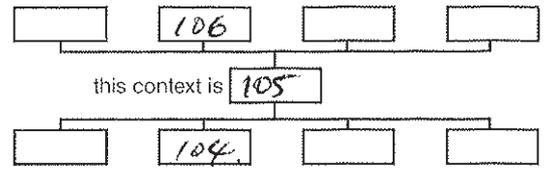
Matrix location

Relationships uncertain

Description (See check lists):

STRATIGRAPHIC MATRIX

1. SUB-RECTANGULAR
2. VERTICAL SIDES, FLAT BASE WITH ONE DEEPER PORTION TO NW
3. L - 0.6m W - 0.4m. D - 0.4m.



Interpretation/Discussion:

POSSIBLE P/HOLE

POSSIBLY WITH POST REMOVED LATER.

Finds (tick): None Pot Bone Flint Stone Burnt stone Glass
 Metal CBM Wood Leather

Small Finds

Samples

Building Materials

Recorder *MSD*

Date *28/10/16*

Initials



CONTEXT RECORD

Context No.

706

SITE X. A122. 2016

ADDITIONAL SHEETS:

TYPE Full

Trench 1

Context Type: Deposit / Cut / Structure

Check Lists:

Site sub-div

Overlain by: (107)

DEPOSIT:

1. compaction
2. colour
3. composition
4. inclusion
5. thickness
6. extent
7. comments
8. method & conditions

Structure No.

Abutted by:

Plan No.

100

Cut by:

Filled by:

Section No.

102.

Same as:

Part of:

CUT:

1. shape in plan
2. base/side/top profile
3. dimension and depth
4. sketch
5. truncation
6. fill nos
7. other comments

Co-Ordinates

Consists of:

Overlies:

Level

Butts:

MASONRY:

1. materials
2. size of bricks etc
3. finish of stones
4. coursing/bond
5. form
6. faces
7. bond
8. dimensions as found
9. other comments

Slide No.

Cuts:

Neg No.

Fill of: (105)

Matrix location

Relationships uncertain

Description (See check lists):

STRATIGRAPHIC MATRIX

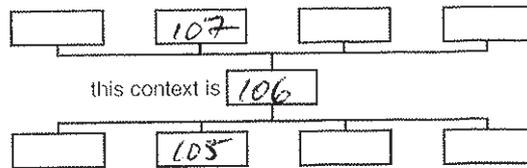
1. FRABLE

2. MD TO DARK GREY

3. SILTY SAND

4. ~~HAIR~~ RARE ROUNDED PEBBLES < 0.02m φ

5. 0.17m.



Interpretation/Discussion:

NATURALLY SILTED SAND FULL OF P/HOLE (105)

MAY BE INDICATIVE OF A POST-PIPE.

Finds (tick): None Pot Bone Flint Stone Burnt stone Glass
 Metal CBM Wood Leather

△ Small Finds

◇ Samples

△ Building Materials

Recorder

Date 28/10/16.

Initials



CONTEXT RECORD

Context No.

107

SITE *X* *A22. 2016*

ADDITIONAL SHEETS:

TYPE *Fm*Trench *1*

Context Type: Deposit / Cut / Structure

Check Lists:

Site sub-div

Overlain by: *(101)*

DEPOSIT:

Structure No.

Abutted by:

1. compaction
2. colour
3. composition
4. inclusion
5. thickness
6. extent
7. comments
8. method & conditions

Plan No.

100

Cut by:

Filled by:

Section No.

102

Same as:

Part of:

CUT:

1. shape in plan
2. base/sides/top profile
3. dimension and depth
4. sketch
5. truncation
6. fill nos
7. other comments

Co-Ordinates

Consists of:

Overlies: *(106)*

Level

Butts:

MASONRY:

Slide No.

Cuts:

1. materials
2. size of bricks etc
3. finish of stones
4. coursing/bond
5. form
6. faces
7. bond
8. dimensions as found
9. other comments

Neg No.

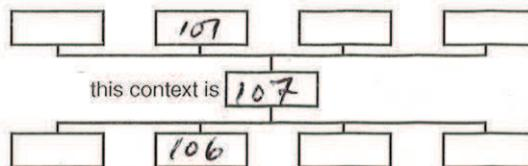
Fill of: *[105]*

Matrix location

Relationships uncertain

Description (See check lists):

STRATIGRAPHIC MATRIX

*1. FRABLE**2. MIXED MID GREY + BLANK**3. SILT SAND**4. FLEET SAND PEBBLES <0.02m φ, PALE CHARCOAL.**5. 0.28 m*

Interpretation/Discussion:

UPPER FILL OF P/NOTE [105] - MIXED UPPER, DECIBELARE BACK FILL.


Finds (tick): None Pot Bone Flint Stone Burnt stone Glass
 Metal CBM Wood Leather

 Small FindsRecorder *MD* SamplesDate *28/10/16.* Building Materials

Initials

202

→ 2





SITE X. A122. 2016	EVALUATION TRENCH RECORD SHEET	Trench No. 3
------------------------------	---------------------------------------	---------------------

Trench orientation NE-SW	Grid reference	Field No.
Length 30m Width 1.8m	Average depth to top of natural 0.50m	Was archaeology present? YES
Plan Nos? 300	Section Nos? 300, 301, 302, 303	Were finds recovered? YES

If a trench contains only a small number of contexts, and requires only one or two plans and sections, list plans and sections on this sheet. If the trench contains large numbers of contexts use a conventional context check list and plan and section list sheets as necessary.

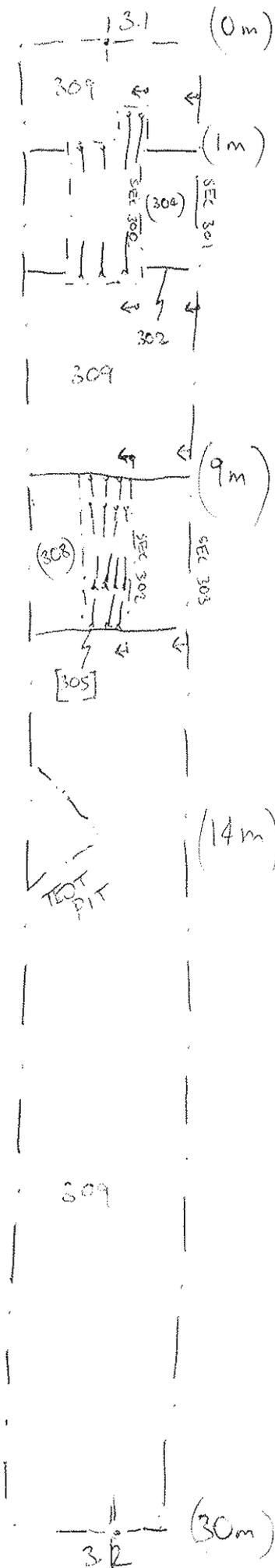
Context check list / Descriptions

Context No.	Description
300	Present topsoil/ploughsoil LOOSE DARK GREY SILT, OCCASSIONAL STONES
301	SURSOIL: FIRM ^{ORANGE} SILTY SAND CONTAINING OCCASSIONAL SMALL STONE
[302]	DITCH
303	F/O [302] S. 300 S. 301 DIGI: 156-159 DIGI: 158-9 FILM 101: 16-17 16-17
304	F/O [302]
[305]	DITCH S. 302 S. 303
(306)	F/O 305 DIGI: 148-9 DIGI: 150-155 152-55
(307)	↓ FILM 101: 12-13 10-15
(308)	↓
(309)	Natural (describe) MAINLY IT IS A SANDY SILT WITH HIGH STONEY CONTENT, MID YELLOWY ORANGE; VARIED TO A FIRM ORANGY CLAY IN PLACES

Brief description of archaeology/comments

CONTAINS 2X DITCHES RUNNING SE-NW AT NORTHERN END OF TRENCH. BOTH ROUGHLY MATCH LOCATION ON GEOPHYS. ^{PREVIOUS} 1X TEST PIT MIDWAY DOWN TRENCH

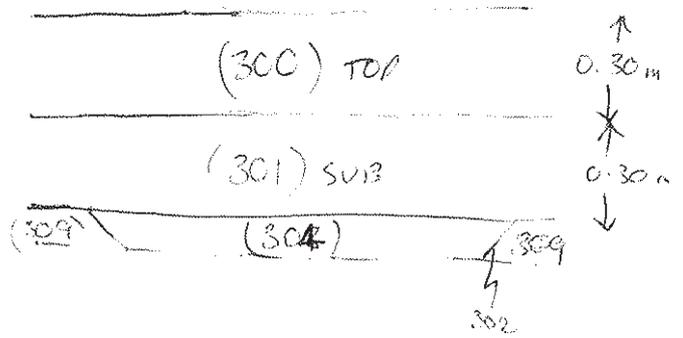
TRENCH PHOTOS: FILM- 101 DIGI: 15	Recorder DCC
REP. SEC: FILM-101: 14, 15 DIGI: 150-155	Date 27.10.16



REF SECT

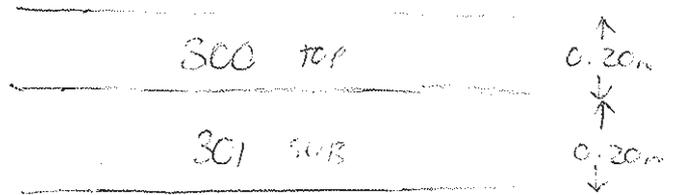
S.301.

NW FACING



S.303:

NW FACING



SEE

PLAN 300

AND SECTIONS 300-303

FOR SCALED DRAWINGS



CONTEXT RECORD

Context No.

[302]

SITE X. A1 22-2016 ADDITIONAL SHEETS:

TYPE DITCH

Trench 3 Context Type: Deposit / Cut / Structure

Check Lists:

Site sub-div Overlain by:

DEPOSIT:

Structure No. Abutted by:

- 1. compaction
- 2. colour
- 3. composition
- 4. inclusion
- 5. thickness
- 6. extent
- 7. comments
- 8. method & conditions

Plan No. Cut by:

300

Filled by: 303, 304

Section No. Same as:

300, 301

Part of:

CUT:

- 1. shape in plan
- 2. base/sides/top profile
- 3. dimension and depth
- 4. sketch
- 5. truncation
- 6. fill nos
- 7. other comments

Co-Ordinates Consists of:

Overlies:

Level orig: 156-159 Butts:

MASONRY:

Slide No. FILM: 101 Cuts: 309 NAT

- 1. materials
- 2. size of bricks etc
- 3. finish of stones
- 4. coursing/bond
- 5. form
- 6. faces
- 7. bond
- 8. dimensions as found
- 9. other comments

Neg No. 16-17 Fill of:

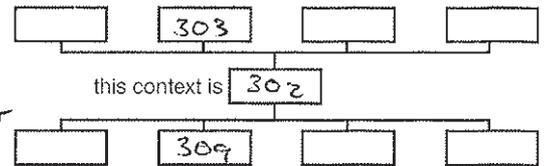
Relationships uncertain

Matrix location


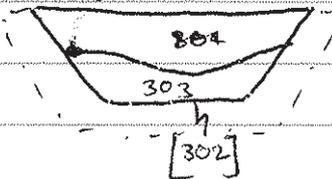
Description (See check lists):

STRATIGRAPHIC MATRIX

1. LINEAR SE-NW 2. BASE FLAT, SIDES MODERATE, B.O.S TOP: ABRUPT BASE: ABRUPT
3. 1.56m WIDTH, 1.8m+ LENGTH, 0.50m DEPTH



4. NW FACING



5. NO

6. 303, 304

7. OVERCUT DURING EXCAVATION.

Interpretation/Discussion:

CUT OF DITCH WITH WIDE FLAT BASE. 2 FILLS WITH NO FINDS. AT NORTHERN-MOST END OF TR.3. SAME LOCATION/ORIENTATION AS DITCH HIGHLIGHTED ON THE GEOPHYS, WHICH IS POTENTIALLY SEEN IN TRENCHES 1 AND 4. UNSURE OF DATE OR PURPOSE.

Finds (tick): None Pot Bone Flint Stone Burnt stone Glass
 Metal CBM Wood Leather

Small Finds

Recorder DCC

Samples

Date 27.10.16

Building Materials

Initials



CONTEXT RECORD

Context No.

(303)

SITE X. A122.2016

ADDITIONAL SHEETS:

TYPE *FILL*Trench *3*Context Type: Deposit / Cut / Structure

Check Lists:

Site sub-div ~~/~~Overlain by: *304*

DEPOSIT:

Structure No. ~~/~~

Abutted by:

1. compaction
2. colour
3. composition
4. inclusion
5. thickness
6. extent
7. comments
8. method & conditions

Plan No. ~~/~~

Cut by:

Filled by:

CUT:

Section No.

Same as:

1. shape in plan
2. base/sides/top profile
3. dimension and depth
4. sketch
5. truncation
6. fill nos
7. other comments

300

Part of:

Co-Ordinates ~~/~~

Consists of:

Overlies:

Level *D161: 156-9*

Butts:

MASONRY:

Slide No. *FILM: 101*

Cuts:

1. materials
2. size of bricks etc
3. finish of stones
4. coursing/bond
5. form
6. faces
7. bond
8. dimensions as found
9. other comments

Neg No. *16, 17*Fill of: *302*Matrix location ~~/~~

Relationships uncertain

Description (See check lists):

STRATIGRAPHIC MATRIX

1. FIRMthis context is *303**2. ORANGY BROWN**3. SAND**4. RARE**5. 0.24m MAX THICKNESS**6. 1.1m WIDTH X 0.80m+ (SLOT LENGTH)**7. ✓**8. COLD, DRY. MATTOCK*

Interpretation/Discussion:

*DERIVED FROM NAT BY EROSION TO FEATURE
EDGE. HAS BECOME COMPACTED OVER TIME BY
THE OVERLYING STONEY FILL (304).*

Finds (tick): None Pot Bone Flint Stone Burnt stone Glass
Metal CBM Wood Leather

 Small FindsRecorder *DCC* SamplesDate *27.10.16* Building Materials

Initials



CONTEXT RECORD

Context No.

(304)SITE **X.A122.2016**

ADDITIONAL SHEETS:

TYPE **FILL**Trench **3**Context Type: **Deposit** / Cut / Structure

Check Lists:

~~Site sub-div~~Overlain by: **301 303**

DEPOSIT:

1. compaction
2. colour
3. composition
4. inclusion
5. thickness
6. extent
7. comments
8. method & conditions

~~Structure No.~~

Abutted by:

Plan No. **300**

Cut by:

Filled by:

CUT:

1. shape in plan
2. base/sides/top profile
3. dimension and depth
4. sketch
5. truncation
6. fill nos
7. other comments

Section No. **300, 301**

Same as:

Part of:

~~Co-Ordinates~~

Consists of:

Overlies: **303**

MASONRY:

1. materials
2. size of bricks etc
3. finish of stones
4. coursing/bond
5. form
6. faces
7. bond
8. dimensions as found
9. other comments

~~Level D/G1: 156-9~~

Butts:

Slide No. **Film: 101**

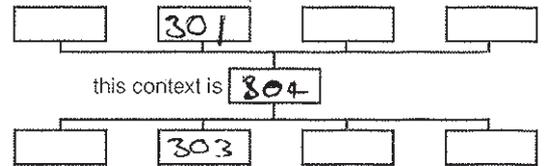
Cuts:

Neg No. **16, 17**Fill of: **302**~~Matrix location~~

Relationships uncertain

Description (See check lists):

STRATIGRAPHIC MATRIX

1. **FIRM**2. **MID GREYISH ORANGE**3. **FINE SILT**4. **FREQUENT MIXED SIZE STONES TOWARDS BASE.**5. **0.43m MAX THICKNESS**6. **1.56m WIDTH X 1.8m+ (TRENCH WIDTH)**7. **/**8. **COLD, DRY. MATTOCK**

Interpretation/Discussion:

MAIN FILL OF DITCH, SEALING IN THE BASE**DEPOSIT - HIGH PERCENTAGE OF STONES.****MAY HAVE BEEN DELIBERATELY DEPOSITED TO****FILL IN DITCH.**

Finds (tick): None Pot Bone Flint Stone Burnt stone Glass
 Metal CBM Wood Leather

 Small FindsRecorder **DCC** SamplesDate **27.10.16** Building Materials

Initials



CONTEXT RECORD

Context No.

[305]

SITE X. A122.2016 ADDITIONAL SHEETS:

TYPE DITCHTrench 3 Context Type: Deposit / Cut / Structure

Check Lists:

Site sub-div Overlain by:

DEPOSIT:

Structure No. Abutted by:

1. compaction
2. colour
3. composition
4. inclusion
5. thickness
6. extent
7. comments
8. method & conditions

Plan No. Cut by:

300Filled by: 306, 307, 308

Section No. Same as:

302

Part of:

CUT:

Co-Ordinates Consists of:

Overlies:

1. shape in plan
2. base/sides/top profile
3. dimension and depth
4. sketch
5. truncation
6. fill nos
7. other comments

Level DIG: 148-9
152-155 Butts:

MASONRY:

Slide No. FILM: 101 Cuts: 309 NAT

1. materials
2. size of bricks etc
3. finish of stones
4. coursing/bond
5. form
6. faces
7. bond
8. dimensions as found
9. other comments

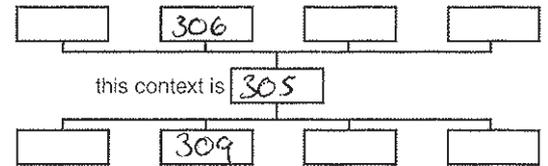
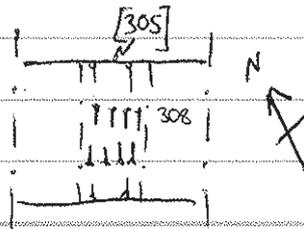
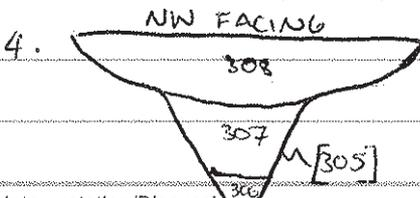
Neg No. 12, 13 Fill of:

Matrix location Relationships uncertain

Description (See check lists):

STRATIGRAPHIC MATRIX

1. LINEAR NW-SE 2. BASE FLAT
SIDES SHALLOW THEN VERY STEEP
3. WIDTH: 1.92m LENGTH: 1.8m

DEPTH: 0.98m

S. NO

6. 306, 307, 308

7.

Interpretation/Discussion:

CUT OF DITCH WITH EDGES THAT START OFF GRADUAL, THEN BECOMES STEEP AND NARROW TOWARD BASE; REASON FOR THIS SHAPE IS UNCLEAR. CONTAINED 3 FILLS, TOP ONE HAD LOTS OF POT AND SOME AN. BONE. DITCH MATCHED LOCATION AND ORIENTATION OF ONE HIGHLIGHTED IN GEOPHYS.

Finds (tick): None Pot Bone Flint Stone Burnt stone Glass
Metal CBM Wood Leather

 Small FindsRecorder PCC SamplesDate 27.10.16 Building Materials

Initials



CONTEXT RECORD

Context No.

(306)

SITE X. A122-2016

ADDITIONAL SHEETS:

TYPE *FILL*Trench **3**Context Type: **Deposit** / Cut / Structure

Check Lists:

Site sub-div

Overlain by: **307**

DEPOSIT:

Structure No.

Abutted by:

1. compaction
2. colour
3. composition
4. inclusion
5. thickness
6. extent
7. comments
8. method & conditions

Plan No.

Cut by:

Filled by:

Section No.

302

Same as:

Part of:

CUT:

Co-Ordinates

Consists of:

Overlies:

1. shape in plan
2. base/side/top profile
3. dimension and depth
4. sketch
5. truncation
6. fill nos
7. other comments

Level **DIG1: 148-9**
152-5

Butts:

MASONRY:

Slide No. **FILM: 101**

Cuts:

1. materials
2. size of bricks etc
3. finish of stones
4. coursing/bond
5. form
6. faces
7. bond
8. dimensions as found
9. other comments

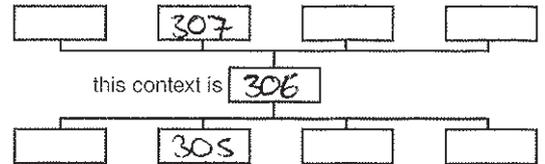
Neg No. **12, 13**Fill of: **305**

Matrix location

Relationships uncertain

Description (See check lists):

STRATIGRAPHIC MATRIX

1. *SOFT*2. *MID BROWNISH ORANGE*3. *SAND*4. *OCCASIONAL STONES*5. *0.22m THICK*6. *0.40m WIDTH x 0.80m SLOT*7. *✓*8. *COLD, DRY. MATTOCK*

Interpretation/Discussion:

BASE

*^DEPOSIT NATURALLY DEPOSITED BY EROSION TO FEATURE
EDGE (AS VERY STEEP) AND COLLECTED AT BACK*

Finds (tick): None Pot Bone Flint Stone Burnt stone Glass
Metal CBM Wood Leather

 Small FindsRecorder *DCC* SamplesDate *27.10.16* Building Materials

Initials



CONTEXT RECORD

Context No.

(307)

SITE X . A/22.2016

ADDITIONAL SHEETS:

TYPE FILL

Trench

3

Context Type: Deposit / Cut / Structure

Check Lists:

Site sub-div

Overlain by: (308)

DEPOSIT:

Structure No.

Abutted by:

1. compaction
2. colour
3. composition
4. inclusion
5. thickness
6. extent
7. comments
8. method & conditions

Plan No.

Cut by:

Filled by:

Section No.

302

Same as:

Part of:

CUT:

1. shape in plan
2. base/sides/top profile
3. dimension and depth
4. sketch
5. truncation
6. fill nos
7. other comments

Co-Ordinates

Consists of:

Overlies: (306)

Level D/G1: 148-9

152-5

Butts:

MASONRY:

Slide No.

FILM: 101

Cuts:

1. materials
2. size of bricks etc
3. finish of stones
4. coursing/bond
5. form
6. faces
7. bond
8. dimensions as found
9. other comments

Neg No.

12, 13

Fill of: ~~(306)~~ [805]

Matrix location

Relationships uncertain

Description (See check lists):

1. SOFT

2. GREYISH ORANGE

3. SAND

4. POORLY SORTED, MIXED SIZED STONES, VERY FREQUENT

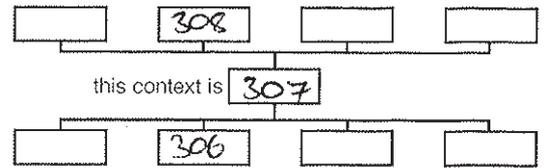
5. 0.42m THICK

6. 0.80m WIDTH X 0.80m+ SLOT LENGTH

7. /

8. COLD, DRY. MATTOCK

STRATIGRAPHIC MATRIX



Interpretation/Discussion:

DEPOSITED NATURALLY OVER TIME, SEALING IN THE BASE DEPOSIT; HIGH PERCENTAGE OF STONES PROBABLY DERIVED FROM NAT. GEOLOGY.

Finds (tick): None Pot Bone Flint Stone Burnt stone Glass
 Metal CBM Wood Leather

 Small Finds

 Samples

 Building Materials

Recorder DCC

Date 27.10.16

Initials



CONTEXT RECORD

Context No.

(308)

SITE X.A122.2016

ADDITIONAL SHEETS:

TYPE FILL

Trench 3

Context Type: Deposit / Cut / Structure

Check Lists:

Site sub-div

Overlain by: 301 SUB

DEPOSIT:

Structure No.

Abutted by:

1. compaction
2. colour
3. composition
4. inclusion
5. thickness
6. extent
7. comments
8. method & conditions

Plan No.

300

Cut by:

Filled by:

Section No.

~~303~~ 302

Same as:

Part of:

CUT:

1. shape in plan
2. base/side/top profile
3. dimension and depth
4. sketch
5. truncation
6. pit nos
7. other comments

Co-Ordinates

Consists of:

Overlies: 307

Level DIG: 148-9
152-5

Butts:

MASONRY:

Slide No. FILM 101

Cuts:

1. materials
2. size of bricks etc
3. finish of stones
4. coursing/bond
5. form
6. faces
7. bond
8. dimensions as found
9. other comments

Neg No. 12, 13

Fill of: 305

Matrix location

Relationships uncertain

Description (See check lists):

STRATIGRAPHIC MATRIX

1. FIRM

2. GREYISH YELLOW

3. FINE SANDY SILT

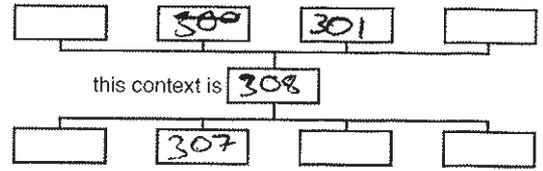
4. RAKE STONES

5. 0.36m THICK

6. 1.92m WIDTH X 1.8m TRENCH

7. ✓

8. COLD, DRY. MATTOCK



Interpretation/Discussion:

TOP FILL WHICH CONTAINED LOTS OF POT (PREHISTORIC) AND ANIMAL BONE WHICH MAY HAVE BEEN CHUCKED IN AS TRASH OVER TIME whilst DITCH WAS SILTING UP.

Finds (tick): None Pot Bone Flint Stone Burnt stone Glass
 Metal CBM Wood Leather

 Small Finds

Recorder DCC

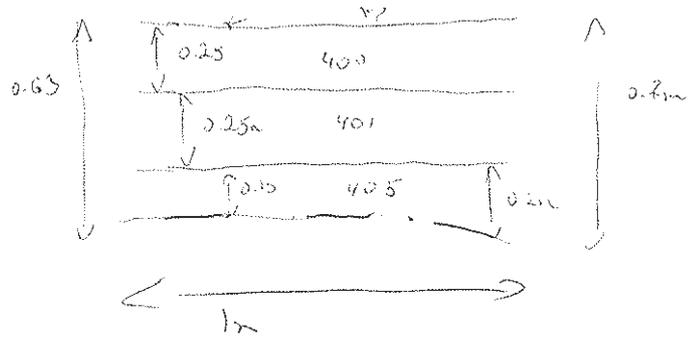
 Samples

Date 27.10.16

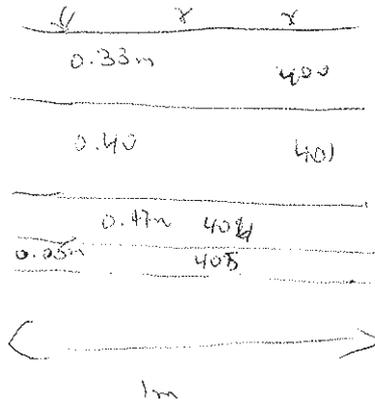
 Building Materials

Initials

Rep. Sec. 1



Rep. Sec. 2



Not to Scale!


Levels.

TBM 132.38 BS 1.21 IH 133.53

	Foresight	Reduced Level
1	2.15	131.44
2	1.24	132.85
3	2.21	131.33
4	2.32	131.27
5	2.87	130.32
6	3.19	130.40
7	2.95	130.64
8	3.05	130.54
9	1.89	131.70
10	2.35	131.24

30m

N 1-8



8.7



CONTEXT RECORD

Context No.

409

SITE
x. 4122, 2016

ADDITIONAL SHEETS:

TYPE
403 CUT

Trench
L

Context Type: Deposit / Cut / Structure

Check Lists:

Site sub-div

Overlain by:

DEPOSIT:

Structure No.

Abutted by:

1. compaction
2. colour
3. composition
4. inclusion
5. thickness
6. extent
7. comments
8. method & conditions

Plan No.

Cut by:

Filled by: 403

CUT:

Section No.

Same as:

1. shape in plan
2. base/sides/top profile
3. dimension and depth
4. sketch
5. truncation
6. fill nos
7. other comments

400

Part of:

Co-Ordinates

Consists of:

Overlies:

Level

Butts:

MASONRY:

Slide No. 151-156

Cuts: 404, 405

1. materials
2. size of bricks etc
3. finish of stones
4. coursing/bond
5. form 6. faces
7. bond
8. dimensions as found
9. other comments

Neg No. 51102 (1-16)

Fill of:

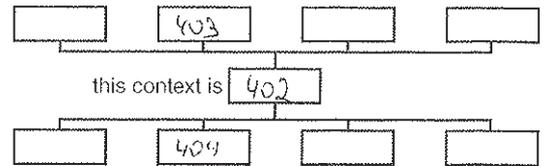
Matrix location

Relationships uncertain

Description (See check lists):

STRATIGRAPHIC MATRIX

Liner.

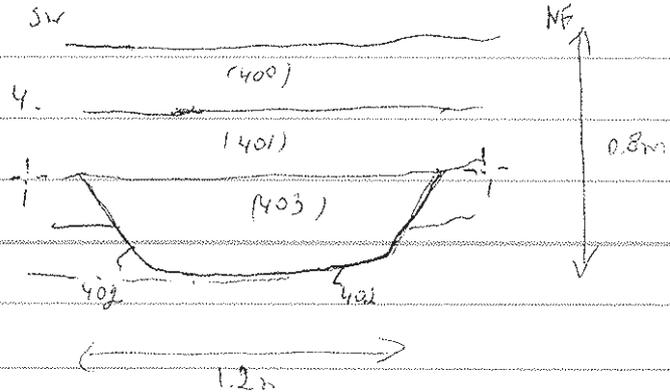


2 Moderate sloping flat base

3 1.2 / ? depth ~0.3m

5 No truncation

6 403



Interpretation/Discussion:

Cut for enclosure ditch, observed also in trenches 3, 7, 6;

Observed only in the section of trench.

Significantly smaller and shallower compared to ~~the~~ slots through it in other trenches.

Finds (tick): None [] Pot [] Bone [] Flint [] Stone [] Burnt stone [] Glass [] Metal [] CBM [] Wood [] Leather []

Small Finds

Recorder SB

Samples

Date 3/10/2016

Building Materials

Initials



CONTEXT RECORD

Context No.

403

SITE
X A122 2016

ADDITIONAL SHEETS:

TYPE
fillTrench
4

Context Type: Deposit / Cut / Structure

Check Lists:

Site sub-div

Overlain by: 401

DEPOSIT:

Structure No.

Abutted by:

1. compaction
2. colour
3. composition
4. inclusion
5. thickness
6. extent
7. comments
8. method & conditions

Plan No.

Cut by:

Filled by:

CUT:

Section No.

Same as:

1. shape in plan
2. base/sides/top profile
3. dimension and depth
4. sketch
5. truncation
6. fill nos
7. other comments

400

Part of:

Co-Ordinates

Consists of:

Overlies: 404, 405

Level

Butts:

MASONRY:

Slide No. 191-196

Cuts:

1. materials
2. size of bricks etc
3. finish of stones
4. coursing/bond
5. form
6. faces
7. bond
8. dimensions as found
9. other comments

Neg No. 54 102 11-16

Fill of: [402]

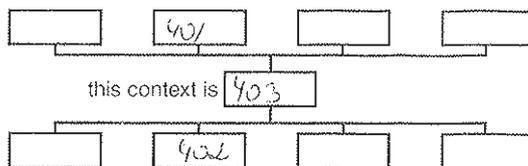
Matrix location

Relationships uncertain

Description (See check lists):

STRATIGRAPHIC MATRIX

- 1 friable
- 2 Acid greyish brown
- 3 Sandy silt
- 4 Rec small stones.
- 5 0.3m to 1.2 / ?
- 7 -



8 Day overcast, machine excavated

Interpretation/Discussion:

Secondary, homogeneous fill of ditch [402].

Finds (tick): None Pot Bone Flint Stone Burnt stone Glass
 Metal CBM Wood Leather

 Small FindsRecorder
SJB SamplesDate
31/10/2016 Building Materials

Initials



SITE <i>X.112.2016</i>		EVALUATION TRENCH RECORD SHEET		Trench No. <i>5</i>
Trench orientation		Grid reference		Field No.
Length <i>30m</i>	Width <i>1.8m</i>	Average depth to top of natural	Was archaeology present? <i>YES</i>	
Plan Nos? <i>S00</i>		Section Nos? <i>S00 (reverse), S01, S02</i>		Were finds recovered?

If a trench contains only a small number of contexts, and requires only one or two plans and sections, list plans and sections on this sheet. If the trench contains large numbers of contexts use a conventional context check list and plan and section list sheets as necessary.

Context check list / Descriptions

Context No.	Description
<i>S00</i>	<i>Present topsoil/ploughsoil DARK GREY SANDY SILT.</i>
<i>S01</i>	<i>Mud BROWN WITH SAND, COLLUVIAL SILT.</i>
<i>S02</i>	<i>COLLUVIAL MUD TO DARK GREY BROWN, SILTY SAND (PEBBLES)</i>
<i>S03</i>	<i>MUD TO DARK BROWNISH GREY, SLIGHTLY CLAY SAND (PARTIALLY GRAINED) ^{ROUND} PEBBLES</i>
<i>S04</i>	<i>NATURAL - LEANING BROWN CLAY</i>
<i>[S05]</i>	<i>GULLEY S. S02 DIGI: 205-6</i>
<i>(S06)</i>	<i>F/O S05 F. 102: 23, 24</i>
<i>(S07)</i>	<i>Natural (describe)</i>

Brief description of archaeology/comments

TRENCH CONTAINED IX ~~LINEAR~~ LINEAR AT NORTHERN END. THE SOUTHERN END HAD A 1.6m SONDAJE DUG BY MACHINE AND COLLUVIAL FORMATION RECORDED (S.500)

S.500: DIGI: 160,161 F. 101: 18,19

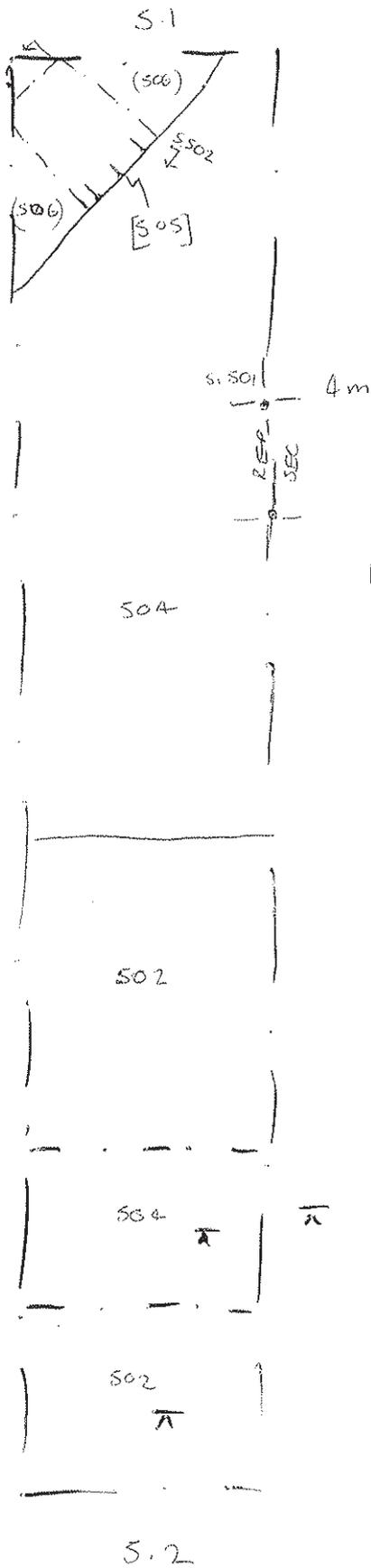
REP SEL: DIGI: 203-204 F. 102: 21, 22

TRENCH PHOTOS: DIGI-108, 109 TO 111 F. 100: 9-12

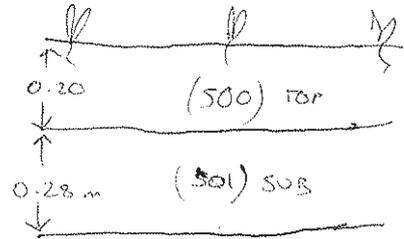
Recorder *MD/DCC*
Date *03.11.16*

01

TR 5



S. 501
REP SEC NW FACING



*
NOT TO
SCALE!



CONTEXT RECORD

Context No.

[505]

SITE X. A122.2016

ADDITIONAL SHEETS:

TYPE GULLEY

Trench 5

Context Type: Deposit (Cut) Structure

Check Lists:

Site sub-div

Overlain by:

DEPOSIT:

Structure No.

Abutted by:

- 1. compaction
- 2. colour
- 3. composition
- 4. inclusion
- 5. thickness
- 6. extent
- 7. comments
- 8. method & conditions

Plan No.

500

Cut by:

Filled by: 506

CUT:

- 1. shape in plan
- 2. base/sides/top profile
- 3. dimension and depth
- 4. sketch
- 5. truncation
- 6. fill nos
- 7. other comments

Section No.

502

Same as:

Part of:

Co-Ordinates

Consists of:

Overlies:

Level DIG: 205-6

Butts:

MASONRY:

- 1. materials
- 2. size of bricks etc
- 3. finish of stones
- 4. coursing/bond
- 5. joint
- 6. faces
- 7. bond
- 8. dimensions as found
- 9. other comments

Slide No. F. 102

Cuts: 504 NAT.

Neg No. 23, 24

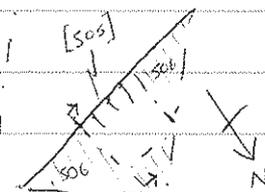
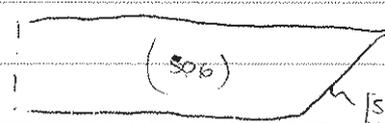
Fill of:

Matrix location

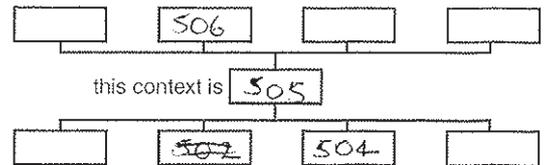
Relationships uncertain

Description (See check lists):

1. LINEAR 2. BASE FLAT, SIDES SHALLOW, B.O.S TOP+BOTTOM: ABRUPT
3. 1.20m+ WIDTH, 2.7m+ LENGTH, 0.24m DEPTH
4. SW FACING



STRATIGRAPHIC MATRIX



5. NO

6. 506

7. ORIENTATION

IS SW-NE.

DUG BY S.B.

Interpretation/Discussion:

CUT OF FAIRLY SHALLOW FLAT BASED LINEAR. ITS FULL WIDTH AND FULL LENGTH ARE UNKNOWN AS THEY BOTH EXTEND BEYOND THE TRENCH L.O.E. IT CONTAINED A SINGLE FILL WITH NO FINDS

Finds (tick): None Pot Bone Flint Stone Burnt stone Glass
 Metal CBM Wood Leather

Small Finds

Recorder DCC

Samples

Date 03.11.16

Building Materials

Initials



CONTEXT RECORD

Context No.

(506)

SITE X.A122.206

ADDITIONAL SHEETS:

TYPE FILL

Trench 5

Context Type: Deposit / Cut / Structure

Check Lists:

Site sub-div

Overlain by: 501

DEPOSIT:

Structure No.

Abutted by:

1. compaction
2. colour
3. composition
4. inclusion
5. thickness
6. extent
7. comments
8. method & conditions

Plan No.

500

Cut by:

Filled by:

Section No.

502

Same as:

Part of:

CUT:

1. shape in plan
2. base/sides/top profile
3. dimension and depth
4. sketch
5. truncation
6. fill nos
7. other comments

Co-Ordinates

Consists of:

Overlies:

Level DIGI: 205-6

Butts:

MASONRY:

Slide No. F. 102

Cuts:

1. materials
2. size of bricks etc
3. finish of stones
4. coursing/bond
5. form
6. faces
7. bond
8. dimensions as found
9. other comments

Neg No. 23, 24

Fill of: 505

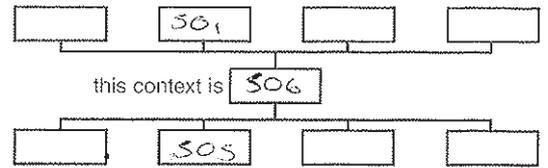
Matrix location

Relationships uncertain

Description (See check lists):

STRATIGRAPHIC MATRIX

1. SOFT



2. LIGHT ORANGY BROWN

3. SILTY SAND

4. RARE STONES

5. 0.24m THICK

6. 1.20m+ x 2.7m+

7. EXCAVATED BY SB. 8. COLD, DRY. SHOVEL.

Interpretation/Discussion:

SINGLE FILL OF SHALLOW LINEAR FEATURE. DID NOT CONTAIN ANY FINDS/DATING

Finds (tick): None Pot Bone Flint Stone Burnt stone Glass
 Metal CBM Wood Leather

 Small Finds

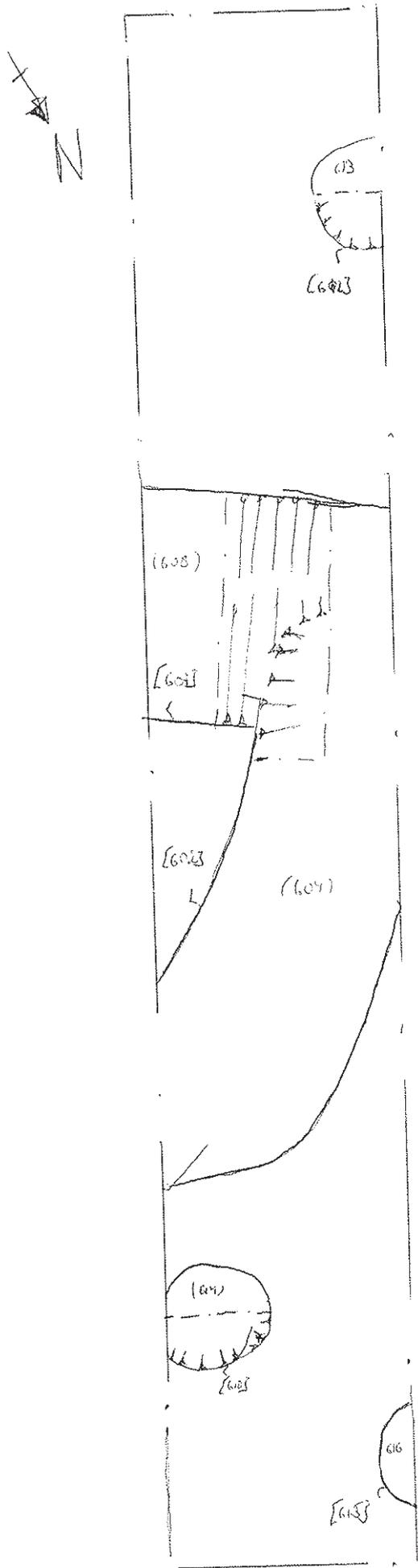
Recorder DCC

 Samples

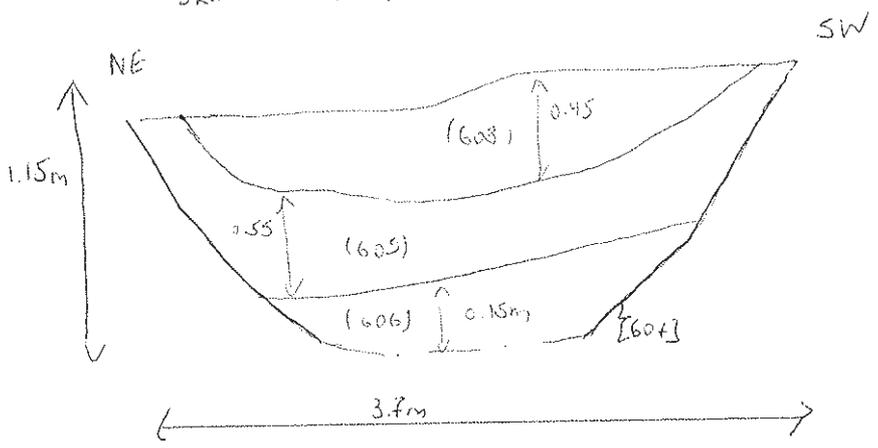
Date 03.11.16

 Building Materials

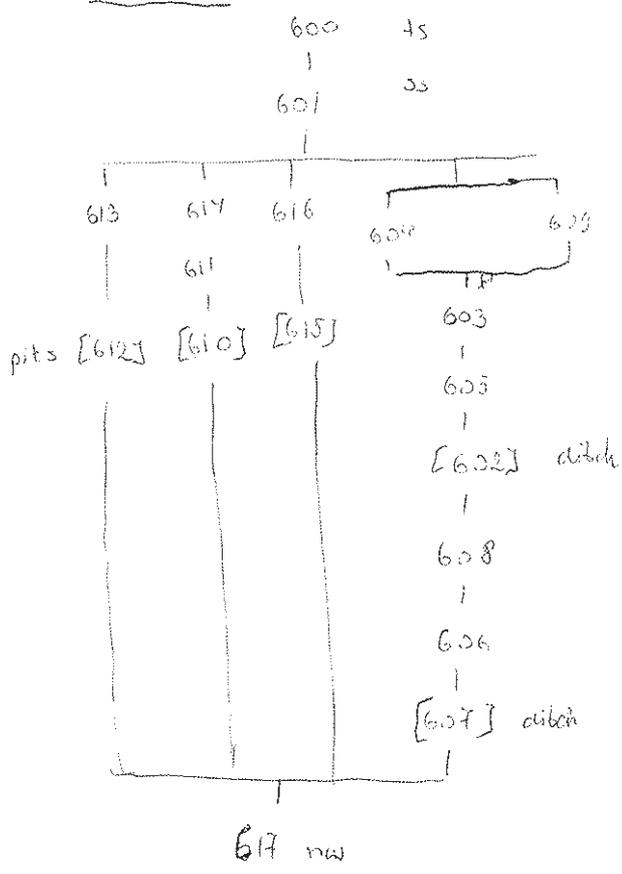
Initials



STRETCH OF DITCH [607]



Matrix



Topsoil. light brownish grey, sandy silt, loose, rare small stones
 ± 132.53 - 133.23

Subsoil. dead yellowish, brown, silty sand, friable, moderate small stones
 ± 133.05 - 132.13

Natural. steel reddish yellow sand, some gravelly sand, occasional patches of light brownish grey silt.
 ± 131.08 - ± 132.87



CONTEXT RECORD

Context No.

602

SITE X. A122, 2016

ADDITIONAL SHEETS:

TYPE CUT

Trench 6

Context Type: Deposit / Cut / Structure

Check Lists:

Site sub-div

Overlain by:

DEPOSIT:

Structure No.

Abutted by:

- 1. compaction
- 2. colour
- 3. composition
- 4. inclusion
- 5. thickness
- 6. extent
- 7. comments
- 8. method & conditions

Plan No.

Cut by:

600

Filled by: 603, 604, 605

CUT:

Section No.

Same as:

- 1. shape in plan
- 2. base/sides/top profile
- 3. dimension and depth
- 4. sketch
- 5. truncation
- 6. fill nos
- 7. other comments

600

Part of:

Co-Ordinates

Consists of:

Overlies:

Level

Butts:

MASONRY:

Slide No. 236-244

Cuts: E6 617, 606, 609

- 1. materials
- 2. size of bricks etc
- 3. finish of stones
- 4. coursing/bond
- 5. form
- 6. faces
- 7. bond
- 8. dimensions as found
- 9. other comments

Neg No. FH 103 15-17

Fill of:

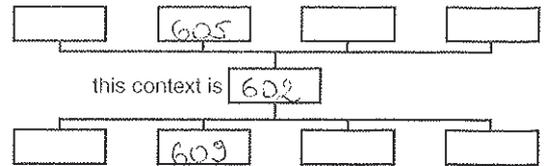
Matrix location

Relationships uncertain

Description (See check lists):

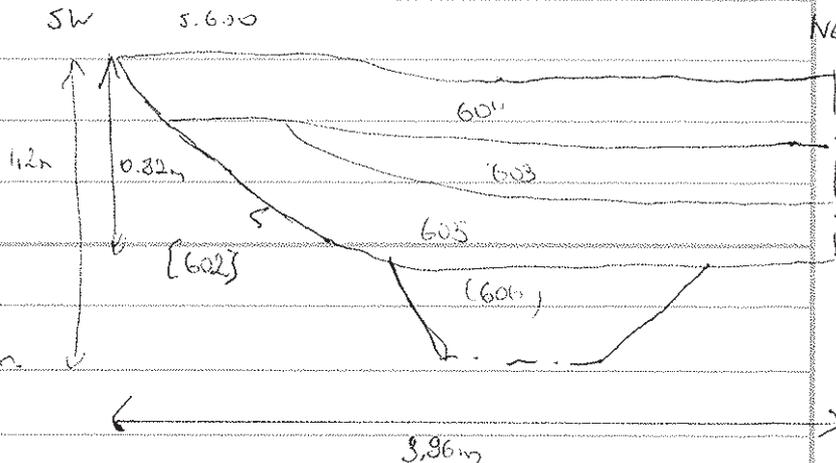
STRATIGRAPHIC MATRIX

- 1 Linear Curvedness
- 2 Pa Moderate Sloping, flat Base
- 3 9.5/0 1.75m
- 5 J [607]
- 6 603, 604, 605



SW 5.600

NE



Interpretation/Discussion:

Cut for ditch, probably Roman.

Truncates [607], most likely

while it still wasn't completely silted over.

~~Section not perpendicular to cut~~ Not very clear on surface

Finds (tick): None Pot Bone Flint Stone Burnt stone Glass
Metal CBM Wood Leather

Small Finds

Recorder SB

Samples

Date 03/11/2016

Building Materials

Initials



CONTEXT RECORD

Context No.

603

SITE X. A122. 2016

ADDITIONAL SHEETS:

TYPE fill

Trench 6

Context Type: Deposit / Cut / Structure

Check Lists:

Site sub-div

Overlain by: 604

DEPOSIT:

1. compaction
2. colour
3. composition
4. inclusion
5. thickness
6. extent
7. comments
8. method & conditions

Structure No.

Abutted by:

Plan No.

Cut by:

Filled by:

Section No.

Same as:

CUT:

1. shape in plan
2. base/sides/top profile
3. dimension and depth
4. sketch
5. truncation
6. fill nos
7. other comments

600

Part of:

Co-Ordinates

Consists of:

Overlies: 605

Level

Butts:

MASONRY:

1. materials
2. size of bricks etc
3. finish of stones
4. coursing/bond
5. form
6. faces
7. bond
8. dimensions as found
9. other comments

Slide No. 236-244

Cuts:

Neg No. #103 15-17

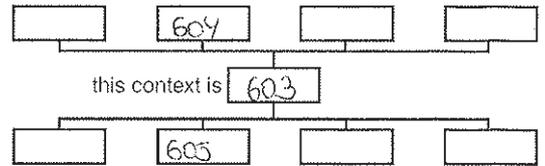
Fill of: [602]

Matrix location

Relationships uncertain

Description (See check lists):

STRATIGRAPHIC MATRIX



1 Soft

2 Dark brownish clay

3 Sandy silt, clays

4 Rare small stones, frequent ~~small~~ flecks of charcoal, well sorted

5 0.24m

6 1.75 / 20.8m

Sampled

8 Day varied conditions; hand excavations

Interpretation/Discussion:

Homogenous fill of ditch [602]. Contains frequent ~~small~~ charcoal.

Finds (tick): None [] Pot [x] Bone [x] Flint [] Stone [] Burnt stone [] Glass []
 Metal [] CBM [] Wood [] Leather []

 Small Finds

Recorder SB

 Samples

 \uparrow
 $\leftarrow 1 \rightarrow$

Date 03/11/2016

 Building Materials

Initials



CONTEXT RECORD

Context No.

604

SITE

X. 1122. 2016

ADDITIONAL SHEETS:

TYPE (Fill)

Trench

6

Context Type: Deposit / Cut / Structure

Check Lists:

Site sub-div

Overlain by: 601

DEPOSIT:

1. compaction
2. colour
3. composition
4. inclusion
5. thickness
6. extent
7. comments
8. method & conditions

Structure No.

Abutted by:

Plan No.

Cut by:

600

Filled by:

Section No.

Same as:

600

Part of:

CUT:

1. shape in plan
2. base/sides/top profile
3. dimension and depth
4. sketch
5. truncation
6. fill nos
7. other comments

Co-Ordinates

Consists of:

Overlies: 603, 605

Level

Butts:

MASONRY:

1. materials
2. size of bricks etc
3. finish of stones
4. coursing/bond
5. form
6. faces
7. bond
8. dimensions as found
9. other comments

Slide No.

236-244

Cuts:

Neg No.

PH 103 15-17

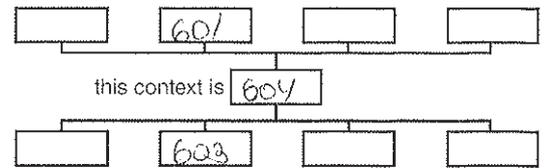
Fill of:

Matrix location

Relationships uncertain

Description (See check lists):

STRATIGRAPHIC MATRIX



1 friable

2 Dark brownish grey

3 Silty sand

4 Occasional small rounded stones, well sabel.

5 0.4

6 ~~0.75~~ 0.75 m

7 -

8 Dry hand excavation

Interpretation/Discussion:

Homogenous fill of pitch. Secondary

Finds (tick): None Pot Bone Flint Stone Burnt stone Glass
 Metal CBM Wood Leather

 Small Finds

Recorder JB

 Samples

Date 03/11/2016

 Building Materials

Initials



CONTEXT RECORD

Context No.

606

SITE X 9122.2016

ADDITIONAL SHEETS:

TYPE Fill

Trench 6

Context Type: Deposit / Cut / Structure

Check Lists:

Site sub-div

Overlain by: 609

DEPOSIT:

1. compaction
2. colour
3. composition
4. inclusion
5. thickness
6. extent
7. comments
8. method & conditions

Structure No.

Abutted by:

Plan No.

Cut by: E6021

Filled by:

CUT:

1. shape in plan
2. base/sides/top profile
3. dimension and depth
4. sketch
5. truncation
6. fill nos
7. other comments

Section No.

Same as:

600

Part of:

Co-Ordinates

Consists of:

Overlies: 617

MASONRY:

1. materials
2. size of bricks etc
3. finish of stones
4. coursing/bond
5. form
6. faces
7. bond
8. dimensions as found
9. other comments

Level

Butts:

Slide No. 236-244

Cuts:

Neg No. SH 103 15-17

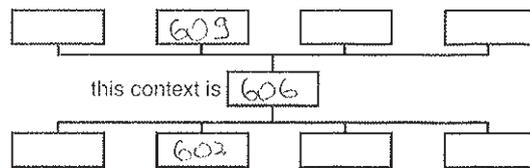
Fill of: E6079

Matrix location

Relationships uncertain

Description (See check lists):

STRATIGRAPHIC MATRIX



1 Soft

2 Med bluish gray

3 Sandy clay

4 Occasional core stones, occasional flecks of charcoal

5 0.24 6 1.4/0.5m

7 -

8 Void conditions; hand excavation

Interpretation/Discussion:

Fill of ditch, not fully excavated. Lab by E6021.

Homogenous, secondary.

Finds (tick): None Pot Bone Flint Stone Burnt stone Glass
 Metal CBM Wood Leather

△ Small Finds

Recorder SB

◇ Samples

Date 03/11/2016

⏏ Building Materials

Initials



CONTEXT RECORD

Context No.

607

SITE x. A122.2016

ADDITIONAL SHEETS:

TYPE Cut

Trench 6

Context Type: Deposit / Cut / Structure

Check Lists:

Site sub-div

Overlain by:

DEPOSIT:

Structure No.

Abutted by:

1. compaction
2. colour
3. composition
4. inclusion
5. thickness
6. extent
7. comments
8. method & conditions

Plan No.

Cut by:

600

Filled by: 603, 608, 609

Section No.

Same as:

600

Part of:

CUT:

1. shape in plan
2. base/sides/top profile
3. dimension and depth
4. sketch
5. truncation
6. fill nos
7. other comments

Co-Ordinates

Consists of:

Overlies:

Level

Butts:

MASONRY:

Slide No. 236, 244

Cuts: 617

1. materials
2. size of bricks etc
3. finish of stones
4. coursing/bond
5. form
6. faces
7. bond
8. dimensions as found
9. other comments

Neg No. 112 103 15-17

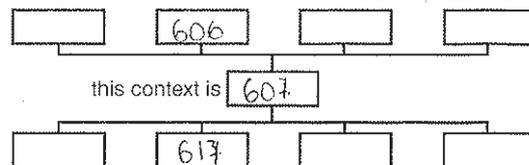
Fill of: 5

Matrix location

Relationships uncertain

Description (See check lists):

STRATIGRAPHIC MATRIX



1 Linear

2 Moderate sloping, base not reached

3 3.7m / 0.8 depth > 1.2m

5 TB E602J

6 606, 608, 609

7 -

8

Interpretation/Discussion:

Cut for enclosure ditch,
its base not reached (stopped at 1.2m).

Interrupted by Trench 6, ditch E602J while probably not yet
completely silted over. See also sketch section on back of trench sheet.

Probably Mid Iron Age.

Finds (tick): None Pot Bone Flint Stone Burnt stone Glass
Metal CBM Wood Leather

Small Finds

Recorder SB

Samples

Date 03/11/2016

Building Materials

Initials



CONTEXT RECORD

Context No.

608

SITE X. A122. 2016

ADDITIONAL SHEETS:

TYPE (i)

Trench 6

Context Type: Deposit / Cut / Structure

Check Lists:

Site sub-div

Overlain by: 600

DEPOSIT:

Structure No.

Abutted by:

- 1. compaction
- 2. colour
- 3. composition
- 4. inclusion
- 5. thickness
- 6. extent
- 7. comments
- 8. method & conditions

Plan No.

Cut by:

600

Filled by:

Section No.

Same as:

CUT:

5K

Part of:

- 1. shape in plan
- 2. base/sides/top profile
- 3. dimension and depth
- 4. sketch
- 5. truncation
- 6. fill nos
- 7. other comments

Co-Ordinates

Consists of:

Overlies: 603

Level

Butts:

MASONRY:

Slide No.

Cuts:

- 1. materials
- 2. size of bricks etc
- 3. finish of stones
- 4. coursing/bond
- 5. form 6. faces
- 7. bond
- 8. dimensions as found
- 9. other comments

Neg No.

Fill of: [607]

Matrix location

Relationships uncertain

Description (See check lists):

STRATIGRAPHIC MATRIX

1 Friable

2 Dark brownish grey

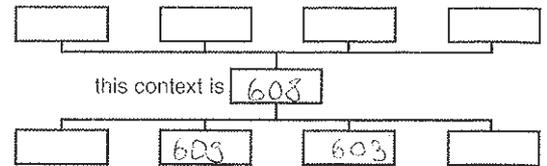
3 Silty sand

4 Occasional small rounded bones, well sorted

5 0.45 m 6 3.2 to 3m

7 -

8 Day, hand excavation



Interpretation/Discussion:

Secondary, homogeneous fill of ditch [607].

Might have filled in ditch same time as di (603) in ditch [602].

Any finds recovered are attributed to 603 due to similarity/ sameness of deposit.

Finds (tick): None [X] Pot [] Bone [] Flint [] Stone [] Burnt stone [] Glass [] Metal [] CBM [] Wood [] Leather []

Small Finds

Samples

Building Materials

Recorder SB

Date 23/11/2016

Initials



CONTEXT RECORD

Context No.

609

SITE X.9122.2016

ADDITIONAL SHEETS:

TYPE Fill

Trench 6

Context Type: Deposit / Cut / Structure

Check Lists:

Site sub-div

Overlain by: 608, 605

DEPOSIT:

Structure No.

Abutted by:

1. compaction
2. colour
3. composition
4. inclusion
5. thickness
6. extent
7. comments
8. method & conditions

Plan No.

Cut by: [602]

Filled by:

Section No.

Same as:

CUT:

SKETCH

Part of:

1. shape in plan
2. base/sides/top profile
3. dimension and depth
4. sketch
5. truncation
6. fill nos
7. other comments

Co-Ordinates

Consists of:

Overlies:

Level

Butts:

MASONRY:

Slide No.

Cuts:

1. materials
2. size of bricks etc
3. finish of stones
4. coursing/bond
5. form
6. faces
7. bond
8. dimensions as found
9. other comments

Neg No.

Fill of: [602]

Matrix location

Relationships uncertain

Description (See check lists):

1. Compact 2. Dried yellowish brown

3. Slightly clayey silt

4. frequent well sorted R+SA stones, small (15-40mm)

5. 0.55

6. 3.7 / > 0.5m

7 -

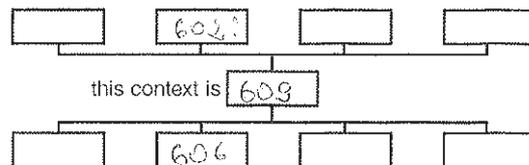
8. Vertical condition; hand excavation.

Interpretation/Discussion:

Homogeneous, secondary fill of ditch.

Cut by ditch [602], although relationship not recorded, as it was dug away.

STRATIGRAPHIC MATRIX



Finds (tick): None [] Pot [] Bone [] Flint [] Stone [] Burnt stone [] Glass []
 Metal [] CBM [] Wood [] Leather []

 Small Finds

Recorder SB

 Samples

Date 03/11/2016

 Building Materials

Initials



CONTEXT RECORD

Context No.

610

SITE x. A122. 2016

ADDITIONAL SHEETS:

TYPE PIT

Trench 6

Context Type: Deposit / Cut / Structure

Check Lists:

Site sub-div

Overlain by:

DEPOSIT:

Structure No.

Abutted by:

- 1. compaction
- 2. colour
- 3. composition
- 4. inclusion
- 5. thickness
- 6. extent
- 7. comments
- 8. method & conditions

Plan No.

Cut by: 611

Filled by: 611, 614

CUT:

Section No.

Same as:

- 1. shape in plan
- 2. base/sides/top profile
- 3. dimension and depth
- 4. sketch
- 5. truncation
- 6. fill nos
- 7. other comments

602

Part of:

Co-Ordinates

Consists of:

Overlies:

Level

Butts:

MASONRY:

Slide No. 252-255

Cuts: 614

- 1. materials
- 2. size of bricks etc
- 3. finish of stones
- 4. coursing/bond
- 5. form
- 6. faces
- 7. bond
- 8. dimensions as found
- 9. other comments

Neg No. FH 103 24-25

Fill of:

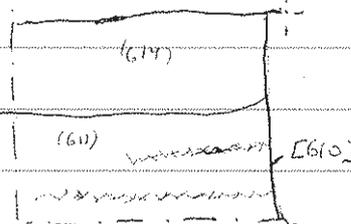
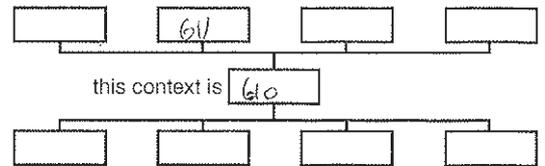
Matrix location

Relationships uncertain

Description (See check lists):

STRATIGRAPHIC MATRIX

- 1 Circular
- 2 Vertical sides; base?; undercut, base?
- 3 1.25/1.1 depth - 1.5m
- 4 No truncation
- 6 611, 614
- 7 -



Interpretation/Discussion:

Cut for pit. Bottom not reached during excavation but angled - depth 1.5m.

One of the several pits in trench 6, located outside enclosure ditch [607]. Contains pot & flint.

Finds (tick): None Pot Bone Flint Stone Burnt stone Glass
 Metal CBM Wood Leather

Small Finds

Samples

Building Materials

Recorder SJB

Date 03/11/2016

Initials



CONTEXT RECORD

Context No.

611

SITE
x. A122. 2016

ADDITIONAL SHEETS:

TYPE Fill

Trench 6

Context Type: Deposit / Cut / Structure

Check Lists:

Site sub-div

Overlain by: 614

DEPOSIT:

Structure No.

Abutted by:

1. compaction
2. colour
3. composition
4. inclusion
5. thickness
6. extent
7. comments
8. method & conditions

Plan No.

Cut by:

6

Filled by:

CUT:

Section No.

Same as:

1. shape in plan
2. base/sides/top profile
3. dimension and depth
4. sketch
5. truncation
6. fill nos
7. other comments

602

Part of:

Co-Ordinates

Consists of:

Overlies: 617

MASONRY:

Level

Butts:

1. materials
2. size of bricks etc
3. finish of stones
4. coursing/bond
5. form
6. faces
7. bond
8. dimensions as found
9. other comments

Slide No. 252-255

Cuts:

Neg No. F1103 24-25

Fill of: [610]

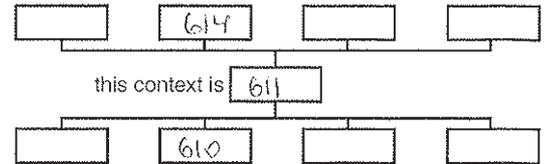
Matrix location

Relationships uncertain

Description (See check lists):

STRATIGRAPHIC MATRIX

1



2 Acid brownish grey

3 Silty clayey sand

4 Cont charcoal lenses

5 20.48m 20.56m 6 1.25/1.1m

7 Sampled

8 Dry, sunny; hand excavated

Interpretation/Discussion:

Fill of pit, contains lenses of charcoal - extent sampled.

Finds (tick): None Pot Bone Flint Stone Burnt stone Glass
 Metal CBM Wood Leather

 Small Finds

Recorder SJB

 Samples

4

Date 03/11/2016

 Building Materials

Initials



CONTEXT RECORD

Context No.

612

SITE
X. A122, 2016

ADDITIONAL SHEETS:

TYPE *CUT*Trench *6*

Context Type: Deposit / Cut / Structure

Check Lists:

Site sub-div

Overlain by: *61*

DEPOSIT:

Structure No.

Abutted by:

1. compaction
2. colour
3. composition
4. inclusion
5. thickness
6. extent
7. comments
8. method & conditions

Plan No.

Cut by:

*600*Filled by: *613*

CUT:

Section No.

Same as:

609

Part of:

1. shape in plan
2. base/sides/top profile
3. dimension and depth
4. sketch
5. truncation
6. fill nos
7. other comments

Co-Ordinates

Consists of:

Overlies:

Level

Butts:

MASONRY:

Slide No. *267-271*Cuts: *617*

1. materials
2. size of bricks etc
3. finish of stones
4. coursing/bond
5. form 6. faces
7. bond
8. dimensions as found
9. other comments

Neg No. *AH 103 28-29*

Fill of:

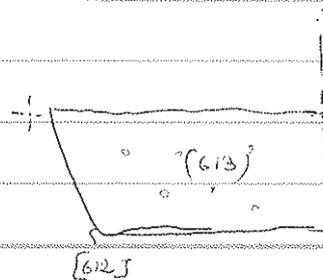
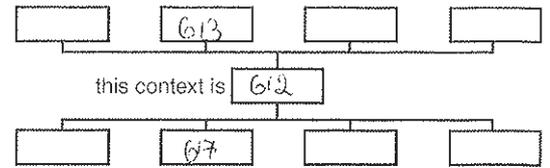
Matrix location

Relationships uncertain

Description (See check lists):

STRATIGRAPHIC MATRIX

- 1 Circular
- 2 Hexa vertical sides, flat base
- 3 1.2/0.3 depth -0.44
- 5 NO. TRUNCATION
- 6 (613)
- 7 -



Interpretation/Discussion:

Cut for pit. located within enclosure ditch 6005; but under it related to it. Some Has some small bits of pot. (1A?)

Finds (tick): None Pot Bone Flint Stone Burnt stone Glass
 Metal CBM Wood Leather

Small Finds

Recorder *sb*

Samples

Date *03/11/2016*

Building Materials

Initials



CONTEXT RECORD

Context No.

613

SITE X. A122. 2016

ADDITIONAL SHEETS:

TYPE fill

Trench 6

Context Type: Deposit / Cut / Structure

Check Lists:

Site sub-div

Overlain by: 601

DEPOSIT:

Structure No.

Abutted by:

1. compaction
2. colour
3. composition
4. inclusion
5. thickness
6. extent
7. comments
8. method & conditions

Plan No.

Cut by:

600

Filled by:

Section No.

Same as:

602

Part of:

CUT:

Co-Ordinates

Consists of:

1. shape in plan
2. base/sides/top profile
3. dimension and depth
4. sketch
5. truncation
6. fill nos
7. other comments

Level

Butts:

Slide No. 267-271

Cuts:

MASONRY:

Neg No. FH 103 28-29

Fill of: [612]

1. materials
2. size of bricks etc
3. finish of stones
4. coursing/bond
5. form
6. faces
7. bond
8. dimensions as found
9. other comments

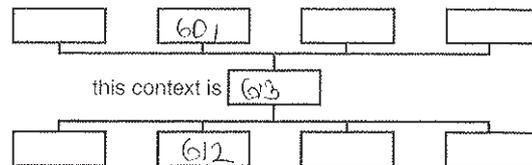
Matrix location

Relationships uncertain

Description (See check lists):

STRATIGRAPHIC MATRIX

- 1 Friable
- 2 Hard brownish grey
- 3 Silty sand
- 4 One small stone, well sorted,
- 5 0.44
- 6 1.2/0.9
- 7 -



8 Day, sunny; hand excavation

Interpretation/Discussion:

Secondary fill of pit.
Only finds are two pieces of pot.

Finds (tick): None [] Pot [x] Bone [] Flint [] Stone [] Burnt stone [] Glass []
Metal [] CBM [] Wood [] Leather []

 Small Finds

 Samples

 Building Materials

Recorder SPB

Date 03/11/2016

Initials



CONTEXT RECORD

Context No.

614

SITE X.A122.2016

ADDITIONAL SHEETS:

TYPE fill

Trench 6

Context Type: Deposit / Cut / Structure

Check Lists:

Site sub-div

Overlain by: 601

DEPOSIT:

Structure No.

Abutted by:

- 1. compaction
- 2. colour
- 3. composition
- 4. inclusion
- 5. thickness
- 6. extent
- 7. comments
- 8. method & conditions

Plan No.

Cut by:

Filled by:

Section No.

Same as:

CUT:

602

Part of:

- 1. shape in plan
- 2. base/sides/top profile
- 3. dimension and depth
- 4. sketch
- 5. truncation
- 6. fill nos
- 7. other comments

Co-Ordinates

Consists of:

Overlies: 617

Level

Butts:

MASONRY:

Slide No. 252-255

Cuts:

- 1. materials
- 2. size of bricks etc
- 3. finish of stones
- 4. coursing/bond
- 5. form 6. faces
- 7. bond
- 8. dimensions as found
- 9. other comments

Neg No. FH 103 24-25

Fill of: [610]

Matrix location

Relationships uncertain

Description (See check lists):

STRATIGRAPHIC MATRIX

1 friable



2 Red greyish Brown

this context is 614

3 Silty sand

4 Rare charcoal

5 0.48

6 1.25/1.1m

7 -

8 Day quarry; hand excavation

Interpretation/Discussion:

Upper fill of pit. Homogenous.

Contains flint + Bone.

Finds (tick): None [] Pot Bone [] Flint Stone [] Burnt stone [] Glass []
 Metal [] CBM [] Wood [] Leather []

Small Finds

Recorder SB

Samples

Date 03/11/2016

Building Materials

Initials



CONTEXT RECORD

Context No.

615

SITE X.A122.2016

ADDITIONAL SHEETS:

TYPE CUT

Trench 6

Context Type: Deposit / Cut / Structure

Check Lists:

Site sub-div

Overlain by:

DEPOSIT:

Structure No.

Abutted by:

1. compaction
2. colour
3. composition
4. inclusion
5. thickness
6. extent
7. comments
8. method & conditions

Plan No.

Cut by:

600

Filled by: 616

CUT:

Section No.

Same as:

1. shape in plan
2. base/sides/top profile
3. dimension and depth
4. sketch
5. truncation
6. fill nos
7. other comments

Co-Ordinates

Consists of:

Overlies:

Level

Butts:

MASONRY:

Slide No.

Cuts: 617

1. materials
2. size of bricks etc
3. finish of stones
4. coursing/bond
5. form 6. faces
7. bond
8. dimensions as found
9. other comments

Neg No.

Fill of:

Matrix location

Relationships uncertain

Description (See check lists):

STRATIGRAPHIC MATRIX

1 Circled (?) (extends beyond 2.0 E)

2

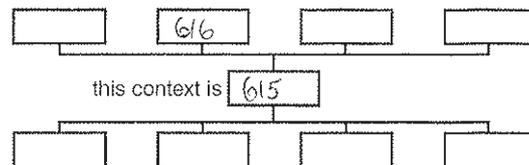
3 1.1 / 0.5 depth - ?

4 See back of trench sheet

5 No truncation

6 (616)

7 Not excavated



Interpretation/Discussion:

Cut for pit (unexcavated)

Finds (tick): None Pot Bone Flint Stone Burnt stone Glass
 Metal CBM Wood Leather

 Small Finds

Recorder SB

 Samples

Date 03/11/2016

 Building Materials

Initials



CONTEXT RECORD

Context No.

616

SITE X. A122.2016

ADDITIONAL SHEETS:

TYPE Fill

Trench 6

Context Type: Deposit / Cut / Structure

Check Lists:

Site sub-div

Overlain by: 601

DEPOSIT:

Structure No.

Abutted by:

- 1. compaction
- 2. colour
- 3. composition
- 4. inclusion
- 5. thickness
- 6. extent
- 7. comments
- 8. method & conditions

Plan No.

Cut by:

600

Filled by:

Section No.

Same as:

CUT:

Co-Ordinates

Consists of:

- 1. shape in plan
- 2. base/sides/top profile
- 3. dimension and depth
- 4. sketch
- 5. truncation
- 6. fill nos
- 7. other comments

Level

Butts:

MASONRY:

Slide No.

Cuts:

- 1. materials
- 2. size of bricks etc
- 3. finish of stones
- 4. coursing/bond
- 5. form 6. faces
- 7. bond
- 8. dimensions as found
- 9. other comments

Neg No.

Fill of: [615]

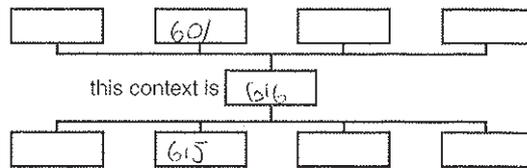
Matrix location

Relationships uncertain

Description (See check lists):

STRATIGRAPHIC MATRIX

- 1 Friable
- 2 Mild greyish brown
- 3 Silty sand
- 4 Red spongy
- 5 -
- 6 -
- 7 Not exc. 8 Not exc.



Interpretation/Discussion:

Hom fill of pit. Not excavated.

Finds (tick): None Pot [] Bone [] Flint [] Stone [] Burnt stone [] Glass []
 Metal [] CBM [] Wood [] Leather []

Small Finds

Recorder 503

Samples

Date 03/11/2016

Building Materials

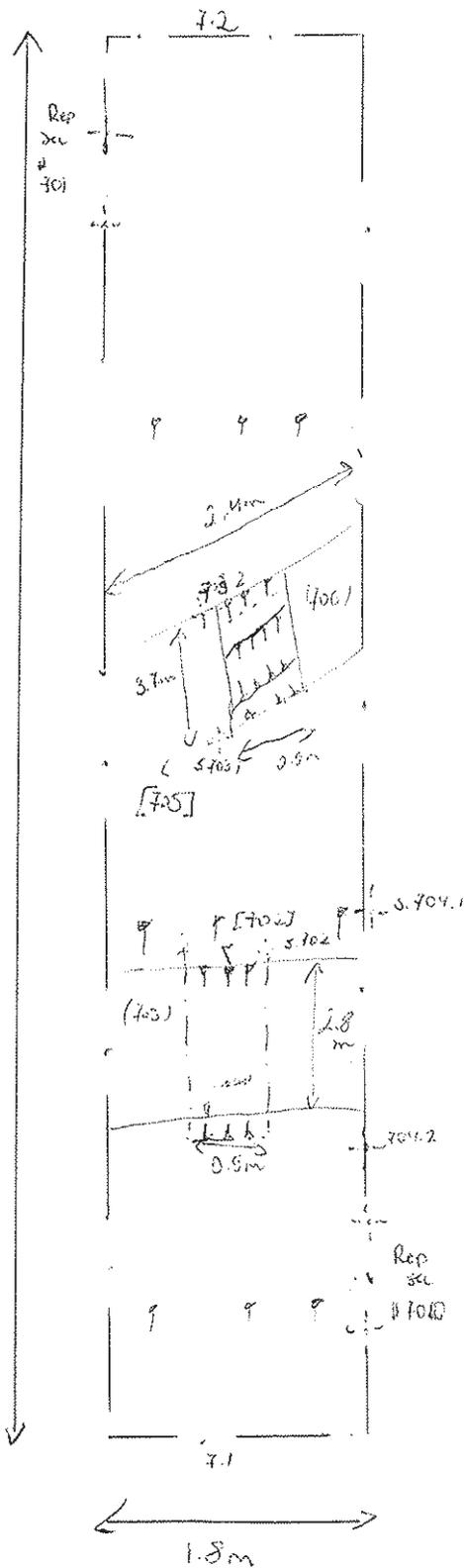
Initials

N ↙

Trench photo

dig: 126-129
film # 100 27-30

30m



Topsoil: loose, light brownish gray,
sandy silt, all SA+ASA stones
↗

Subsoil: loose, light yellowish brown
silty sand, moderate SA+SR+AR stones
↗



CONTEXT RECORD

Context No.

702

SITE

X.P122.2016

ADDITIONAL SHEETS:

TYPE

cut

Trench

7

Context Type: Deposit / Cut / Structure

Check Lists:

Site sub-div

Overlain by:

DEPOSIT:

1. compaction
2. colour
3. composition
4. inclusion
5. thickness
6. extent
7. comments
8. method & conditions

Structure No.

Abutted by:

Plan No.

700

Cut by:

Filled by: 703, 704

Section No.

702 + 704

Same as:

Part of:

CUT:

1. shape in plan
2. base/sides/top profile
3. dimension and depth
4. sketch
5. truncation
6. fill nos
7. other comments

Co-Ordinates

Consists of:

Overlies:

Level

Butts:

MASONRY:

1. materials
2. size of bricks etc
3. finish of stones
4. coursing/bond
5. form
6. faces
7. bond
8. dimensions as found
9. other comments

Slide No. 168-171

Cuts: nat

Neg No. 5#101

Fill of: 7

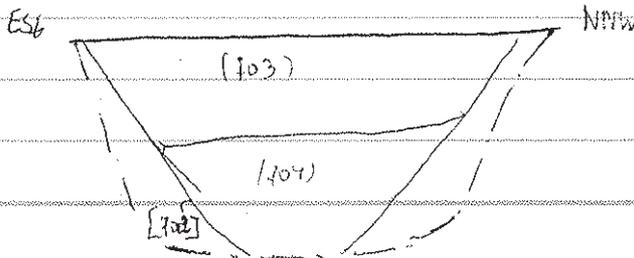
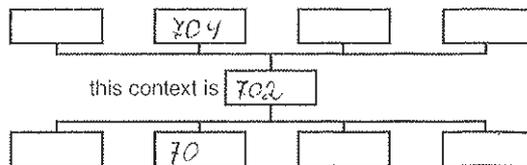
Matrix location

Relationships uncertain

Description (See check lists):

- 1 linear
- 2 Moderate sloping, base not reached
- 3 ~~3.16m~~ / => 1.8 depth > 0.8 (1.3m - advanced).
- 4 No truncation
- 5 703, 704
- 6 Nat bottomal

STRATIGRAPHIC MATRIX



Interpretation/Discussion:

cut for an enclosure ditch ~~(?)~~.

Consists of two homogeneous fills; overcut during excavation (under natural)

Not excavated beyond depth of 0.8m due to H&S.

Recorded in S. 702 + 704 (section of trench itself, see pic for S. 702)

Small piece of JBA/EIA pb found + flint:

Finds (tick): None Pot Bone Flint Stone Burnt stone Glass
 Metal CBM Wood Leather

Small Finds

Samples

Building Materials

Recorder

SB

Date

28/10/2016

Initials



CONTEXT RECORD

Context No.

703

SITE

x. A122

ADDITIONAL SHEETS:

TYPE

fill

Trench

7

Context Type: Deposit / Gut / Structure

Check Lists:

Site sub-div

Overlain by:

701

DEPOSIT:

1. compaction
2. colour
3. composition
4. inclusion
5. thickness
6. extent
7. comments
8. method & conditions

Structure No.

Abutted by:

Plan No.

Cut by:

700

Filled by:

Section No.

Same as:

702 + 704

Part of:

CUT:

1. shape in plan
2. base/sides/top profile
3. dimension and depth
4. sketch
5. truncation
6. fill nos
7. other comments

Co-Ordinates

Consists of:

Overlies:

704

Level

Butts:

MASONRY:

1. materials
2. size of bricks etc
3. finish of stones
4. coursing/bond
5. form
6. faces
7. bond
8. dimensions as found
9. other comments

Slide No.

168 (17)

Cuts:

Neg No. FA 101

Fill of:

[702]

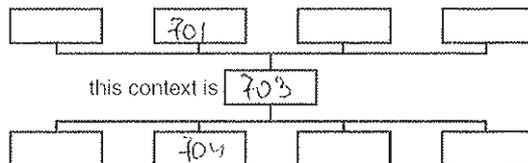
Matrix location

Relationships uncertain

Description (See check lists):

- 1 Very loose
- 2 Light yellowish brown
- 3 Sandy silt
- 4 Occasional small to med R+SD+SQ stones well sorted
- 5 0.32#
- 6 2.4 / > 1.3 m
- 7 -
- 8 Dry, overcast; final excavation

STRATIGRAPHIC MATRIX



Interpretation/Discussion:

Homogenous fill of enclosure ditch [702]
 Final silting over of ditch.
 Pot + flint found.

Finds (tick): None [] Pot [x] Bone [] Flint [x] Stone [] Burnt stone [] Glass []
 Metal [] CBM [] Wood [] Leather []



Small Finds

Recorder

SB



Samples

Date

23/10/2016



Building Materials

Initials



CONTEXT RECORD

Context No.

704

SITE

X. A122. 2016

ADDITIONAL SHEETS:

TYPE Fill

Trench

7

Context Type: Deposit / Cut / Structure

Check Lists:

Site sub-div

Overlain by:

703

DEPOSIT:

1. compaction
2. colour
3. composition
4. inclusion
5. thickness
6. extent
7. comments
8. method & conditions

Structure No.

Abutted by:

Plan No.

Cut by:

7

Filled by:

CUT:

1. shape in plan
2. base/sides/top profile
3. dimension and depth
4. sketch
5. truncation
6. fill nos
7. other comments

Section No.

Same as:

702

Part of:

Co-Ordinates

Consists of:

Overlies: no

MASONRY:

1. materials
2. size of bricks etc
3. finish of stones
4. coursing/bond
5. form
6. faces
7. bond
8. dimensions as found
9. other comments

Level

Butts:

Slide No.

168-171

Cuts:

Neg No.

FH 101 27-28

Fill of:

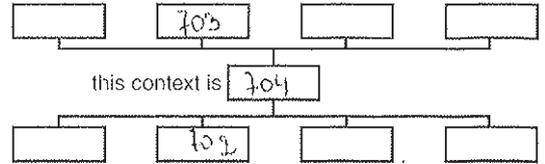
[702]

Matrix location

Relationships uncertain

Description (See check lists):

STRATIGRAPHIC MATRIX



1 friable

2 light reddish brown

3 clayey sand

4 Moderate small big stones (R+SA+A+SA) med soil.

5 0.48 6 1.55 (R) / 1.3m (w)

7 -

8 Day, overcast, hand excavation

Interpretation/Discussion:

Secondary fill of enclosure ditch.

No finds.

Finds (tick): None Pot Bone Flint Stone Burnt stone Glass
 Metal CBM Wood Leather



Small Finds

Recorder

SB



Samples

Date

28/10/2016



Building Materials

Initials



CONTEXT RECORD

Context No.

705

SITE
X. 0122. 2016

ADDITIONAL SHEETS:

TYPE *Cut*

Trench 7

Context Type: Deposit / Cut / Structure

Check Lists:

Site sub-div

Overlain by:

DEPOSIT:

Structure No.

Abutted by:

- 1. compaction
- 2. colour
- 3. composition
- 4. inclusion
- 5. thickness
- 6. extent
- 7. comments
- 8. method & conditions

Plan No.
700

Cut by:

Filled by: 706, 707, 708

CUT:

Section No.
703

Same as:

Part of:

- 1. shape in plan
- 2. base/sides/top profile
- 3. dimension and depth
- 4. sketch
- 5. truncation
- 6. fill nos
- 7. other comments

Co-Ordinates

Consists of:

Overlies:

Level

Butts:

MASONRY:

Slide No. 172-174

Cuts: *nd*

- 1. materials
- 2. size of bricks etc
- 3. finish of stones
- 4. coursing/bond
- 5. form
- 6. faces
- 7. bond
- 8. dimensions as found
- 9. other comments

Neg No. 101 18:30

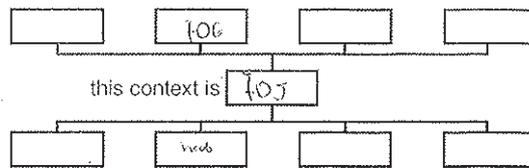
Fill of:

Matrix location

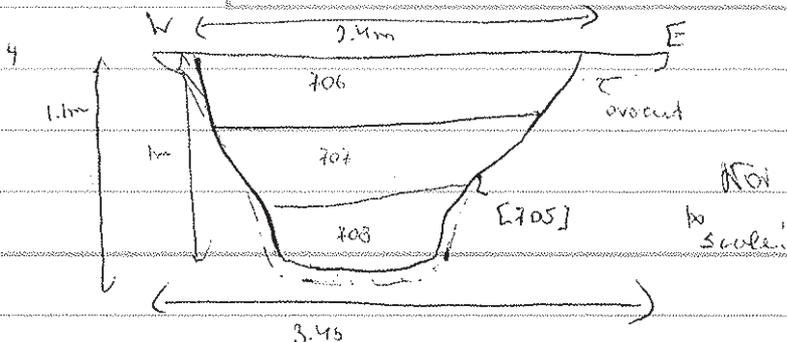
Relationships uncertain

Description (See check lists):

STRATIGRAPHIC MATRIX



- 1 Linear
- 2 Stepped sides (steep - near vertical); flat base
- 3 2.4 / 2.9 depth - 1m
- 5 K0 truncation
- 6 706, 707, 708
- 7 -



Interpretation/Discussion:

Cut for a ditch, running SSE-NWN.
 Not very clear in plan due to gutter/baton.
 Located inside enclosure ditch (702), unclear relationship with it, as they don't physically meet in trench 7.
 No finds except two pieces of worked flint.

Finds (tick): None Pot Bone Flint Stone Burnt stone Glass
 Metal CBM Wood Leather

- Small Finds
- Samples
- Building Materials

Recorder *SB*
 Date *23/10/2016*
 Initials



CONTEXT RECORD

Context No.

706

SITE
y. A122. 2016

ADDITIONAL SHEETS:

TYPE
Fill

Trench 2

Context Type: Deposit / Cut / Structure

Check Lists:

Site sub-div

Overlain by: 701

DEPOSIT:

Structure No.

Abutted by:

1. compaction
2. colour
3. composition
4. inclusion
5. thickness
6. extent
7. comments
8. method & conditions

Plan No.

Cut by:

700

Filled by:

CUT:

Section No.

Same as:

1. shape in plan
2. base/sides/top profile
3. dimension and depth
4. sketch
5. truncation
6. fill nos
7. other comments

703

Part of:

Co-Ordinates

Consists of:

Overlies: 707, reb

MASONRY:

Level

Butts:

1. materials
2. size of bricks etc
3. finish of stones
4. coursing/bond
5. form
6. faces
7. bond
8. dimensions as found
9. other comments

Slide No. 172-179

Cuts:

Neg No. FH 101 28-30

Fill of: [705]

Matrix location

Relationships uncertain

Description (See check lists):

STRATIGRAPHIC MATRIX

1 Very coarse (dust-like)

2 Light brownish yellow

3 Sandy silt

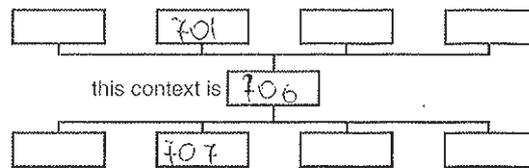
4 Reddish small & fine stones, occasional bigger R stones

5 0.36

6 2.4 x 5 (v)

7 -

8 Dry, some sunny spells; hard excavation



Interpretation/Discussion:

Upper, homogeneous fill of ditch very coarse, dust like material.

Finds (tick): None [] Pot [] Bone [] Flint [x] Stone [] Burnt stone [] Glass []
 Metal [] CBM [] Wood [] Leather []

 Small Finds
Recorder
SB
 Samples
Date
23/10/2016
 Building Materials

Initials



CONTEXT RECORD

Context No.

707

SITE X. A122. 2016

ADDITIONAL SHEETS:

TYPE fill

Trench 7

Context Type: Deposit / Cut / Structure

Check Lists:

Site sub-div

Overlain by: 706

DEPOSIT:

1. compaction
2. colour
3. composition
4. inclusion
5. thickness
6. extent
7. comments
8. method & conditions

Structure No.

Abutted by:

Plan No.

Cut by:

7 -

Filled by:

Section No.

Same as:

703

Part of:

CUT:

1. shape in plan
2. base/sides/top profile
3. dimension and depth
4. sketch
5. truncation
6. fill nos
7. other comments

Co-Ordinates

Consists of:

Overlies: 708

Level

Butts:

MASONRY:

1. materials
2. size of bricks etc
3. finish of stones
4. coursing/bond
5. form
6. faces
7. bond
8. dimensions as found
9. other comments

Slide No. 72 - 174

Cuts:

Neg No. SA 101 28-30

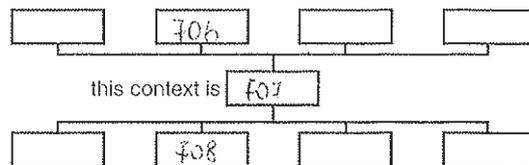
Fill of: [705]

Matrix location

Relationships uncertain

Description (See check lists):

STRATIGRAPHIC MATRIX



1 friable

2 light reddish brown

3 Sandy silt

4. Frequent R-15R stones, med sized. (20-60mm).

5 0.24

6 2.2 / 0.9m

7 -

8 Dry, some sunshine; hand excavation

Interpretation/Discussion:

Secondary fill of ditch. Contains frequent R stones.
No finds.

Finds (tick): None Pot Bone Flint Stone Burnt stone Glass
Metal CBM Wood Leather

 Small Finds

Recorder SA

 Samples

Date 28/10/2016

 Building Materials

Initials



CONTEXT RECORD

Context No.

708

SITE
X. B122. 7016

ADDITIONAL SHEETS:

TYPE *fill*Trench *1*

Context Type: Deposit / Cut / Structure

Check Lists:

Site sub-div

Overlain by: *707*

DEPOSIT:

Structure No.

Abutted by:

1. compaction
2. colour
3. composition
4. inclusion
5. thickness
6. extent
7. comments
8. method & conditions

Plan No.

Cut by:

Filled by:

Section No.

Same as:

CUT:

703

Part of:

1. shape in plan
2. base/sides/top profile
3. dimension and depth
4. sketch
5. truncation
6. fill nos
7. other comments

Co-Ordinates

Consists of:

Overlies: *709*

Level

Butts:

MASONRY:

Slide No. *172 171*

Cuts:

1. materials
2. size of bricks etc
3. finish of stones
4. coursing/bond
5. form 6. faces
7. bond
8. dimensions as found
9. other comments

Neg No. *101 20-30*Fill of: *[705]*

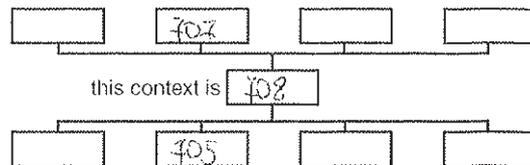
Matrix location

Relationships uncertain

Description (See check lists):

STRATIGRAPHIC MATRIX

- 1 friable
- 2 Mid reddish brown
- 3 Silty sand
- 4 Reddish small to med R+SR; SA 56325
- 5 0.4m
- 6 1.8/0.5m *7 -*
- 8 Dry; hand excavation



Interpretation/Discussion:

Basal, sandy fill of ditch. Contains some lenses of redeposited natural

Finds (tick): None Pot Bone Flint Stone Burnt stone Glass
 Metal CBM Wood Leather

Small Finds

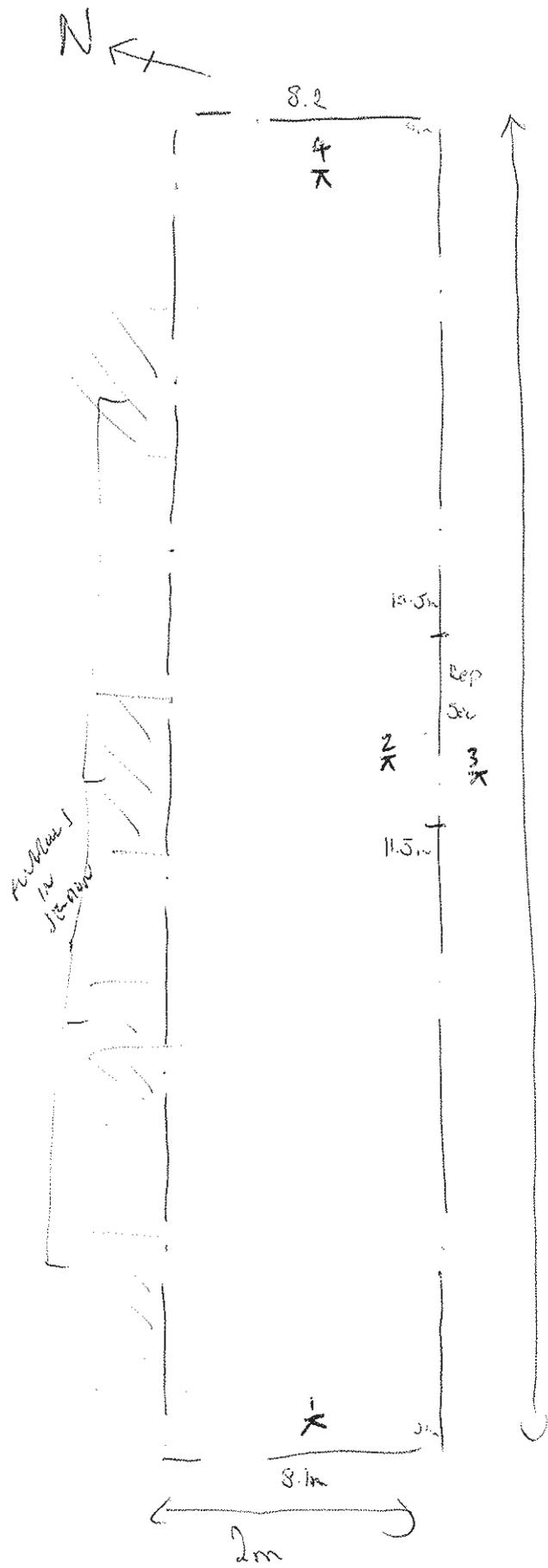
Recorder *SB*

Samples

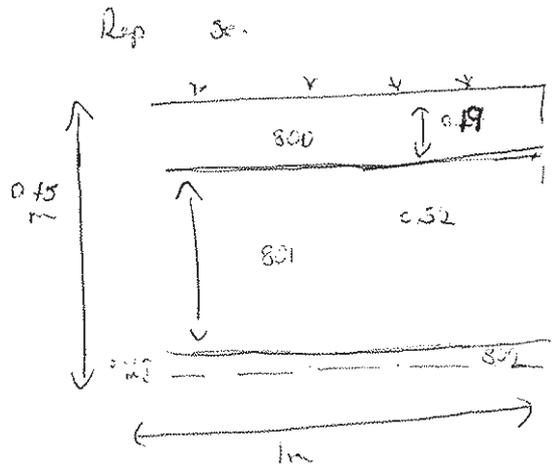
Date *28/10/2016*

Building Materials

Initials



Rep sec. dij. 124-125
 film #100 25-26
 Trench photos dij. 120-123
 film #100 21-24



30m



SITE <i>X. A122. 2016.</i>	EVALUATION TRENCH RECORD SHEET	Trench No. <i>9.</i>
-------------------------------	---------------------------------------	-------------------------

Trench orientation <i>NNE - SSW.</i>	Grid reference	Field No.
Length <i>30</i>	Width <i>2</i>	Average depth to top of natural
		Was archaeology present? <i>Y</i>
Plan Nos? <i>900</i>	Section Nos? <i>900, 901</i>	Were finds recovered? <i>Y.</i>

If a trench contains only a small number of contexts, and requires only one or two plans and sections, list plans and sections on this sheet. If the trench contains large numbers of contexts use a conventional context check list and plan and section list sheets as necessary.

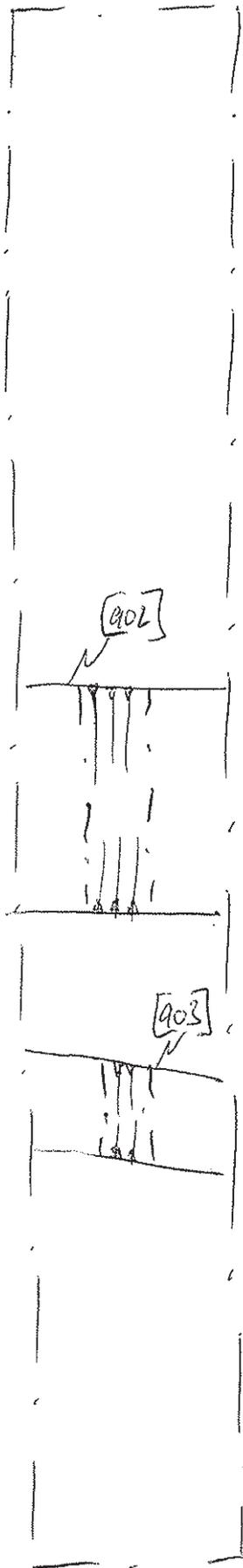
Context check list / Descriptions

Context No.	Description
<i>900</i>	<i>Present topsoil/ploughsoil</i>
<i>901</i>	<i>Subsoil</i>
<i>902</i>	<i>DITCH.</i>
<i>903</i>	<i>DITCH.</i>
<i>904</i>	<i>Gr. of [902]</i>
<i>905</i>	↓
<i>906</i>	
<i>907</i>	
<i>908</i>	
<i>909</i>	<i>Gr. of [903]</i>
<i>910.</i>	↓
<i>911-</i>	Natural (describe)

Brief description of archaeology/comments

2 DITCHES, PLoughED TO SE, ON THE BASIS OF THE GEOPHYSICS THE TRAILWAY [903] + THE ENCLOSURE [902]

Recorder <i>ADD.</i>
Date <i>3/11/2016.</i>





CONTEXT RECORD

Context No.

902

SITE X. 1722-2016.

ADDITIONAL SHEETS:

TYPE *CUT*

Trench *9.*

Context Type: Deposit / Cut / Structure

Check Lists:

Site sub-div

Overlain by:

DEPOSIT:

Structure No.

Abutted by:

- 1. compaction
- 2. colour
- 3. composition
- 4. inclusion
- 5. thickness
- 6. extent
- 7. comments
- 8. method & conditions

Plan No.

900.

Cut by:

Filled by: *904, 905, 906, 907, 908.*

CUT:

Section No.

900.

Same as:

Part of:

- 1. shape in plan
- 2. base/sides/top profile
- 3. dimension and depth
- 4. sketch
- 5. truncation
- 6. fill nos
- 7. other comments

Co-Ordinates

Consists of:

Overlies:

Level

Butts:

MASONRY:

Slide No.

Cuts: *911*

- 1. materials
- 2. size of bricks etc
- 3. finish of stones
- 4. coursing/bond
- 5. form
- 6. faces
- 7. bond
- 8. dimensions as found
- 9. other comments

Neg No.

Fill of:

Matrix location


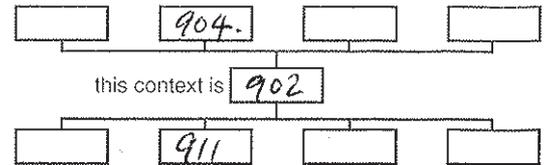
Relationships uncertain

Description (See check lists):

- 1. LINEAR (c. E-W).
- 2. 1.00' DEEP, SLIGHTLY IRREGULAR, NARROW FLAT BASE.

W. 3.8m D - 1.28m.

STRATIGRAPHIC MATRIX



Interpretation/Discussion:

DITCH - PART OF ENCLOSURE BASED ON GEOPHYSICS.
 LEFT OPEN TO SIFT UP MANUALLY, FEW FINDS, RELATIVELY
 SIMPLE.

Finds (tick): None Pot Bone Flint Stone Burnt stone Glass
 Metal CBM Wood Leather

- Small Finds
- Samples
- Building Materials

Recorder *NSD.*
 Date *3/14/16.*
 Initials



CONTEXT RECORD

Context No.

903

SITE X. A22. 2016.

ADDITIONAL SHEETS:

TYPE cut

Trench 9.

Context Type: Deposit / Cut / Structure

Check Lists:

Site sub-div

Overlain by:

DEPOSIT:

Structure No.

Abutted by:

- 1. compaction
- 2. colour
- 3. composition
- 4. inclusion
- 5. thickness
- 6. extent
- 7. comments
- 8. method & conditions

Plan No.

900

Cut by:

Filled by: (909), (910)

Section No.

901.

Same as:

Part of:

CUT:

- 1. shape in plan
- 2. base/sides/top profile
- 3. dimension and depth
- 4. sketch
- 5. truncation
- 6. fill nos
- 7. other comments

Co-Ordinates

Consists of:

Overlies:

Level

Butts:

MASONRY:

Slide No.

Cuts: (911)

- 1. materials
- 2. size of bricks etc
- 3. finish of stones
- 4. coursing/band
- 5. form
- 6. faces
- 7. bond
- 8. dimensions as found
- 9. other comments

Neg No.

Fill of:

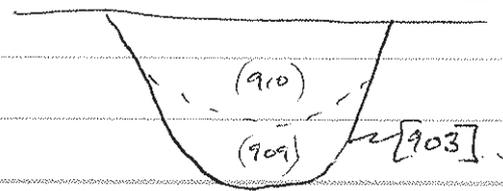
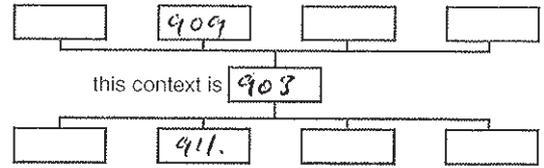
Matrix location

Relationships uncertain

Description (See check lists):

- 1. LINEAR ~~LINE~~ (SE-NW).
- 2. V. STEEP SIDES, BROAD ROUNDED BASE.
- 3. W. - 1.8m D - 1.2m.

STRATIGRAPHIC MATRIX



Interpretation/Discussion:

DITCH - PROBABLY PART OF TRACKWAY INDICATED ON GEOPHYSICS.

Finds (tick): None [] Pot [] Bone [] Flint [] Stone [] Burnt stone [] Glass [] Metal [] CBM [] Wood [] Leather []

- Small Finds
- Samples
- Building Materials

Recorder *MS*
Date 8/11/16.
Initials



CONTEXT RECORD

Context No.

904

SITE X. A122. 2016.

ADDITIONAL SHEETS:

TYPE *FL*

Trench 9.

Context Type: Deposit / Cut / Structure

Check Lists:

Site sub-div

Overlain by: 905, 906, 907

DEPOSIT:

1. compaction
2. colour
3. composition
4. inclusion
5. thickness
6. extent
7. comments
8. method & conditions

Structure No.

Abutted by:

Plan No.

Cut by:

Filled by:

Section No.

900

Same as:

Part of:

CUT:

1. shape in plan
2. base/sides/top profile
3. dimension and depth
4. sketch
5. truncation
6. fill nos
7. other comments

Co-Ordinates

Consists of:

Overlies:

Level

Butts:

MASONRY:

1. materials
2. size of bricks etc
3. finish of stones
4. coursing/bond
5. form 6. faces
7. bond
8. dimensions as found
9. other comments

Slide No.

Cuts:

Neg No.

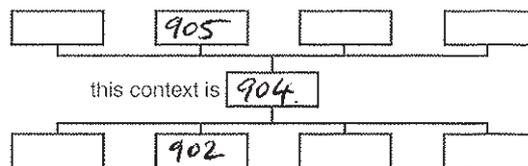
Fill of: 902

Matrix location

Relationships uncertain

Description (See check lists):

STRATIGRAPHIC MATRIX





CONTEXT RECORD

Context No.

905

SITE X. Azz. 2016.

ADDITIONAL SHEETS:

TYPE Fill

Trench 9.

Context Type: Deposit / Cut / Structure

Check Lists:

Site sub-div

Overlain by: (906)

DEPOSIT:

1. compaction
2. colour
3. composition
4. inclusion
5. thickness
6. extent
7. comments
8. method & conditions

Structure No.

Abutted by:

Plan No.

Cut by:

Filled by:

CUT:

1. shape in plan
2. base/sides/top profile
3. dimension and depth
4. sketch
5. truncation
6. fill nos
7. other comments

Section No.

900.

Same as:

Part of:

Co-Ordinates

Consists of:

Overlies: (904)

MASONRY:

1. materials
2. size of bricks etc
3. finish of stones
4. coursing/bond
5. form
6. faces
7. bond
8. dimensions as found
9. other comments

Level

Butts:

Slide No.

Cuts:

Neg No.

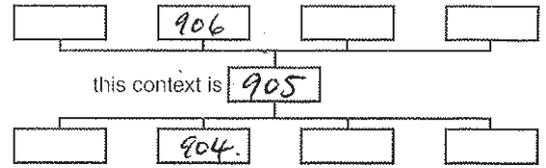
Fill of: [902]

Matrix location

Relationships uncertain

Description (See check lists):

STRATIGRAPHIC MATRIX



1. MUD COMPACT.

2. MID TO DARK BROWN CLAY (NOTED)

3. CLAY SILT

4. FREER' ROUNDED PEBBLES. < 0.05 m Ø

5. 0.2m.

Interpretation/Discussion:

Fill of [902] - Human dumping. - EVIDENCE OF POST-DEPOSITIONAL MINERALISATION + PARTIAL GLEICHUNG.

Finds (tick): None [x] Pot [] Bone [] Flint [] Stone [] Burnt stone [] Glass []
 Metal [] CBM [] Wood [] Leather []

△ Small Finds

◇ Samples

⊠ Building Materials

Recorder *AW*

Date 3/4/16.

Initials



CONTEXT RECORD

Context No.

906

SITE X. Mill. 2016.

ADDITIONAL SHEETS:

TYPE Full

Trench 9.

Context Type: Deposit / Cut / Structure

Check Lists:

Site sub-div

Overlain by: (907)

DEPOSIT:

Structure No.

Abutted by:

1. compaction
2. colour
3. composition
4. inclusion
5. thickness
6. extent
7. comments
8. method & conditions

Plan No.

900

Cut by:

Filled by:

Section No.

900.

Same as:

Part of:

CUT:

Co-Ordinates

Consists of:

Overlies: (905) (904)

1. shape in plan
2. base/sides/top profile
3. dimension and depth
4. sketch
5. truncation
6. fill nos
7. other comments

Level

Butts:

MASONRY:

Slide No.

Cuts:

1. materials
2. size of bricks etc
3. finish of stones
4. coursing/bond
5. form 6. faces
7. bond
8. dimensions as found
9. other comments

Neg No.

Fill of: [902]

Matrix location

Relationships uncertain

Description (See check lists):

STRATIGRAPHIC MATRIX

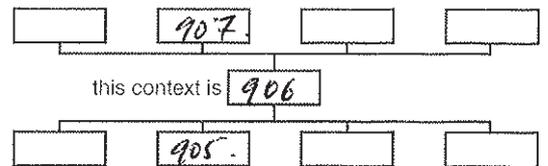
1. MID' COMPACT.

2. DARK YELLOW BROWN

3. CLAY, SILTY SAND.

4. LARG PEBBLES 20.01m ϕ

5. 0.2m.



Interpretation/Discussion:

SECONDARY SILTING OF DITCH [902] - MUDDE DRIVED FROM BANK.

Finds (tick): None Pot Bone Flint Stone Burnt stone Glass
 Metal CBM Wood Leather

 Small Finds Samples Building MaterialsRecorder *Miss*

Date 3/11/16

Initials



CONTEXT RECORD

Context No.

907

SITE X. 1722. 2016.

ADDITIONAL SHEETS:

TYPE *Fill*

Trench

Context Type: Deposit / Cut / Structure

Check Lists:

Site sub-div

Overlain by: 901.

DEPOSIT:

1. compaction
2. colour
3. composition
4. inclusion
5. thickness
6. extent
7. comments
8. method & conditions

Structure No.

Abutted by:

Plan No.

Cut by:

Filled by:

Section No.

900.

Same as:

Part of:

CUT:

1. shape in plan
2. base/sides/top profile
3. dimension and depth
4. sketch
5. truncation
6. fill nos
7. other comments

Co-Ordinates

Consists of:

Overlies: (906)

Level

Butts:

MASONRY:

1. materials
2. size of bricks etc
3. finish of stones
4. coursing/bond
5. form
6. faces
7. bond
8. dimensions as found
9. other comments

Slide No.

Cuts:

Neg No.

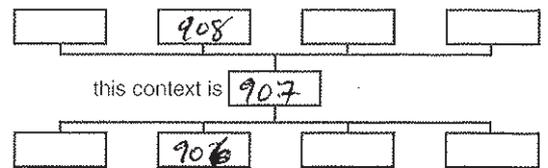
Fill of: 902

Matrix location

Relationships uncertain

Description (See check lists):

STRATIGRAPHIC MATRIX





CONTEXT RECORD

Context No.

908

SITE X.1122.2016.

ADDITIONAL SHEETS:

TYPE fill

Trench 9.

Context Type: Deposit / Cut / Structure

Check Lists:

Site sub-div

Overlain by: (907)

DEPOSIT:

Structure No.

Abutted by:

- 1. compaction
- 2. colour
- 3. composition
- 4. inclusion
- 5. thickness
- 6. extent
- 7. comments
- 8. method & conditions

Plan No.

900

Cut by:

Filled by:

CUT:

Section No.

900

Same as:

Part of:

- 1. shape in plan
- 2. base/sides/top profile
- 3. dimension and depth
- 4. sketch
- 5. truncation
- 6. fill nos
- 7. other comments

Co-Ordinates

Consists of:

Overlies:

Level

Butts:

MASONRY:

Slide No.

Cuts:

- 1. materials
- 2. size of bricks etc
- 3. finish of stones
- 4. coursing/bond
- 5. loka
- 6. faces
- 7. bond
- 8. dimensions as found
- 9. other comments

Neg No.

Fill of: [902]

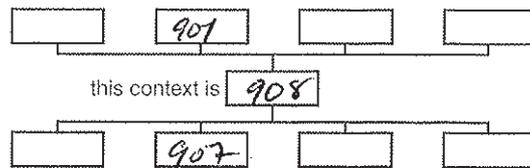
Matrix location

Relationships uncertain

Description (See check lists):

STRATIGRAPHIC MATRIX

- 1. v. compact.
- 2. orangey, grey blown
- 3. sandy silt.
- 4. occ' rounded pebbles 20.05 m ϕ
- 5. 0.48m.



Interpretation/Discussion:

LAYER SILING OF DITCH [902]

Finds (tick): None Pot [] Bone [] Flint [] Stone [] Burnt stone [] Glass [] Metal [] CBM [] Wood [] Leather []

- Small Finds
- Samples
- Building Materials

Recorder [Signature]
Date 3/11/10
Initials



CONTEXT RECORD

Context No.

909

SITE X. A12. 2016.

ADDITIONAL SHEETS:

TYPE Full

Trench 9.

Context Type: Deposit / Cut / Structure

Check Lists:

Site sub-div

Overlain by: (910)

DEPOSIT:

Structure No.

Abutted by:

- 1. compaction
- 2. colour
- 3. composition
- 4. inclusion
- 5. thickness
- 6. extent
- 7. comments
- 8. method & conditions

Plan No. 900

Cut by:

Filled by:

Section No. 901.

Same as:

Part of:

CUT:

- 1. shape in plan
- 2. base/sides/top profile
- 3. dimension and depth
- 4. sketch
- 5. truncation
- 6. fill nos
- 7. other comments

Co-Ordinates

Consists of:

Overlies:

Level

Butts:

MASONRY:

- 1. materials
- 2. size of bricks etc
- 3. finish of stones
- 4. coursing/bond
- 5. form
- 6. faces
- 7. bond
- 8. dimensions as found
- 9. other comments

Slide No.

Cuts:

Neg No.

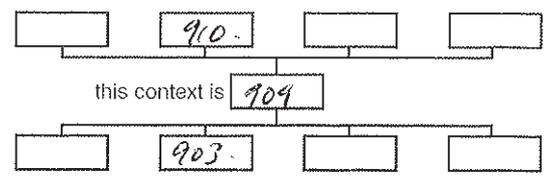
Fill of: [903]

Matrix location

Relationships uncertain

Description (See check lists):

STRATIGRAPHIC MATRIX



- 1. MID' COMPACT.
- 2. MID TO LIGHT BROWN
- 3. SILTY SAND.
- 4. 0.6m SUB-R. PEBBLES 20.02m φ, DARK CHARCOAL.
- 5. 0.6m

Interpretation/Discussion:

LOWEL FUL OF [903] - MAINLY SILTY. STERILE, NOTED THAN DARK CHARCOAL.

Finds (tick): None [] Pot [] Bone [] Flint [] Stone [] Burnt stone [] Glass [] Metal [] CBM [] Wood [] Leather []

- △ Small Finds
- ◇ Samples
- ⬜ Building Materials

Recorder *WAO*
Date *3/11/2016*
Initials



CONTEXT RECORD

Context No.

90.

SITE X. A122. 2016.

ADDITIONAL SHEETS:

TYPE *Run*Trench *9.*

Context Type: Deposit / Cut / Structure

Check Lists:

Site sub-div

Overlain by: *(901)*

DEPOSIT:

Structure No.

Abutted by:

1. compaction
2. colour
3. composition
4. inclusion
5. thickness
6. extent
7. comments
8. method & conditions

Plan No.

Cut by:

900

Filled by:

Section No.

Same as:

901

Part of:

CUT:

1. shape in plan
2. base/sides/top profile
3. dimension and depth
4. sketch
5. truncation
6. fill nbs
7. other comments

Co-Ordinates

Consists of:

Overlies: *(909)*

Level

Butts:

MASONRY:

1. materials
2. size of bricks etc
3. finish of stones
4. coursing/bond
5. form
6. faces
7. bond
8. dimensions as found
9. other comments

Slide No.

Cuts:

Neg No.

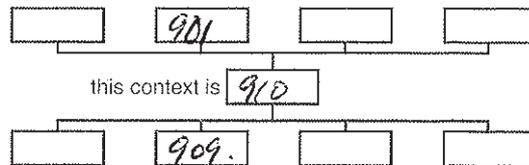
Fill of: *[903]*

Matrix location

Relationships uncertain

Description (See check lists):

STRATIGRAPHIC MATRIX

*1. COMPACT.**2. MID BROWN CLAY**3 SILTY SAND.**4. FREQ' BRICKS TOWARDS BASE <0.1m φ.**5. 0.6m*

Interpretation/Discussion:

WATER LIn OF [903]

Finds (tick): None [] Pot [] Bone [] Flint [] Stone [] Burnt stone [] Glass []
 Metal [] CBM [] Wood [] Leather []

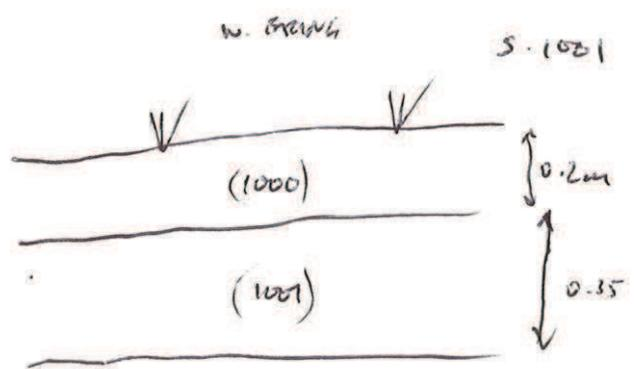
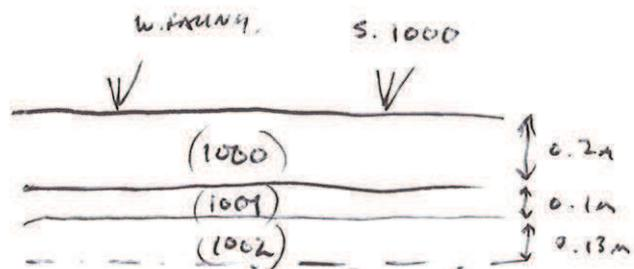
△ Small Finds

◇ Samples


⬠ Building Materials

Recorder *MD*Date *3/4/2016.*

Initials

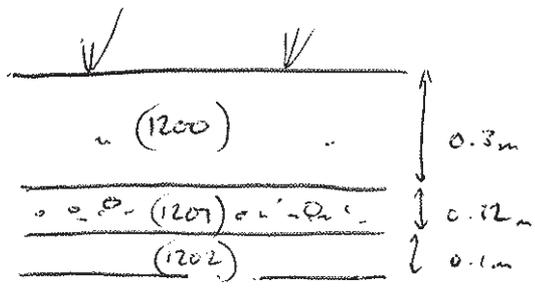



TR 11

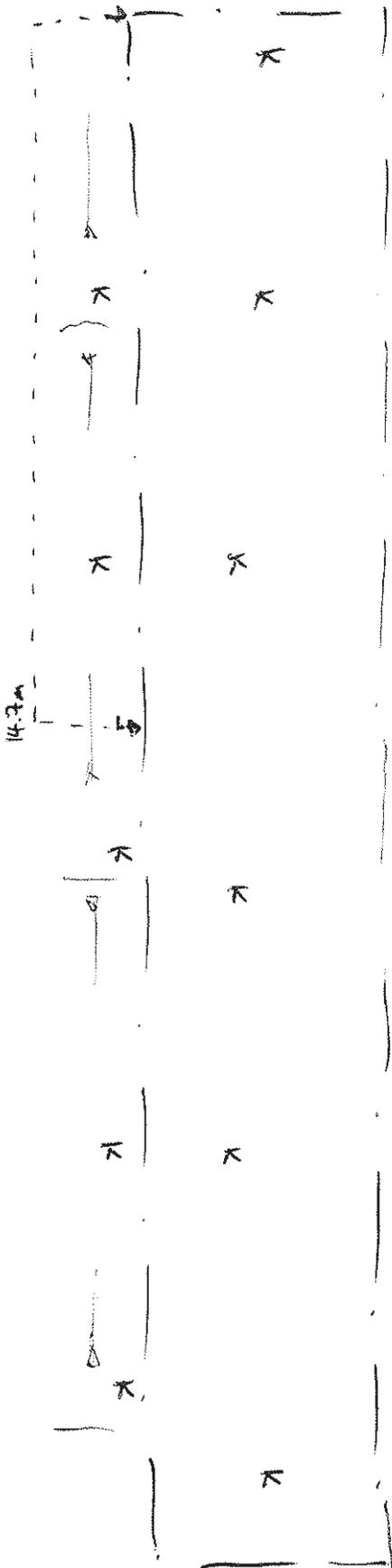


N ←

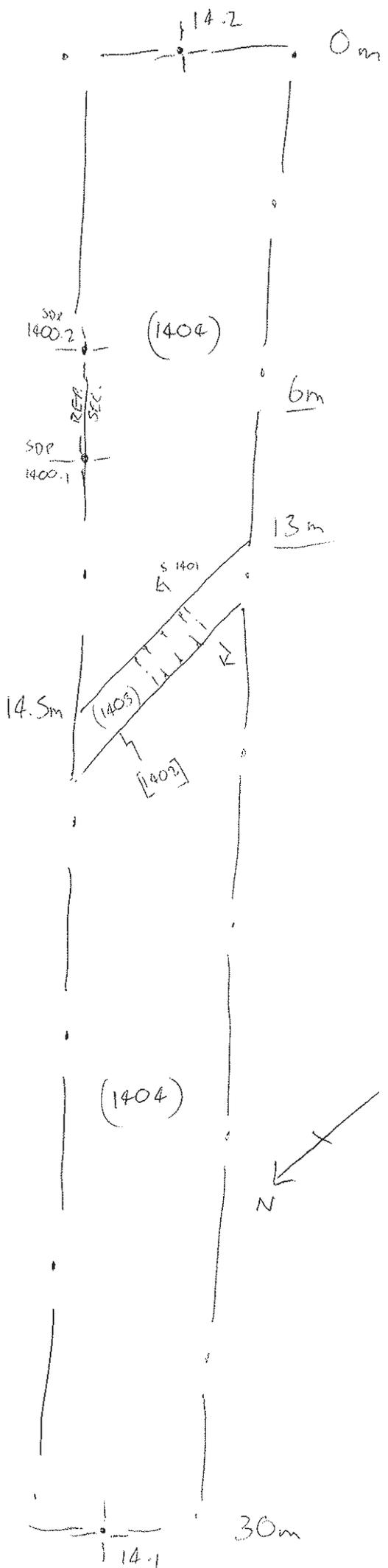
TR 12



TR 13.

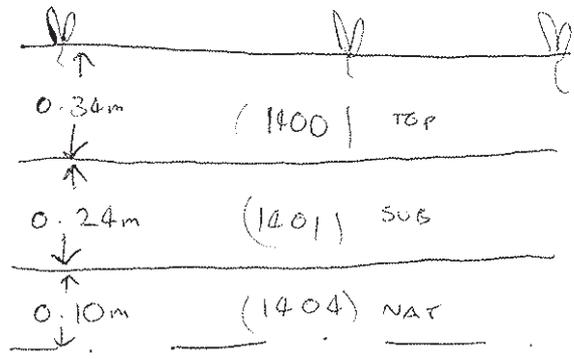


(X's were 4/85.)



S. 1400

REP SEC SW FACING



NOT TO SCALE



CONTEXT RECORD

Context No.

[1402]

SITE X. A122. 2016

ADDITIONAL SHEETS:

TYPE DITCH

Trench 14

Context Type: Deposit Cut Structure

Check Lists:

Site sub-div

Overlain by:

DEPOSIT:

Structure No.

Abutted by:

- 1. compaction
- 2. colour
- 3. composition
- 4. inclusion
- 5. thickness
- 6. extent
- 7. comments
- 8. method & conditions

Plan No.

1400

Cut by:

Filled by: 1403

Section No.

1401

Same as:

Part of:

CUT:

- 1. shape in plan
- 2. base/sides/top profile
- 3. dimension and depth
- 4. sketch
- 5. truncation
- 6. fill nos
- 7. other comments

Co-Ordinates

Consists of:

Overlies:

Level DIGI: 249, 250

Butts:

MASONRY:

- 1. materials
- 2. size of bricks etc
- 3. finish of stones
- 4. coursing/bond
- 5. form
- 6. faces
- 7. bond
- 8. dimensions as found
- 9. other comments

Slide No. F. 103

Cuts: 1404 NAT

Neg No. 22, 23

Fill of:

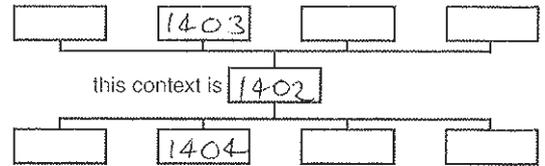
Matrix location

Relationships uncertain

Description (See check lists):

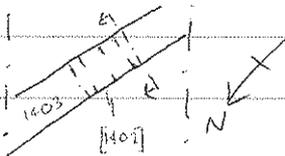
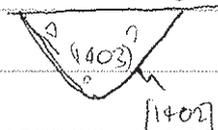
STRATIGRAPHIC MATRIX

1. LINEAR 2. BASE NARROW AND FLAT, SIDES MODERATELY BREAK OF SLOPE ABRUPT (TOP + BOTTOM)



3. WIDTH: 0.43m, LENGTH: 2.5m, DEPTH: 0.20m

4. NW FACING



5. NO

6. (1403)

7. ORIENTATION N-S

Interpretation/Discussion:

CUT OF NARROW LINEAR WITH A SINGLE FILL. IT IS LOCATED APPROX HALF WAY DOWN TR. 14. PURPOSE UNCLEAR, POSSIBLY A GULLEY? NO FINDS/DATING IN THE FILL.

Finds (tick): None Pot Bone Flint Stone Burnt stone Glass
Metal CBM Wood Leather

Small Finds

Samples

Building Materials

Recorder DCC

Date 03.11.16

Initials



CONTEXT RECORD

Context No.

(1403)

SITE X-A122.2016

ADDITIONAL SHEETS:

TYPE FILL

Trench 14

Context Type: Deposit / Cut / Structure

Check Lists:

Site sub-div

Overlain by: 1401 SUB

DEPOSIT:

Structure No.

Abutted by:

1. compaction
2. colour
3. composition
4. inclusion
5. thickness
6. extent
7. comments
8. method & conditions

Plan No.

1400

Cut by:

Filled by:

CUT:

Section No.

1401

Same as:

Part of:

1. shape in plan
2. base/sides/top profile
3. dimension and depth
4. sketch
5. truncation
6. fill nos
7. other comments

Co-Ordinates

Consists of:

Overlies:

Level DIGI: 249,250

Butts:

MASONRY:

Slide No. F-103

Cuts:

1. materials
2. size of bricks etc
3. finish of stones
4. coursing/bond
5. form
6. faces
7. bond
8. dimensions as found
9. other comments

Neg No. 22,23

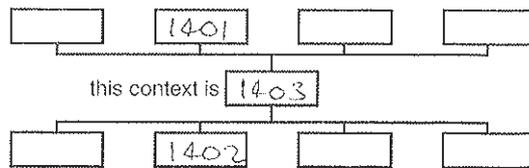
Fill of: 1402

Matrix location

Relationships uncertain

Description (See check lists):

STRATIGRAPHIC MATRIX



1. SOFT

2. LIGHT BROWN

3. SILTY SAND

4. OCCASIONAL SMALL STONES

5. 0.20m THICK

6. 0.43 X 2.5m EXTENT

7. /

8. COLD, WET. MATTOCK/TROWEL.

Interpretation/Discussion:

SINGLE SANDY FILL OF # NARROW LINEAR, PROBABLY INFILLED OVER TIME BY NATURAL ACCUMULATION. NO DATING/ FINDS.

Finds (tick): None Pot Bone Flint Stone Burnt stone Glass
 Metal CBM Wood Leather

 Small Finds

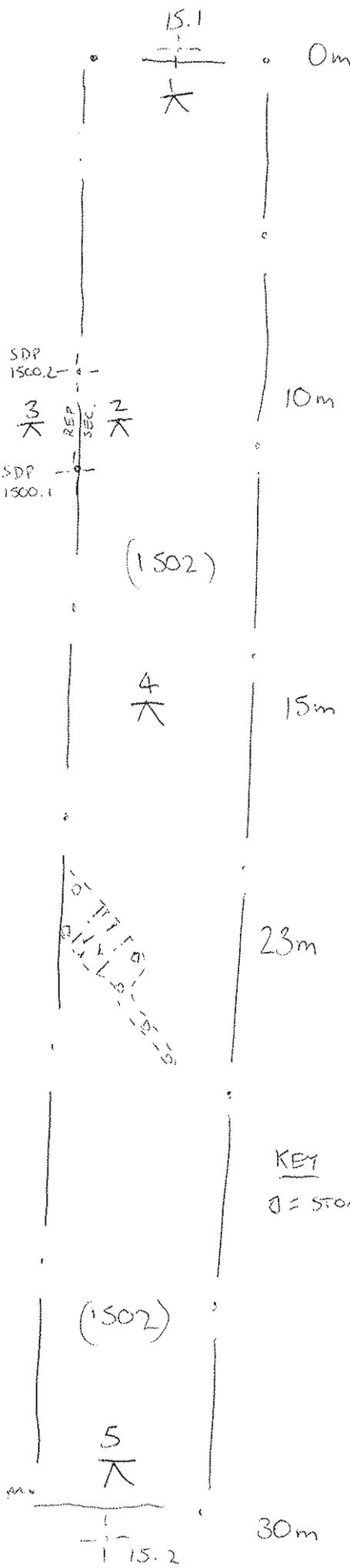
Recorder DCC

 Samples

Date 03.11.16

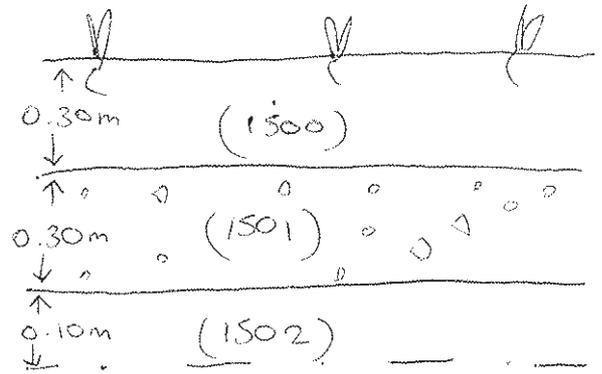
 Building Materials

Initials



S. 1500

REP SEC: NORTH WEST FACING

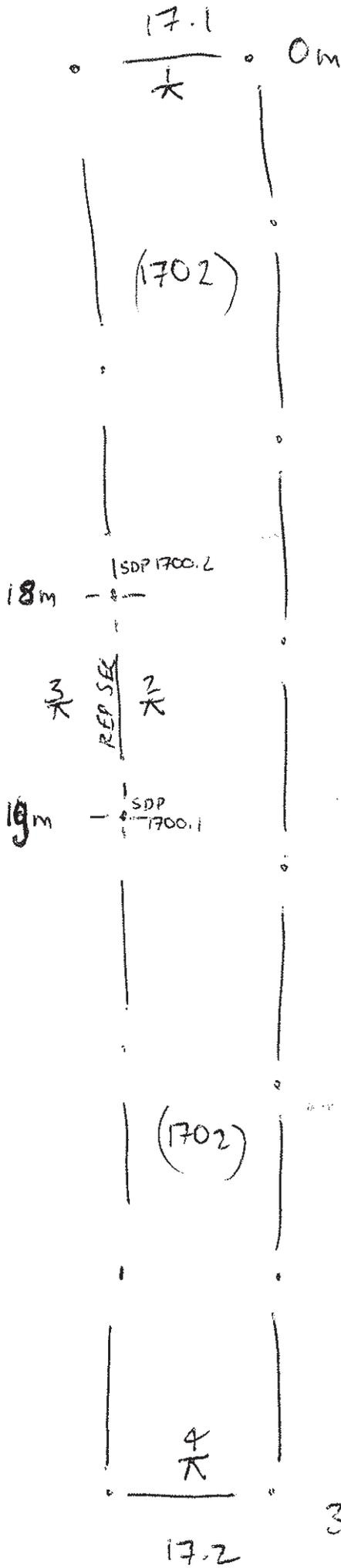


* NOT TO SCALE

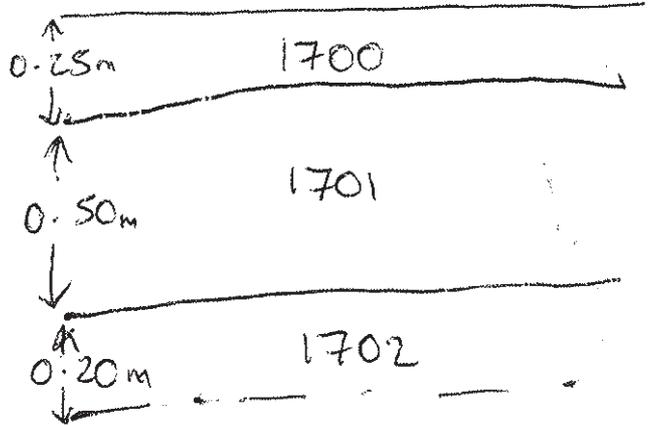
REDUCED LEVELS

KEY
 ○ = STONES

- 1 - 134.02
- 2 - 133.79
- 3 - 134.49
- 4 - 133.57
- 5 - 133.21



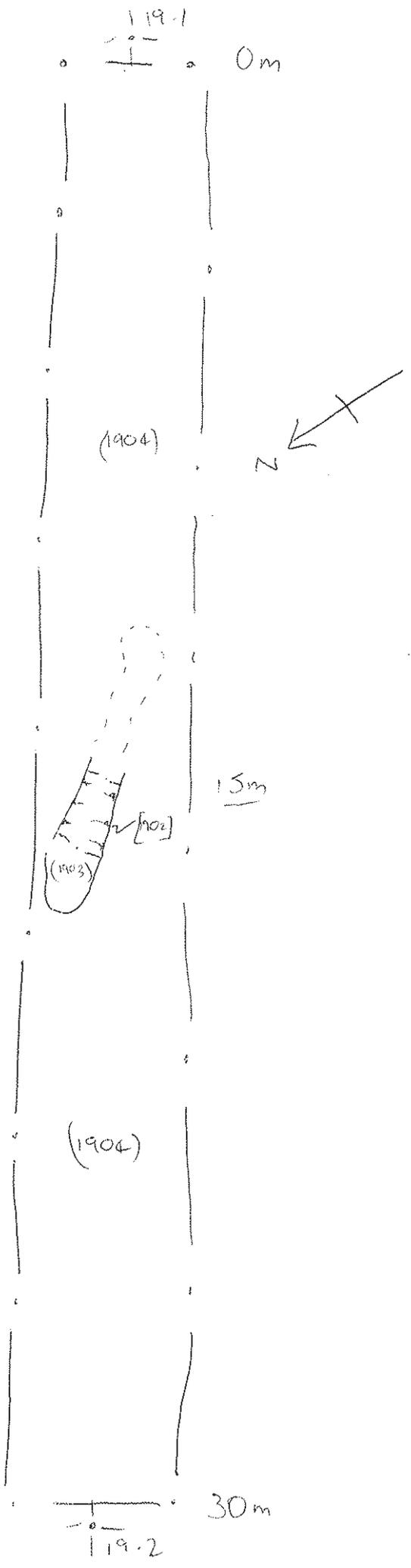
S.1700
SOUTH EAST FACING
REP SEC



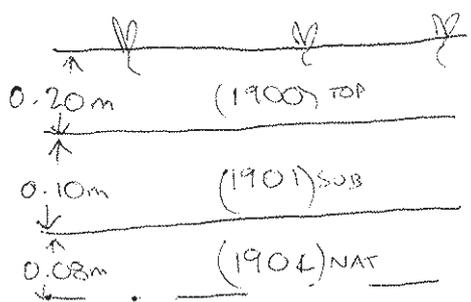
* NOT TO SCALE

REDUCED LEVELS

- 1- 133.34
- 2- 133.47
- 3- 134.24
- 4- 133.78



S. 1900 N/E FACING
REP SEC



* SKETCHES NOT TO SCALE *

SEE PLAN 1900
AND SEC 1900
FOR SCALED DRAWINGS



CONTEXT RECORD

Context No.

[1902]

SITE X. A122. 2016

ADDITIONAL SHEETS:

TYPE DITCHTrench 19Context Type: Deposit / Cut / Structure

Check Lists:

Site sub-div

Overlain by:

DEPOSIT:

Structure No.

Abutted by:

- 1. compaction
- 2. colour
- 3. composition
- 4. inclusion
- 5. thickness
- 6. extent
- 7. comments
- 8. method & conditions

Plan No.

1900

Cut by:

Filled by: (1903)

Section No.

1901

Same as:

CUT:

- 1. shape in plan
- 2. base/sides/top profile
- 3. dimension and depth
- 4. sketch
- 5. truncation
- 6. fill nos
- 7. other comments

Co-Ordinates

Consists of:

Overlies:

Level Dig 1: 227, 228

Butts:

MASONRY:

Slide No. F.103Cuts: 1904 NAT.

- 1. materials
- 2. size of bricks etc
- 3. finish of stones
- 4. coursing/bond
- 5. form
- 6. faces
- 7. bond
- 8. dimensions as found
- 9. other comments

Neg No. 7, 8

Fill of:

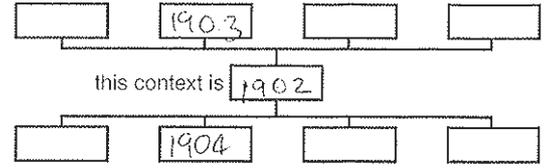
Matrix location

Relationships uncertain

Description (See check lists):

STRATIGRAPHIC MATRIX


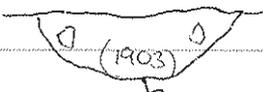
1. CURVING LINEAR 2. BASE CONCAVE,
SIDES SHALLOW, BREAK OF SLOPE
WITH TOP IS ABRUPT 3. 0.43m



WIDTH, 3.4m LENGTH, 0.17m DEPTH

4. SOUTH FACING

5. NO

6. (1903)

7. ORIENTATION ROUGHLY NORTH - SOUTH

Interpretation/Discussion:

CUT OF IRREGULAR LINEAR CONTAINING A SINGLE
FILL AND NO FINDS. IT MAY REPRESENT A GULLY
WHICH HAS BEEN REPEATEDLY PLOUGHED MAKING
IT NOW VERY SHALLOW?

Finds (tick): None [] Pot [] Bone [] Flint [] Stone [] Burnt stone [] Glass []
Metal [] CBM [] Wood [] Leather []

 Small Finds
Recorder DCC
 Samples
Date 03.11.16
 Building Materials

Initials



CONTEXT RECORD

Context No.

(1903)

SITE X.A122.2016

ADDITIONAL SHEETS:

TYPE FILL

Trench 19

Context Type: Deposit / Cut / Structure

Check Lists:

Site sub-div

Overlain by: 1901 503

DEPOSIT:

- 1. compaction
- 2. colour
- 3. composition
- 4. inclusion
- 5. thickness
- 6. extent
- 7. comments
- 8. method & conditions

Structure No.

Abutted by:

Plan No. 1900

Cut by:

Filled by:

CUT:

- 1. shape in plan
- 2. base/sides/top profile
- 3. dimension and depth
- 4. sketch
- 5. truncation
- 6. fill nos
- 7. other comments

Section No. 1901

Same as:

Part of:

Co-Ordinates

Consists of:

Overlies:

MASONRY:

- 1. materials
- 2. size of bricks etc
- 3. finish of stones
- 4. coursing/bond
- 5. form
- 6. faces
- 7. bond
- 8. dimensions as found
- 9. other comments

Level D161: 227, 228

Butts:

Slide No. F. 103

Cuts:

Neg No. 7, 8

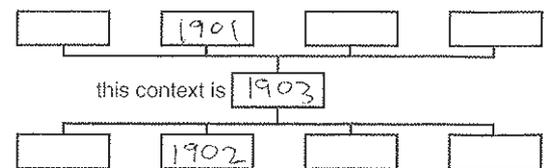
Fill of: [1902]

Matrix location

Relationships uncertain

Description (See check lists):

STRATIGRAPHIC MATRIX



- 1. SOFT
- 2. LIGHT BROWN
- 3. SILTY SAND
- 4. OCCASIONAL SMALL STONES
- 5. 0.17m THICK
- 6. 0.43 x 3.4m
- 7. ✓
- 8. COLD, WET. TROWEL.

Interpretation/Discussion:

SINGLE FILL OF VERY SHALLOW LINEAR. NO DATING EVIDENCE/ FINDS

Finds (tick): None [✓] Pot [] Bone [] Flint [] Stone [] Burnt stone [] Glass [] Metal [] CBM [] Wood [] Leather []

△ Small Finds

◇ Samples

⬆ Building Materials

Recorder JCC

Date 03.11.16

Initials



SITE X.A122.2016	EVALUATION TRENCH RECORD SHEET	Trench No. 20
----------------------------	---------------------------------------	-------------------------

Trench orientation	Grid reference	Field No.
Length 30m Width 1.8m	Average depth to top of natural 0.60m	Was archaeology present ?
Plan Nos ? 2000 sketch	Section Nos ? 2000 sketch	Were finds recovered ?

If a trench contains only a small number of contexts, and requires only one or two plans and sections, list plans and sections on this sheet. If the trench contains large numbers of contexts use a conventional context check list and plan and section list sheets as necessary.

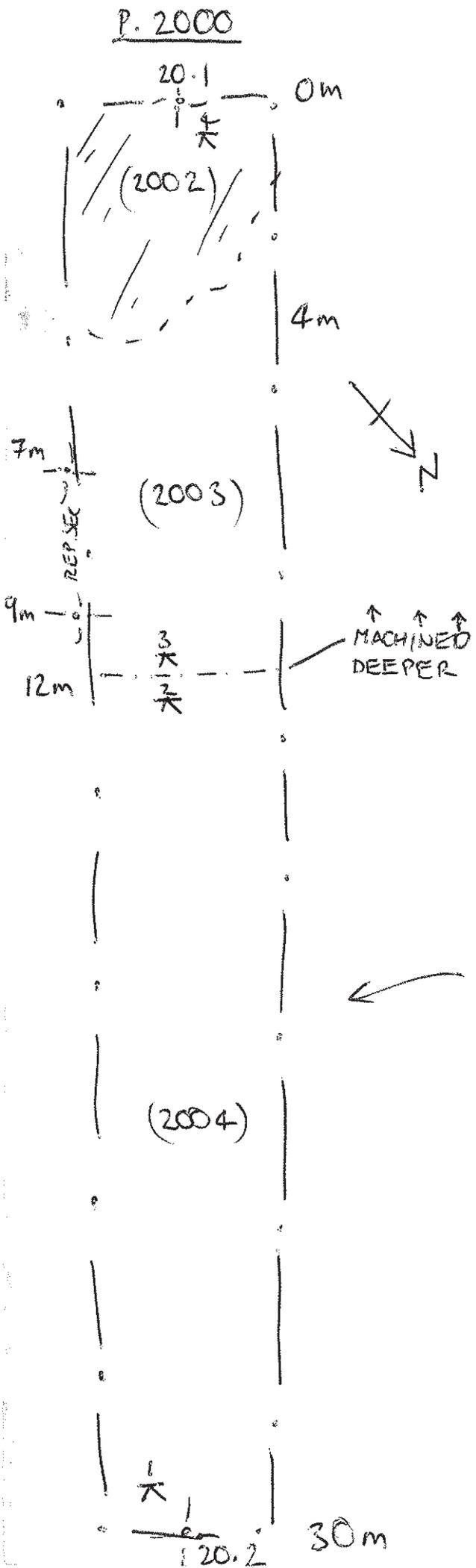
Context check list / Descriptions

Context No.	Description
2000	Present topsoil/ploughsoil SOFT/LOOSE BROWNISH GREY SILT, RARE STONES
2001	SOFT ORANGY BROWN SAND, RARE STONES
NAT	
2002	A CHANGE IN GEOLOGY. FIRM ORANGE CLAY, OCCASSIONAL STONE
2003	SOFT LIGHT ORANGE SAND, RARE STONES
2004	FIRM BRITTY SAND, ORANGE, FREQUENT SMALL
2005	Natural (describe) STONES

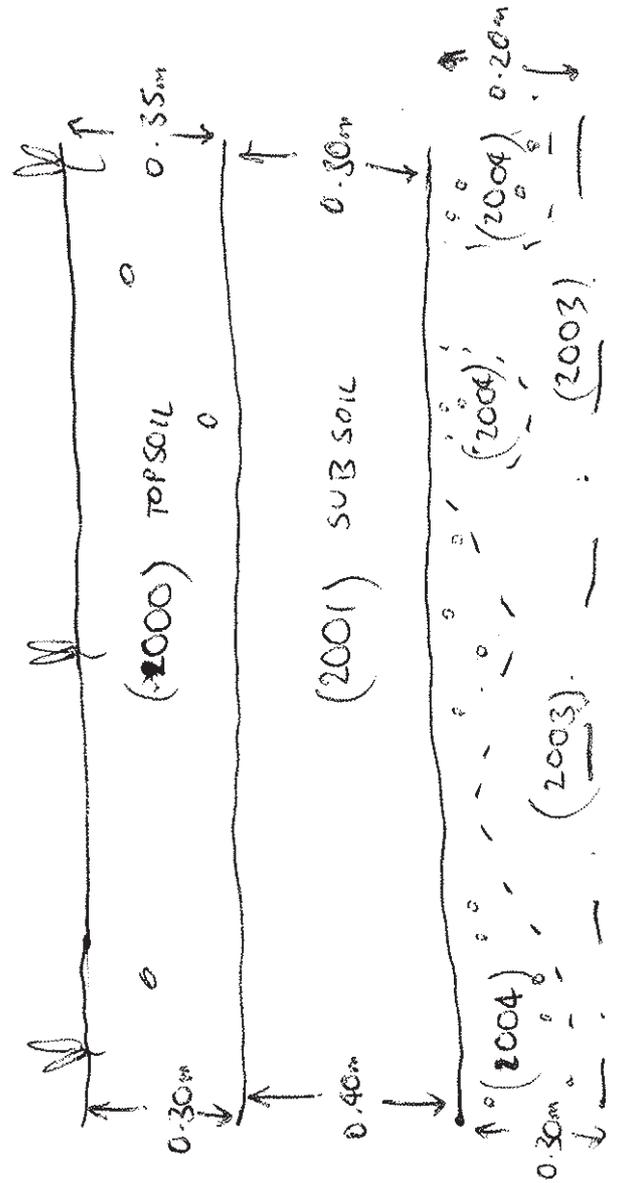
Brief description of archaeology/comments

TRENCH CONTAINING NO ARCHAEOLOGY. WAS MACHINED DEEPER AT SOUTHERN END TO CONFIRM THAT THE NATURAL HAD BEEN FULLY EXPOSED.

TRENCH PHOTOS: DIG1-211,212 F.102-29,30	Recorder DCC
REP. SEC PHOTOS: DIG1-213,214 F.102-31,32	Date 01.11.16




S-2000
2m REP SEC NORTH WEST FACING



← NOT TO SCALE →

REDUCED LEVELS

- 1- 134.91
- 2- 135.13
- 3- 135.62
- 4- 134.22



(104)







- 1- K
- 2-
- 3-
- 4-
- 5-
- 6-
- 7-

X. Aug. 2016
 P. 100
 1:20
 MD



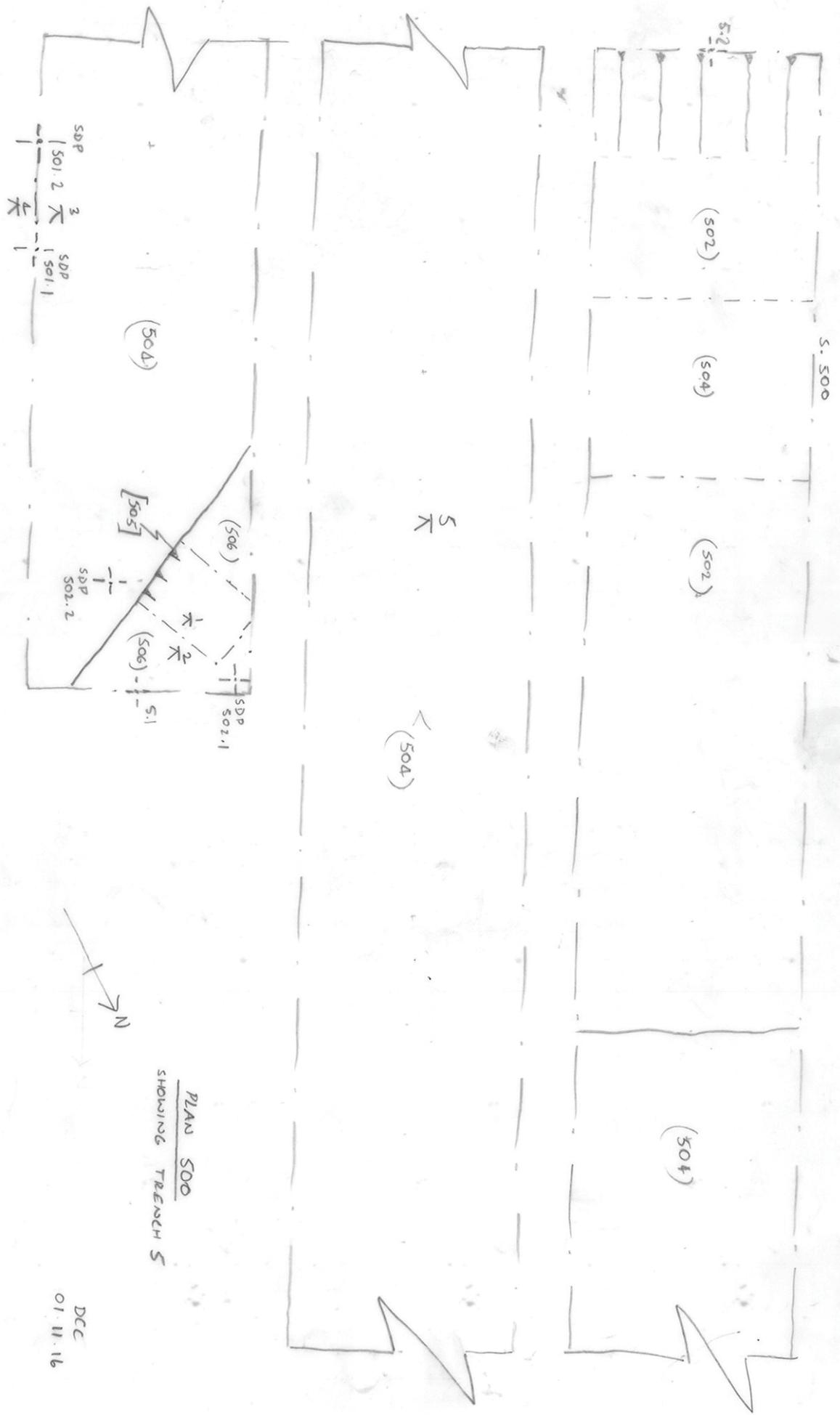
PLAN 300
SHOWING
TR. 3



DCC
27.10.16

REDUCED LEVELS

- 1-
- 2-
- 3-
- 4-
- 5-
- 6-
- 7-
- 8-
- 9-
- 10-
- 11-
- 12-

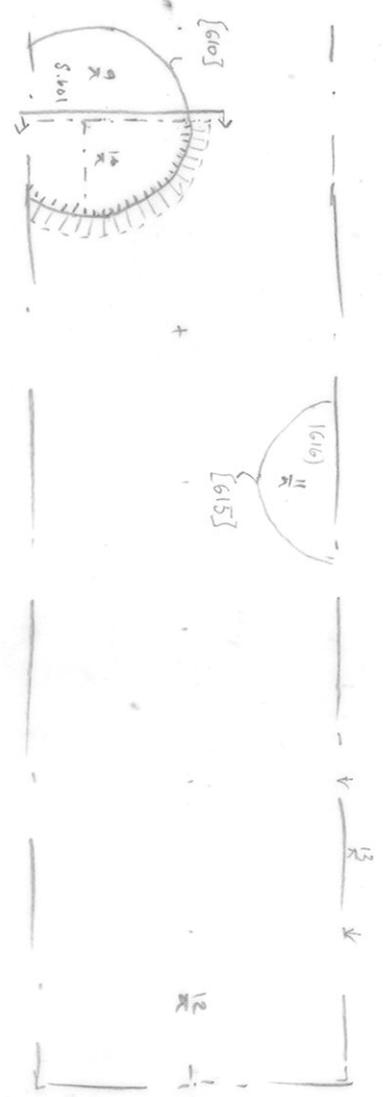

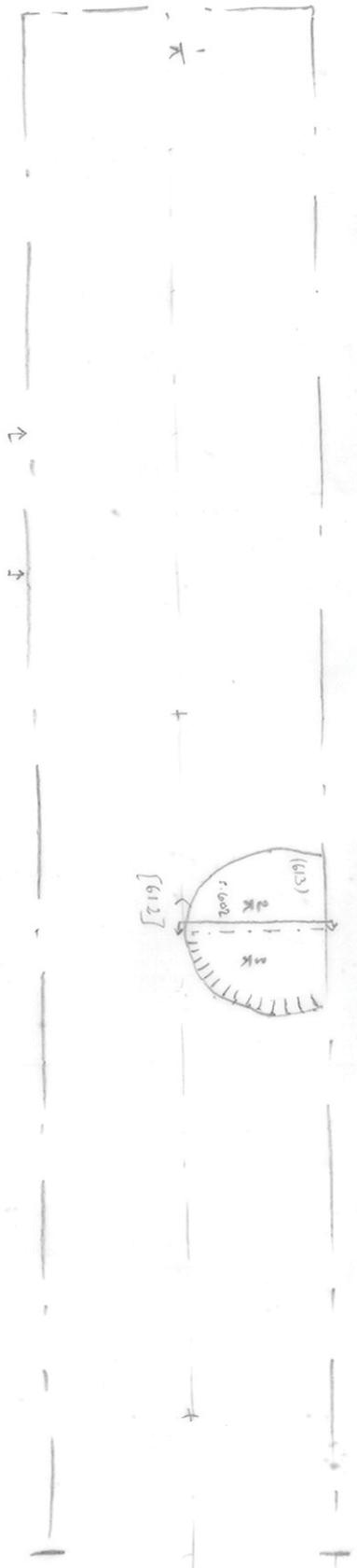


- REDUCED LEVELS
- 1 - 130.25
 - 2 - 130.45
 - 3 - 130.36
 - 4 - 130.84
 - 5 - 130.07

PLAN 500
SHOWING TRENCH S

DCC
01.11.16



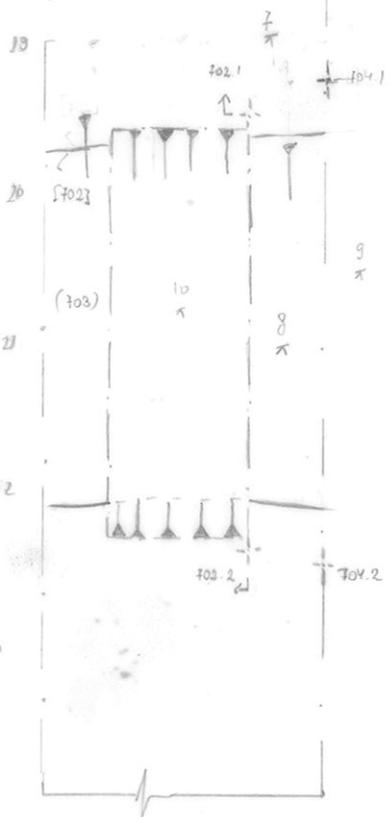
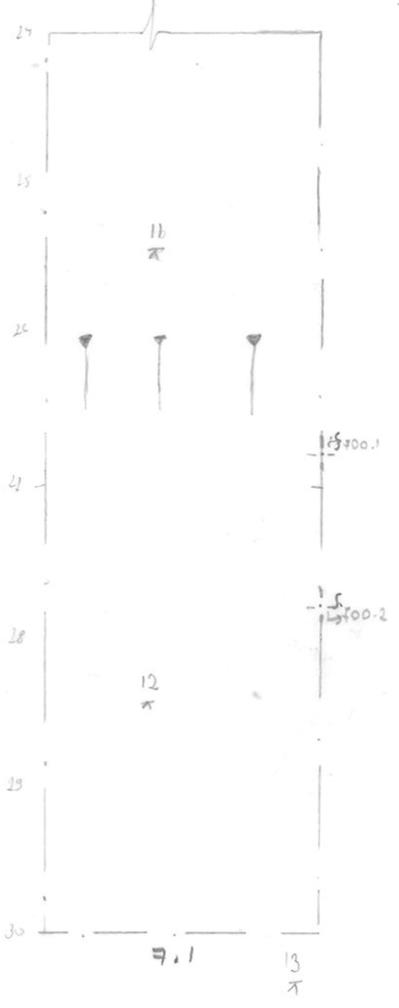
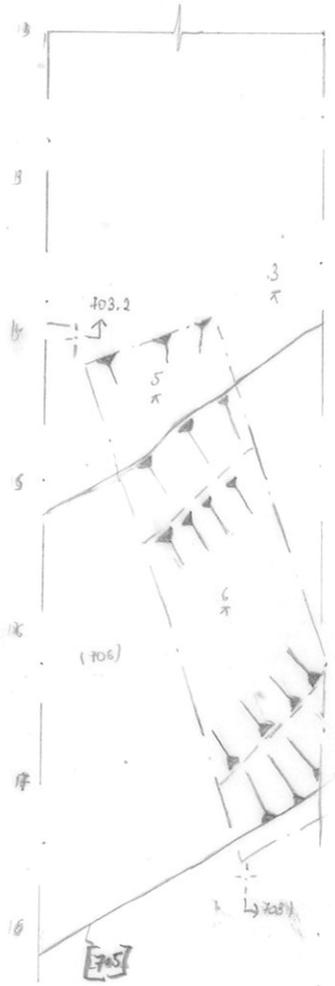


K. 5 Plan 1/600
1:50 HO
02/11/2016

Levels.				
1	FS 1.31	RL 132.87	8 1.62	RL 131.56
2	FS 1.51	RL 132.67	9 2.60	RL 131.58
3	FS 1.99	RL 132.19	10 3.56	RL 130.62
4	FS 1.91	RL 132.21	11 2.86	RL 131.08
5	FS 3.16	RL 131.02	12 3.10	
6	FS 2.20	RL 131.58	13	
7	FS 2.49	RL 131.65		



7.2

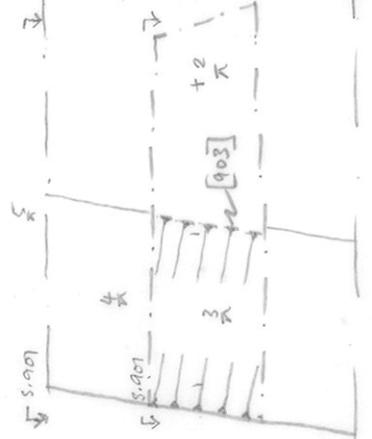


X. A122, 2016
 TRENCH F
 PLAN # 700
 1:20 SB
 28/10/2016

Levels : TBM BS 14
 Foreright RL

- 1
- 2
- 3
- 4
- 5
- 6
- 7
- 8
- 9
- 10
- 11
- 12
- 13

X. 112, 2016
P. 900
1:50



6

(9.11)

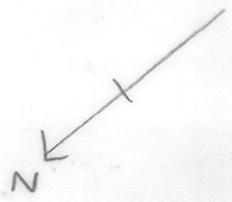
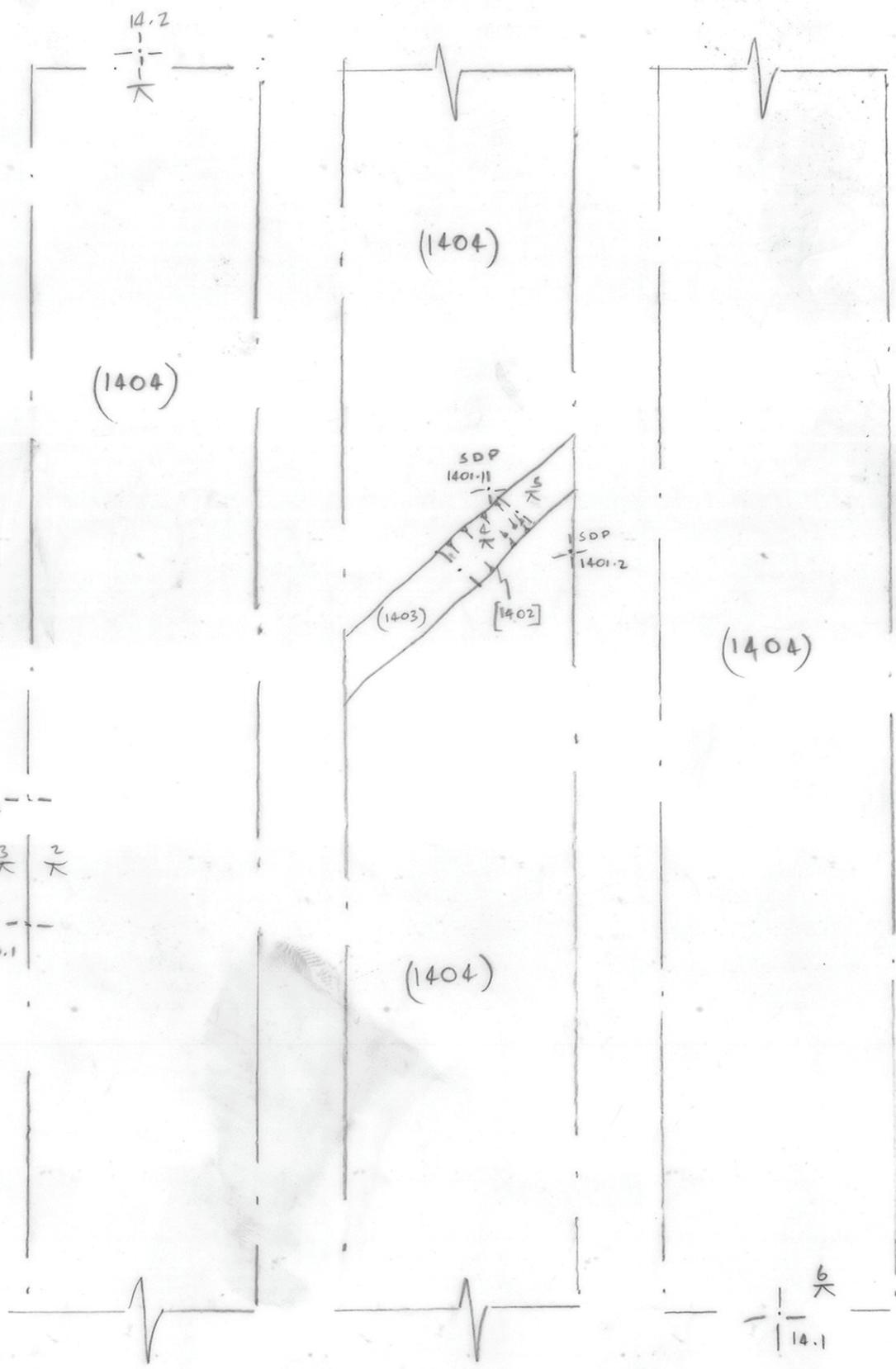
9.2

900

PLAN 1400
SHOWING TR. 14

REDUCED
LEVELS

- 1- 133.23
- 2- 132.98
- 3- 133.76
- 4- 132.50
- 5- 132.76
- 6- 132.02



DCC
02.11.16

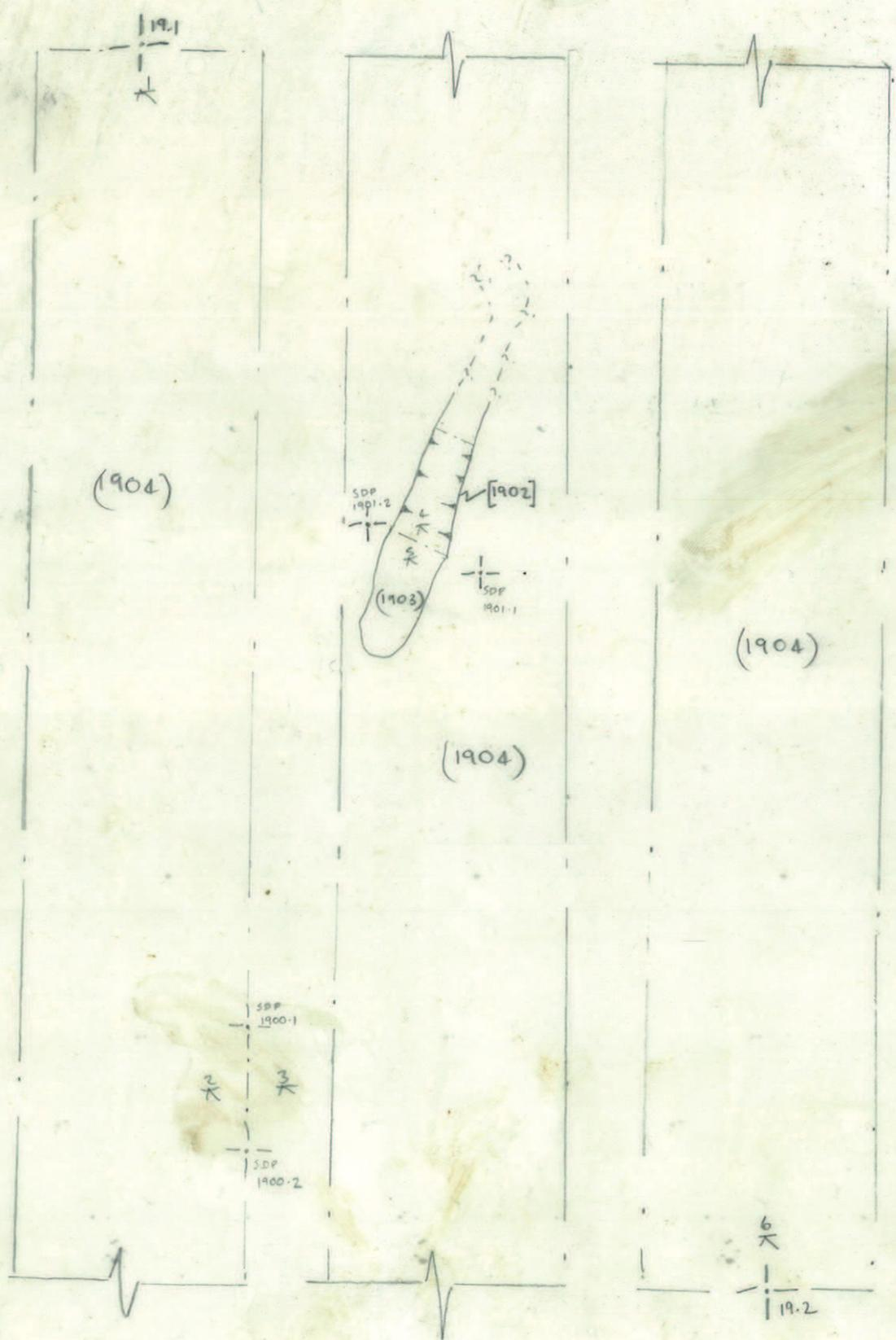
PLAN 1900
SHOWING TRENCH
19.

KEY

-?- = DIFFUSE
EDGE

REDUCED LEVELS

- 1- 134.86
- 2- 134.70
- 3- 134.20
- 4- 134.54
- 5- 134.74
- 6- 134.05

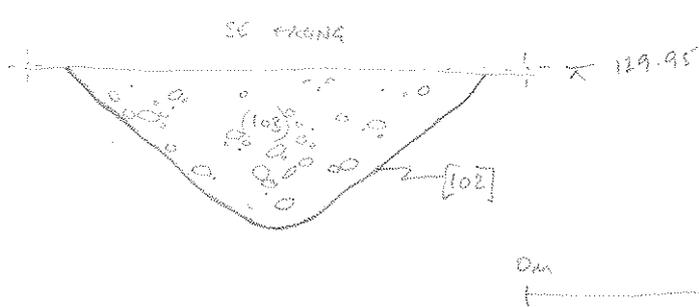


1m
1:50
of 0.2

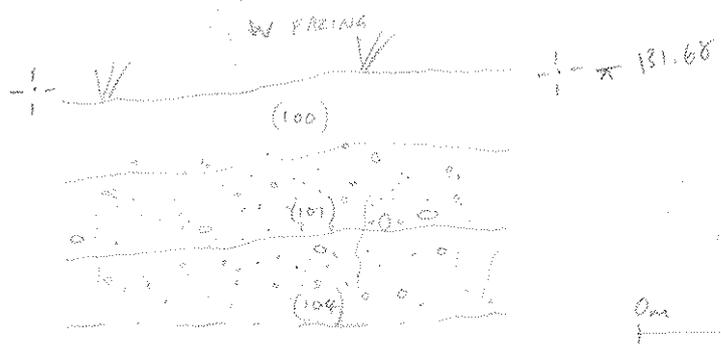


DCC
03.11.16

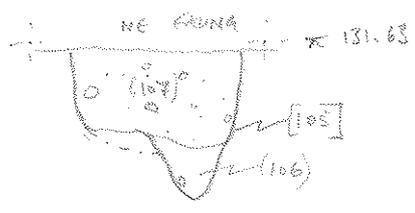
S. 100
+
S. 107



X. 1122. 2016
S. 100
MD
1:20



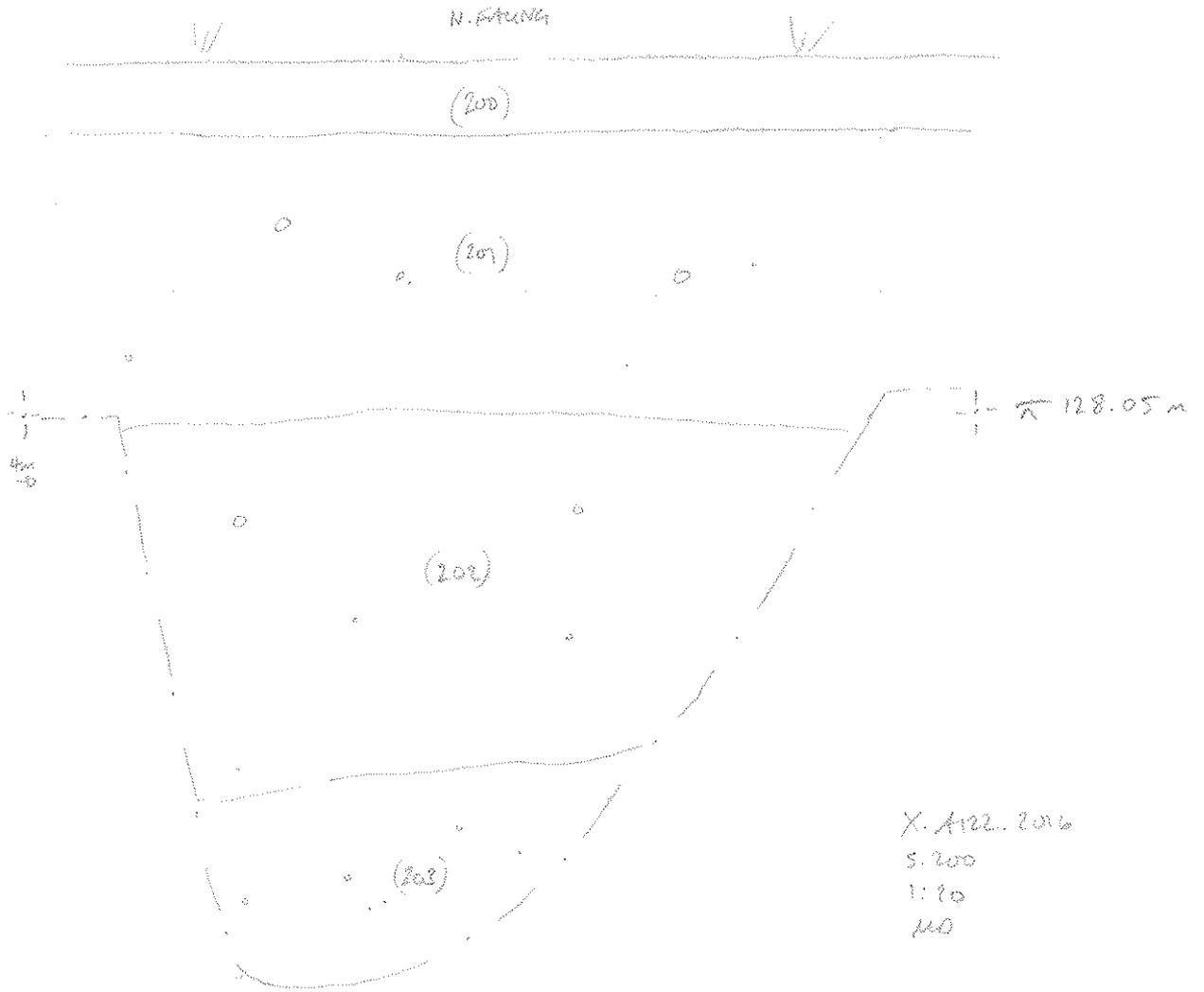
X. 1122 2016
S. 101
MD
1:20



X. 1122. 2016
S. 102
MD
1:20

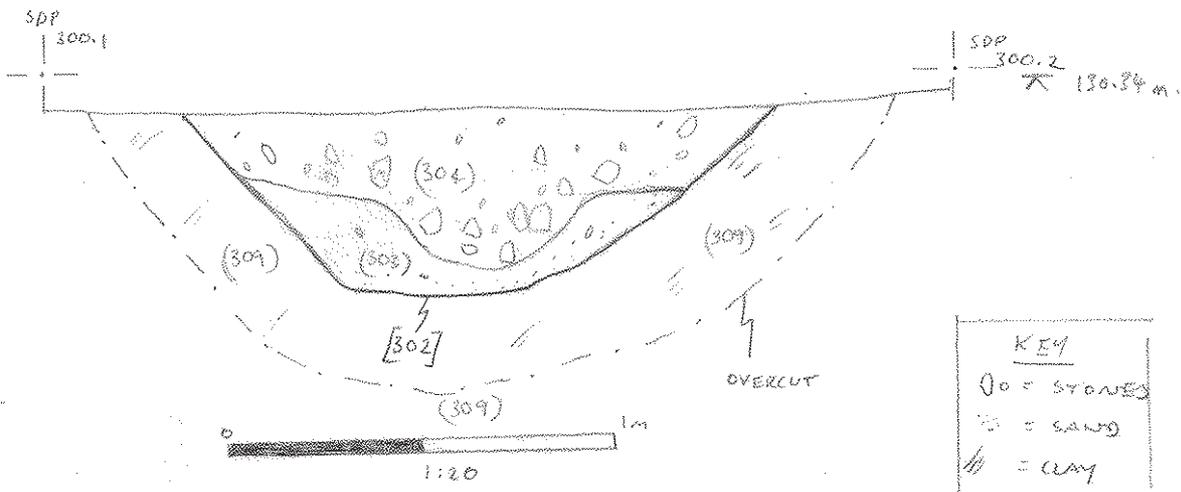


5.200



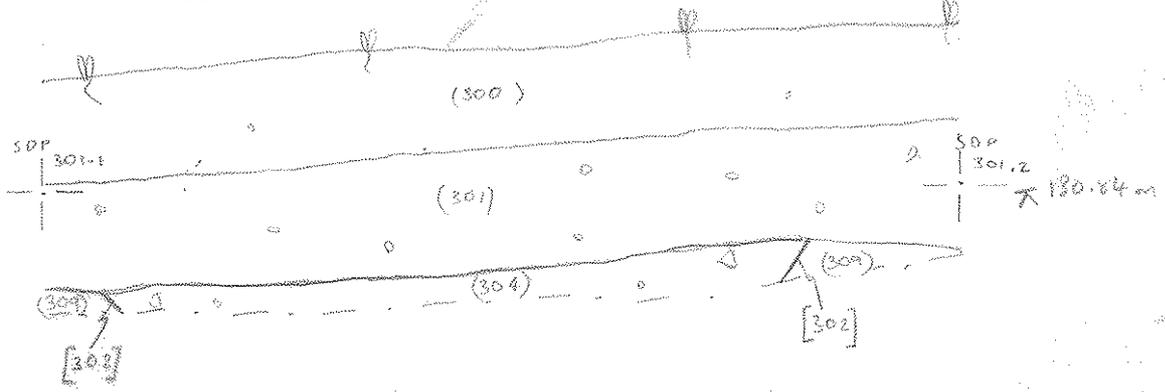
X. Apr. 2016
S. 200
1:10
NO

SECTION 300
NORTH WEST FACING THROUGH DITCH [302]

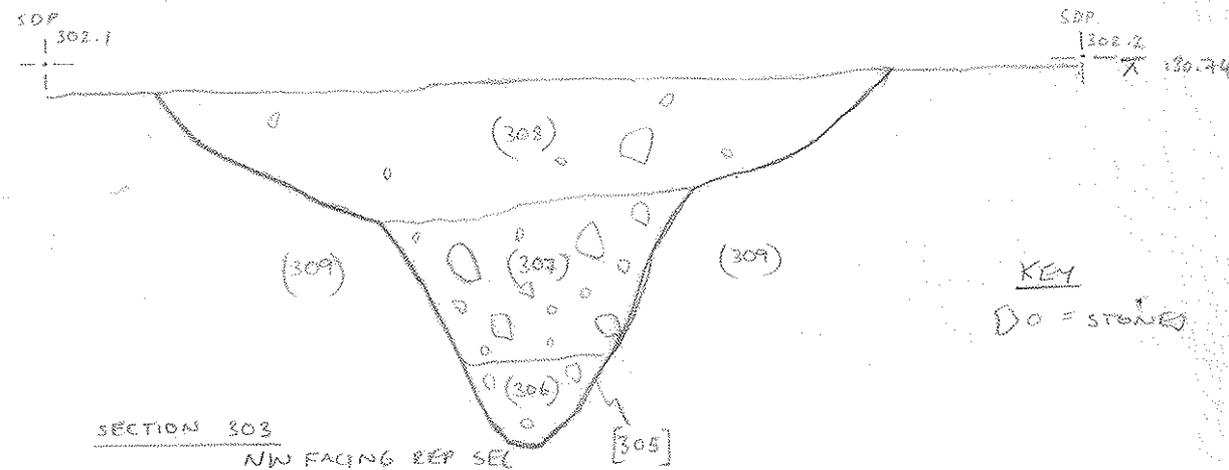


DCC
27.10.16

SECTION 301 NORTH WEST FACING

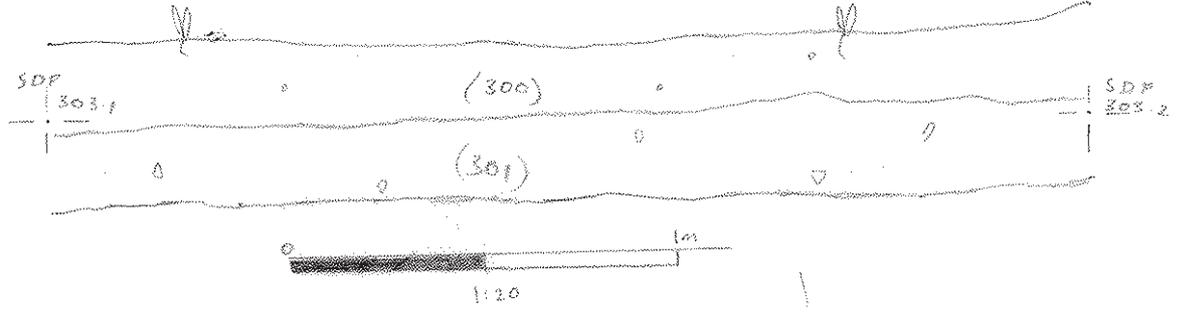


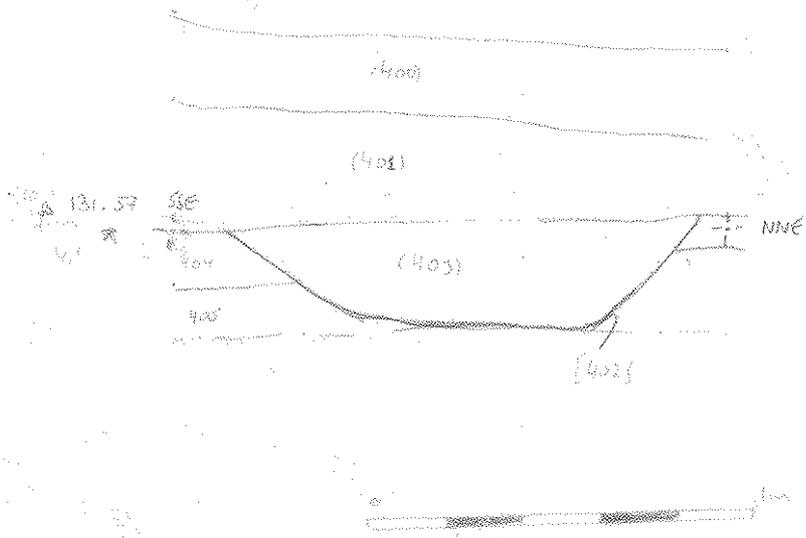
SECTION 302 NORTH WEST FACING THROUGH DITCH [305]



DCC
27.10.16

SECTION 303
NW FACING REP SEC





Y. 0120. 2016

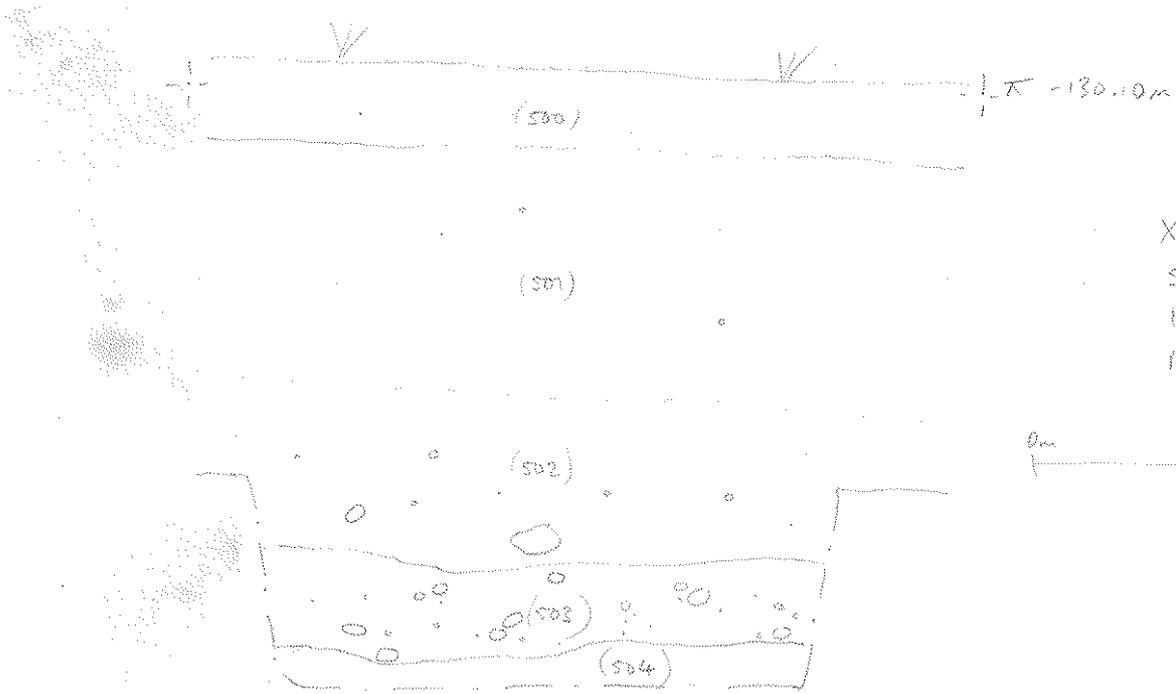
Planck 4

Section 400, ditak [402]

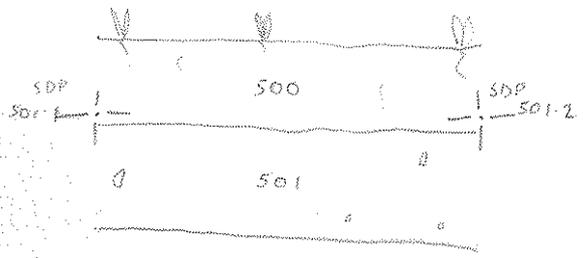
1.20. 2016 3/10/2016

X.A122.2016

S. 500
S. 501
S. 502

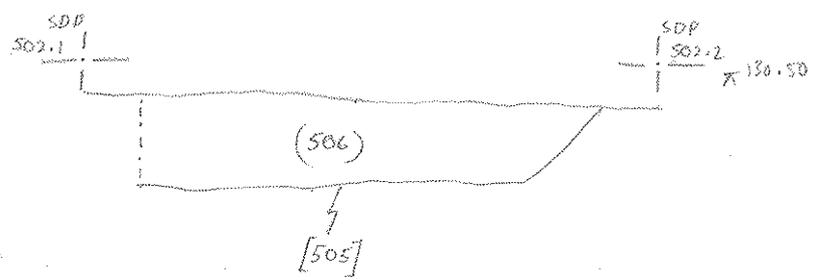


X.A122.2016
S. 500
1:20
1/10




X.A122 2016
S. 501
NORTH WEST FACING REF SEC

DCC
01.11.16



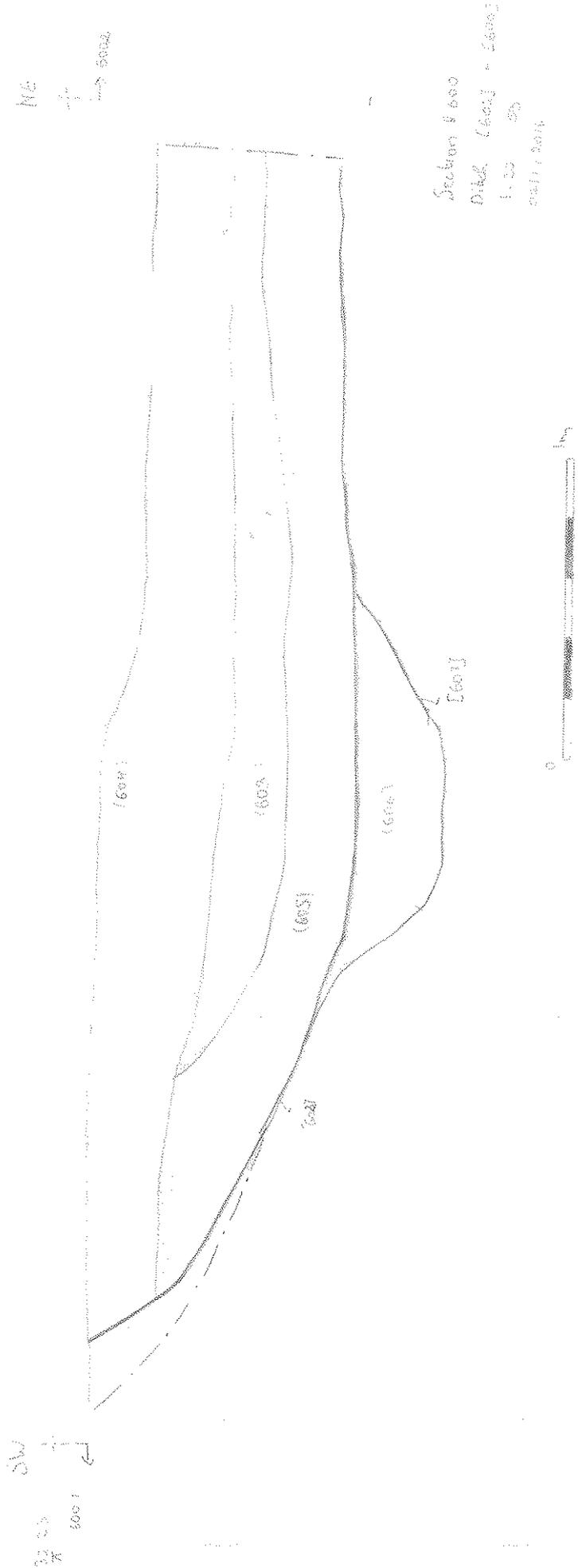
X.A122 2016
S. 502
SOUTH WEST FACING SECTION
THROUGH GULLY [505]

DCC
01.11.16

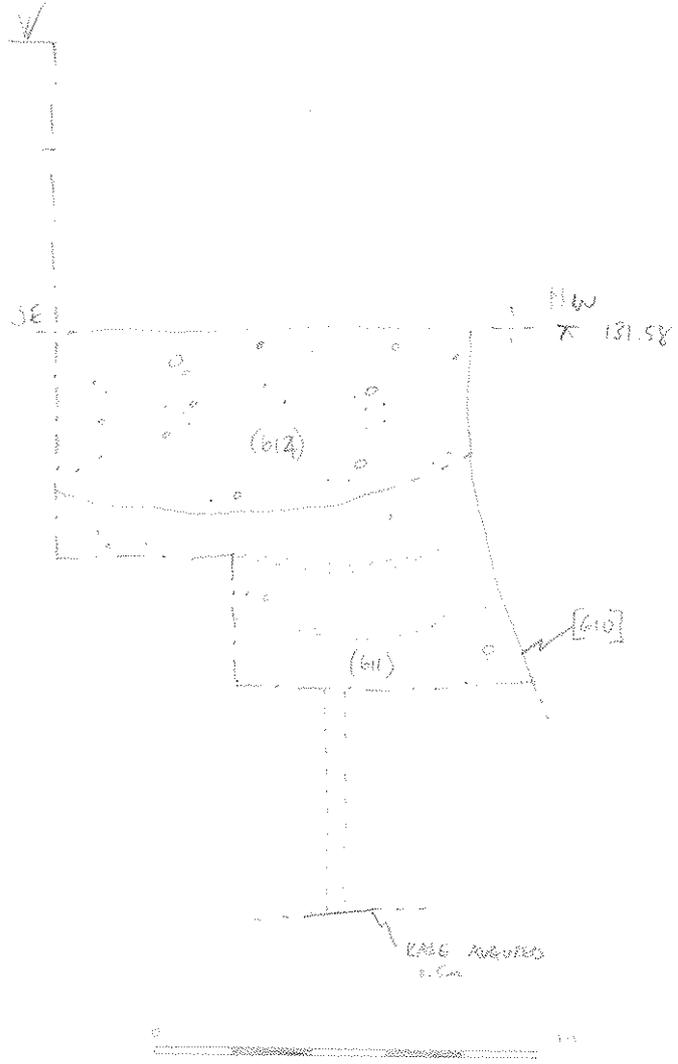


(506)
LIGHT GRAYES
BROWN SOIL
SILTY SANDY, BRN
STONES

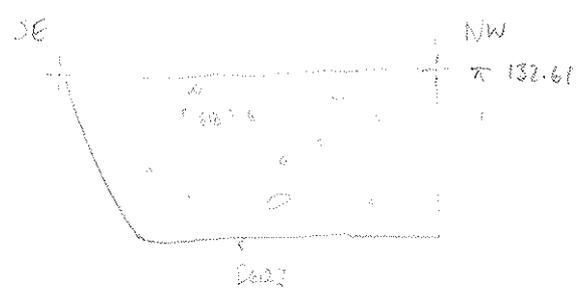
Tranche 4
S 600

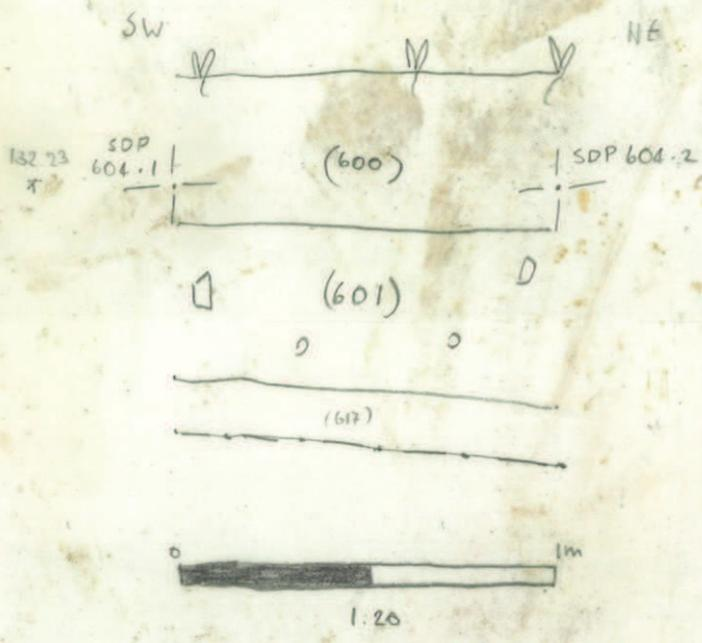


X 1122.0016
 10 6 00000000
 210 1000
 1120 10
 011100



X 1122.0016
 10 6 00000000
 210 1000
 1120 10
 011100



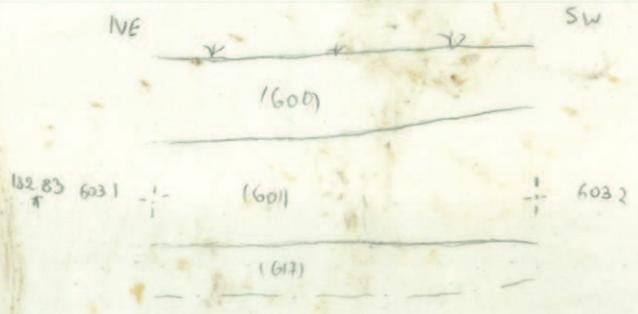


X A122.2016

SECTION 604

SOUTH EAST FACING REP SEC

DCC
02.11.16



X. A122 2016

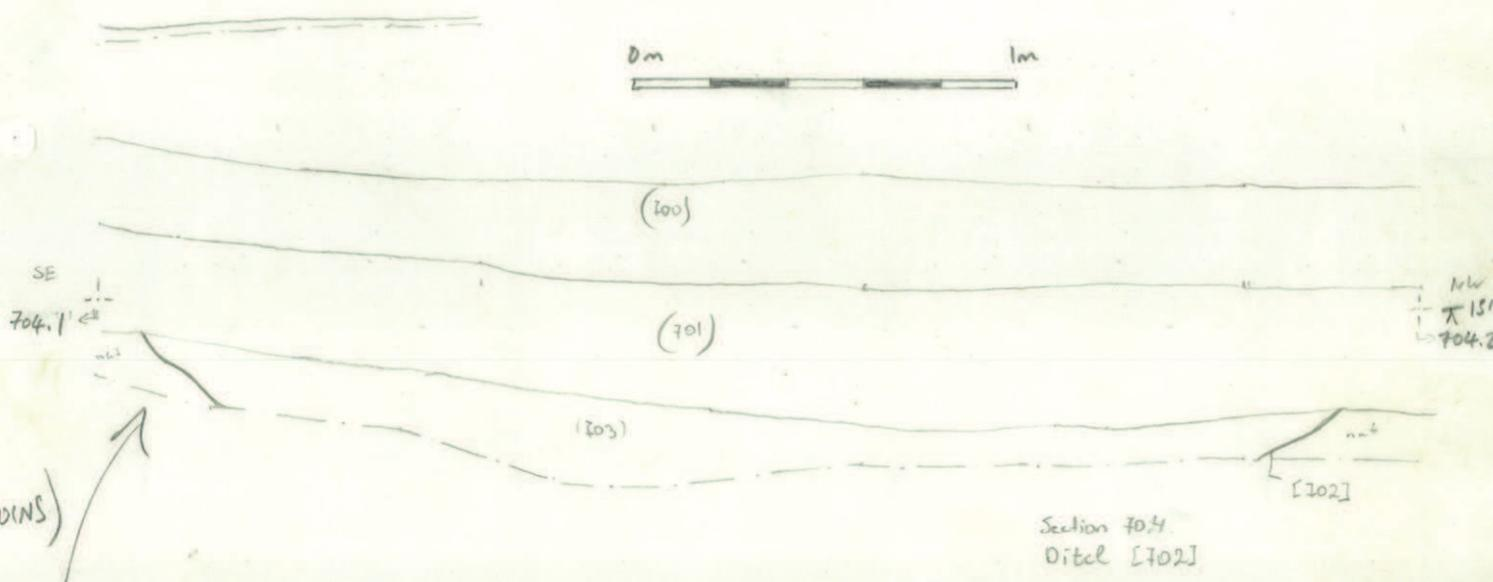
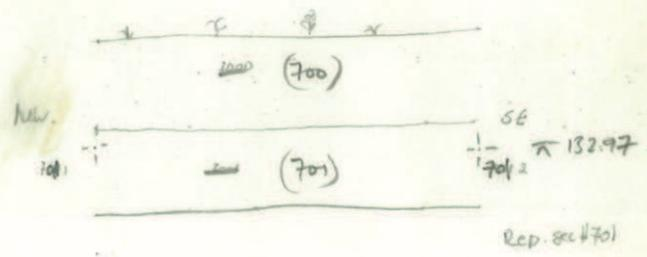
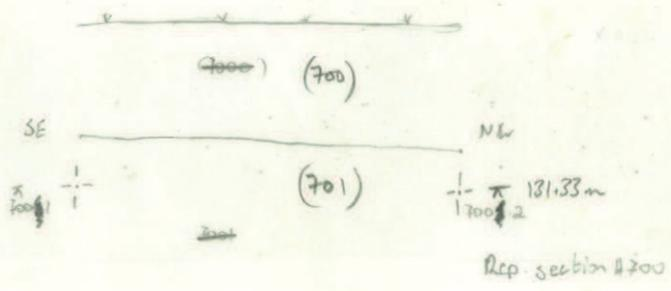
REP SEC 603

1:20 30

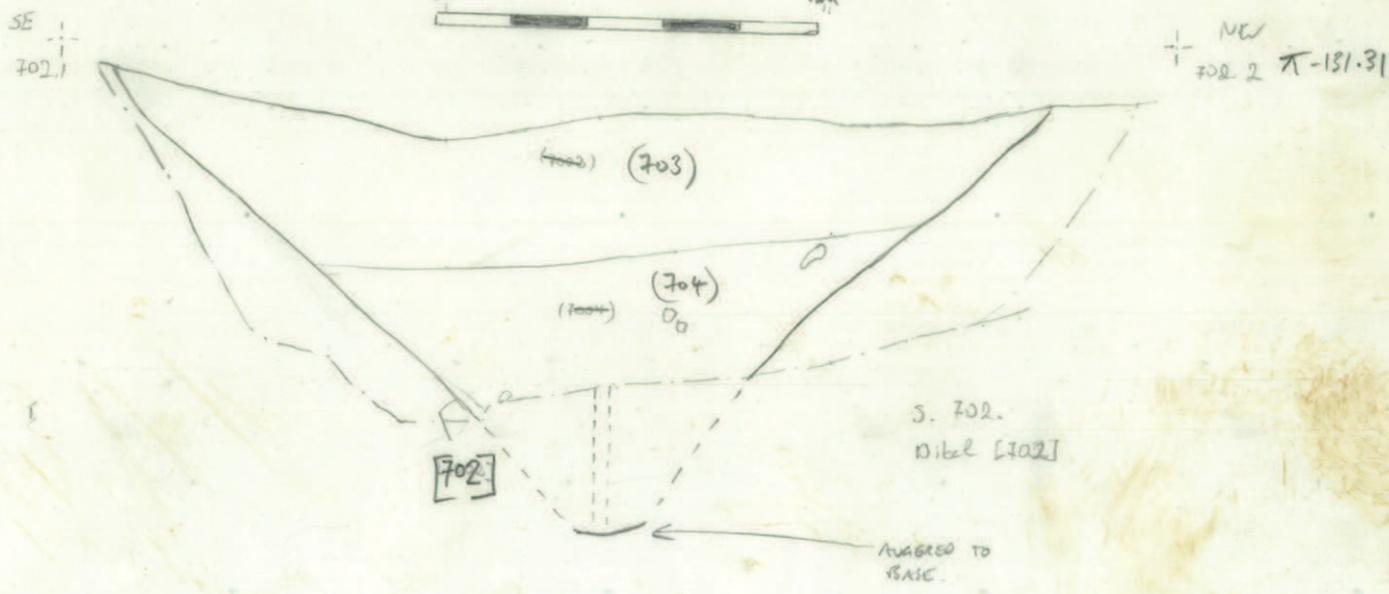
02/11/2016

Trench 7

X 0122 2016
TRENCH 2
Section 700, 701, 702, 704
1:20 SB
22/10/2016

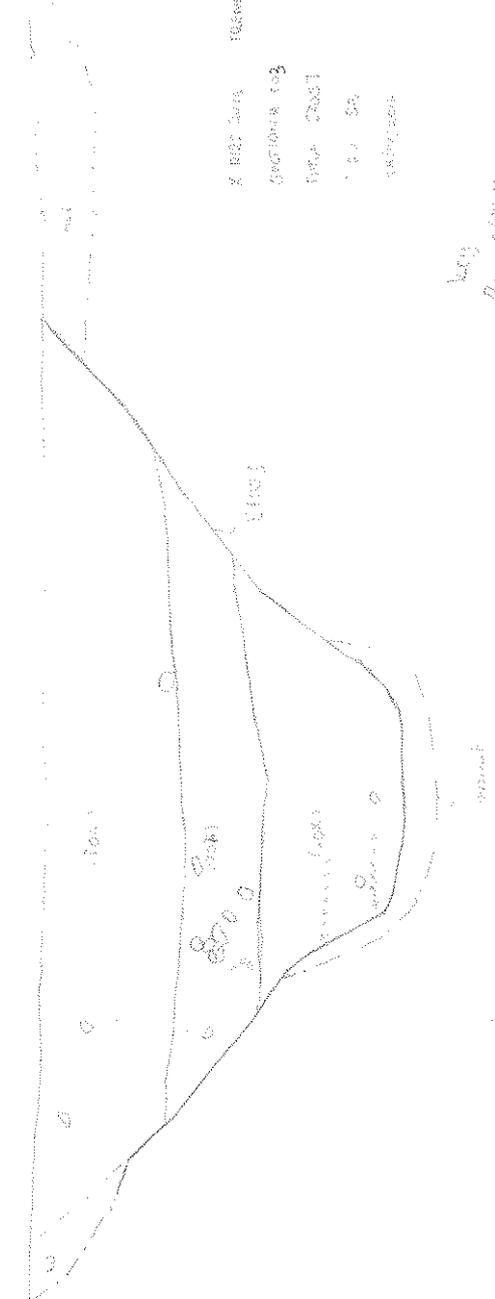


(JOINS)



W
103/1
103
103

103.2
13154 m.



103.2
103.2
103.2
103.2
103.2

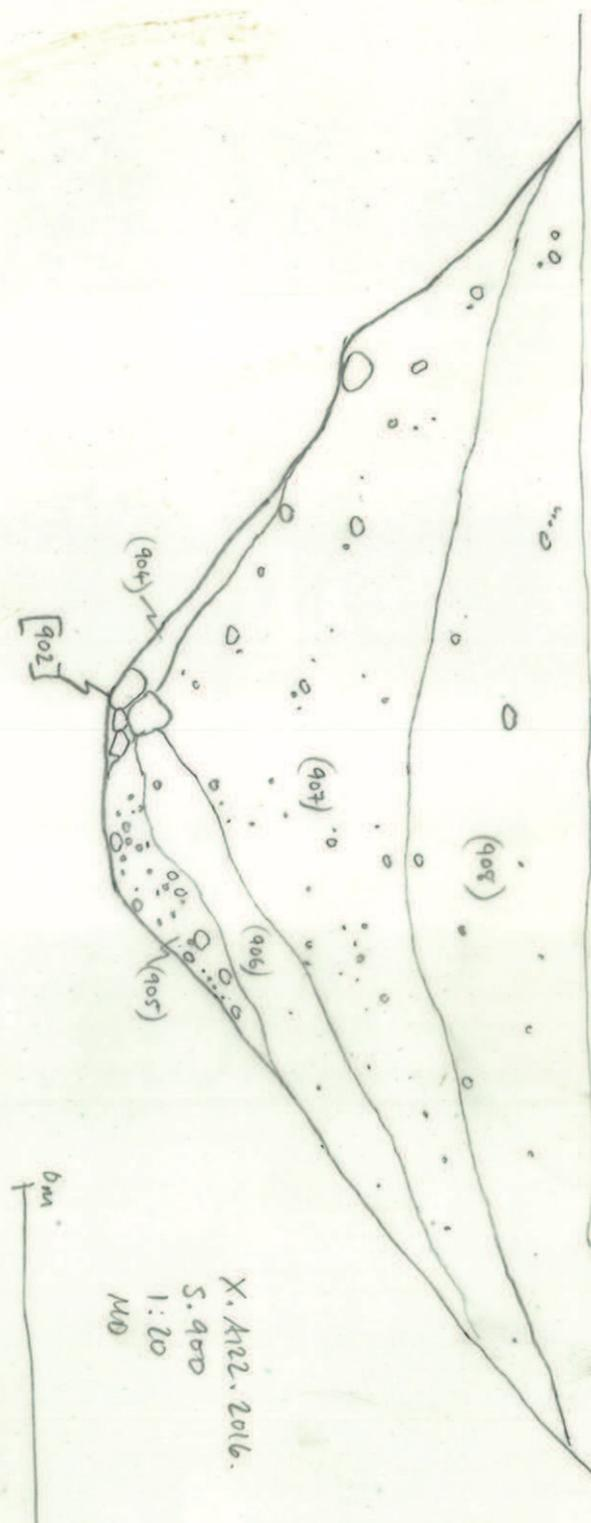
103
103
103



490.1

ESE FACING

490.2
183.13



X. 1122. 2016.
S. 900
1:20
ND



- 9 - V. ...
- 8 - V. ...
- 7 - ...
- 6 - ...
- 5 - ...
- 4 - ...
- 3 - ...
- 2 - ...
- 1 - ...

ESE FACING

ESE FACING

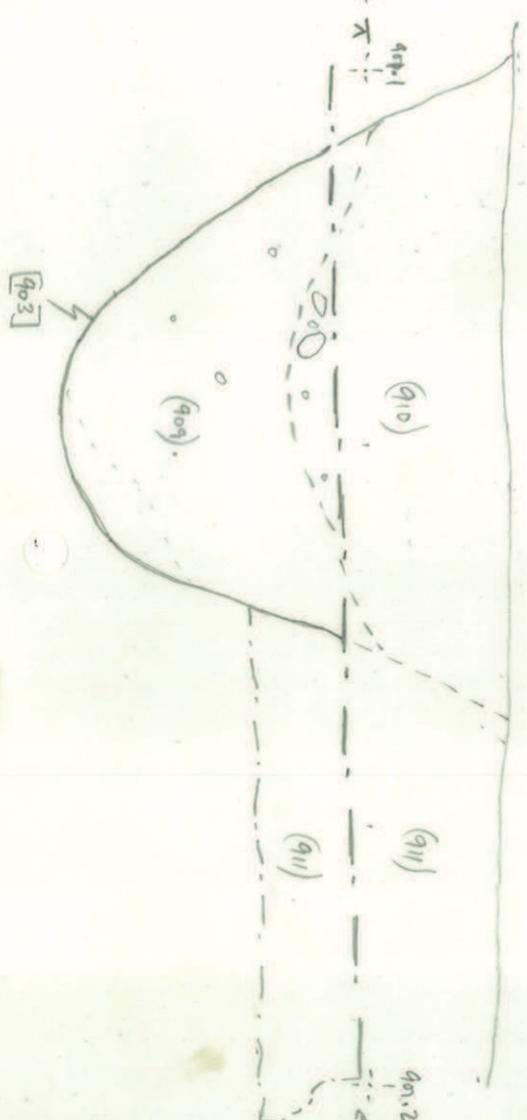
X. 1122. 2016.
S. 901
1:20
ND



- 910 - ...
- 909 - ...
- 908 - ...
- 907 - ...
- 906 - ...
- 905 - ...
- 904 - ...
- 903 - ...
- 902 - ...
- 901 - ...


490.1
182.77

490.2
SECTION STEPS 0.5m



S 1100

← 1200
11.2



X 1122.2016
S: 1100
L: 20
110



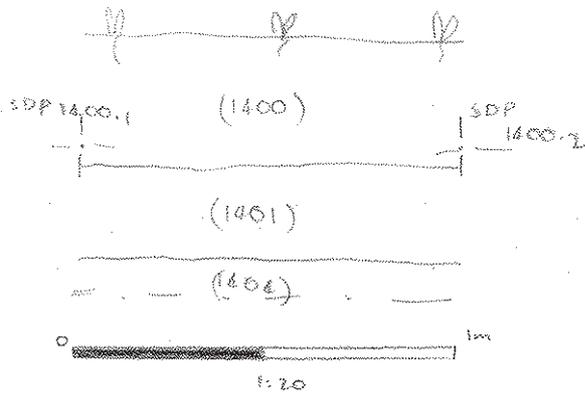
E. 1400m



D. 4.5m

X A12. 2016
S. 1300
150

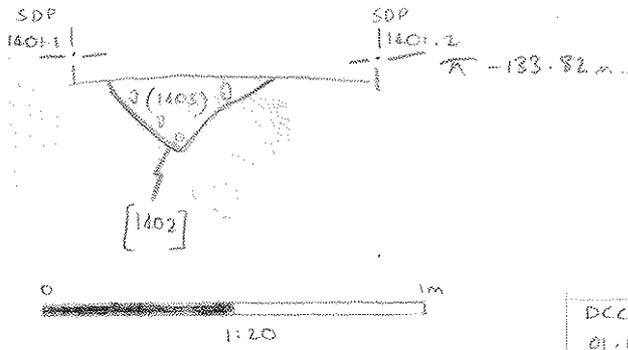
Handwritten notes and scribbles at the bottom of the page.



S. 1400

SOUTH WEST FACING
REP. SEC

DCC
01.11.16



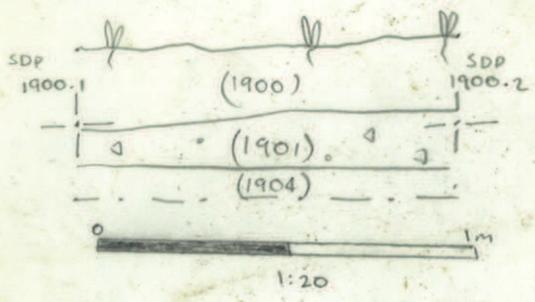
S. 1401

NORTH WEST FACING THROUGH [1402]

(1403) SOFT LIGHT BROWN
SILTY SAND OCCASIONAL STONES

DCC
01.11.16

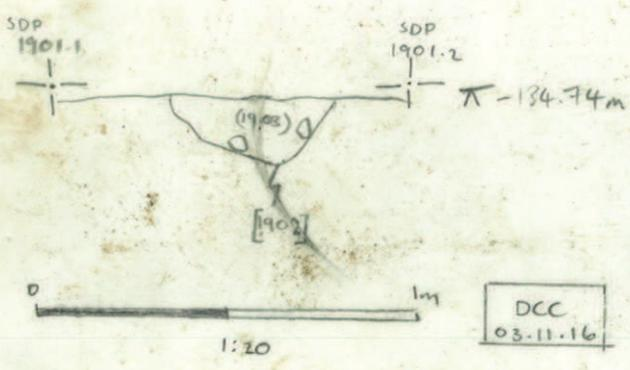
KEY
○ = STONES



S. 1900
NORTH EAST FACING REP. SEC.

DCC
03.11.16

KEY
○ = STONES



S. 1901
SOUTH FACING SECTION THROUGH
FEATURE [1902]

(1903) SOFT LIGHT BROWN
SILTY SAND OCC STONES

DCC
03.11.16

KEY
○ = STONES

B+W.



DIGITAL PHOTOGRAPHIC RECORD SHEET

CAMERA SET
128

SITE CODE
X. A122. 2016.

SITE NAME
LOVEY LANE, DUNTON BASSETT #101

MEMORY CARD No
/

Date	Shot number	View	Context(s)	Name of photographer
27/10/16.	1		ID SHOT	MD
	2	S	TR 10 TRENCH SHOT	
	3	↓	" "	
	4	E	S.1000 REP SEC	
	5	↓	" "	
	6	↓	S.1000 REP SEC	
	7	↓	TR 10 REP SEC	
	8	S	TR B TRENCH SHOT	
	9	↓	" "	
	10	W	TR 13 REP SEC S.1300 1x1m	
	11	"	" "	
	12	SE	TR 3 S. 302 DITCH [305] 1x1m WB	DCC
	13	↓	" "	NB
	14	↓	S. 303 REP SEC	WB
	15	↓	" "	NB
	16	SE	TR 3 S. 300 + S. 301 DITCH [302] 1x1m WB	
	17	↓	" "	NB
	18	E	TR 5 S. 500 1x1m	MD
	19	E	" "	"
	20	S	TR 11 GENERAL SHOT 2x1m	
	21	S	" "	
	22	SW	TR 7 REP SEC 7000 1x1m WB	SPS
	23	SW	" "	NB
	24	NE	REP SEC 7001	WB
	25	NE	" "	NB
	26	SW	Section 7002 ditch [7002]	WB
	27	SE	" "	NB
	28	N	Section # 7003 ditch [7003]	NB
	29	N	" "	NB
	30	E	REP SEC S. 1100 1x1m	MD
	31	E	" "	
	32	E	TR 12 GENERAL SHOT 2x1m	
	33	E	" "	
	34	S	TR 12 REP SEC S. 1200 1x1m	MD
	35	S	" "	"
	36.			

B+W



~~PHOTOGRAPHIC~~ PHOTOGRAPHIC RECORD SHEET

CAMERA SET
120

SITE CODE

X.A122.2016

SITE NAME

LOVES LANE, DUNTON SASSETT.

MEMORY CARD No

#102

Date	Shot number	View	Context(s)	Name of photographer
27/10/16.	0	-	10 SHOT.	ND
	1	SW	TR 6 TRENCH SHOT (RE-MANAGED) 2x1m	ND
	2	"	"	"
28/10/16.	3	NW	TR 1 [102] DIRT 1x1m. S.100	
	4	"	"	
	5	3N	TR 1 GEN SHOT 2x1m	
	6	2N	"	
	7	WE	S.101 REP. SEC 1x1m	
	8	WE	"	
	9	SW	[105] 1x0.3m	ND
	10	SW	"	"
	11	NW	Trench 4 SE facing section 4x1m WB	SB
	12	"	"	NB
	13	"	"	WB
	14	"	"	NB
	15	"	"	WB
	16	"	"	NB
	17	"	Trench 4 Rep sec 1 4x1m WB	
	18	"	"	NB
	19	"	Rep sec. 2	WB
	20	"	"	NB
01.11.16	21	SE	TR. 5 REP SEC S.501 1x1m WB	DCC
	22	SE	"	NB
	23	NE	S.50 2 [505] 1x1m WB	
	24	NE	"	NB
	25	SE	TR18 GEN SHOT 1m + 1m WB	
	26	SE	"	NB
	27	SW	S.1800 REP SEC 1x1m WB	
	28	SW	"	NB
	29	SW	TR. 20 GEN SHOT 1m + 1m WB	
	30	SW	"	NB
	31	SE	TR. 20 S. 2000 REP SEC 2x1m WB	
	32	SE	"	NB
	33	NW	TR 19 GEN. SHOT 2x1m WB	
	34	NW	"	NB
	35	NE	TR. 15 GEN. SHOT 2x1m WB	
	36	NE	"	NB



DIGITAL PHOTOGRAPHIC RECORD SHEET

CAMERA SET

SITE CODE

SITE NAME

MEMORY CARD No

X.112.2016

LOVES LANE, DUNTON BASSETT

#103

Date	Shot number	View	Context(s)	Name of photographer
1/11/16	0	-	10 photos	AMJ
	1	NW	[902] S. 900	
	2	"	" "	
	3	"	[903] S. 901	
	4	"	" "	
02.11.16	5	SW	TR 19 S. 1900 REP SEC 1x1m WB	DCC
	6	SW	↓ ↓ ↓ NB	
	7	N	S. 1901 [1902] 1x0.4m WB	
	8	N	↓ ↓ ↓ NB	
	9	SE	TR 15 S. 1500 REP SEC 1x1m WB	
	10	SE	↓ ↓ ↓ NB	
	11	NW	TR 14 TRENCH SHOT 2x1m WB	
	12	NW	↓ ↓ ↓ NB	
	13	SW	TR 17 WB	
	14	SW	↓ ↓ ↓ NB	
	15	NW	P. 6 [602] S. 600 2x1m WB	SB
	16	NW	↓ ↓ ↓ NB	
	17	NW	↓ ↓ ↓ NB	
	18	NE	TR 14 S. 1400 REP SEC 1x1m WB	DCC
	19	NE	↓ ↓ ↓ NB	
	20	NW	TR 17 S. 1700 WB	
	21	NW	↓ ↓ ↓ NB	
	22	SE	TR 14 S. 1401 [1402] 1x0.4m WB	
	23	SE	↓ ↓ ↓ NB	
	24	SW	Pit [610] S. 601 1x1m WB	WB
	25	SW	" "	
	26	SE	S. 603 REP SEC 1x1m WB	DCC
	27	SE	↓ ↓ ↓ NB	
	28	NW/SW	S. 602 PIT [612] 1x1m WB	SB
	29	NW/SW	↓ ↓ ↓ NB	
	30	NW	S. 604 REP SEC 1x1m WB	DCC
	31	NW	↓ ↓ ↓ NB	
	32			
	33			
	34			
	35			
	36			

SAMPLE INFORMATION									
Site code: X.A122.2016					Sample Number: 1				
Feature type: DITCH					Context Number: 603				
Provisional date:					Number of buckets/bags: 4				
Soil Description: 7.542 2.5/3 VERY DARK BROWN SILTY SAND									
3-A, 3-R & ROUNDED STONES & PEBBLES - 10mm - 2mm - 151									
FLOTATION									
Name of processor: 350				Date: 3/11/2016			Volume floated: 35L		
Processed for (tick one)	CPR	<input checked="" type="checkbox"/>	Flot mesh size	250	Flot present (tick one)	Yes	<input checked="" type="checkbox"/>		
	Cremation	<input type="checkbox"/>		Residue mesh size		500	No	<input type="checkbox"/>	
Processing Notes:			Method of flotation (tick one)	Machine	<input checked="" type="checkbox"/>	NA ₂ CO ₃ (tick if used)			
				Bucket	<input type="checkbox"/>				
WATERLOGGED REMAINS									
Name of processor:				Date:			Volume floated:		
Processed for (tick one)	WPR	<input type="checkbox"/>	Mesh size	Flot	<input type="checkbox"/>	Containers used:	bag	<input type="checkbox"/>	
	Insect	<input type="checkbox"/>		Residue	<input type="checkbox"/>		box	<input type="checkbox"/>	
Processing Notes:									
SNAILS									
Name of processor:				Date:			Volume floated:		
Mesh size	Flot	<input type="checkbox"/>	NA ₂ CO ₃ (tick if used)	Processing Notes:					
	Residue	<input type="checkbox"/>							
WET-SIEVING									
Name of processor:				Date:			Volume sieved:		
Processed for (tick one)	Bone and artefacts	<input type="checkbox"/>	Size of bottom sieve (tick one)	1	0.5	0.25			
	Other	<input type="checkbox"/>							
Processing Notes:							NA ₂ CO ₃ (tick if used)		
SUB-SAMPLES									
Sub-samples taken? (tick one)	Yes	<input type="checkbox"/>	Taken for:	Size of sample (tick one/ give weight)	50g	100g	other		
	No	<input type="checkbox"/>							
UNPROCESSED SEDIMENT									
Volume unprocessed (in litres)				Reason retained:					

MATERIAL SORTED		FRACTION SCORE (note abundance 1-4)				SORTING NOTES:
Site code: XA 122.2016		>10 mm	10-4 mm	4-2 mm	2-0.5 mm	
Sample No.	Context No.					
1	603					
Sorter (initials)		LG →		LG	se	
Checked by (initials)						
Date		08/11/16 →		08/11/16	sl/2016	
Mammal bone						
Micro-mammal bone (e.g. mouse size)						
Bird bone						
Fish bone						
Amphibian/reptile bone						
Burnt animal bone						
Undifferentiated bone						
Human bone						
Cremated bone						
Charred plant remains (seeds/chaff)						
Charcoal			1			
Mineralised plant remains						
Other plant remains						
Snail						
Marine shell						
Egg shell						
Insect						
Coprolite/ faecal matter						
Burnt flint						
Worked flint						
Flint debitage						
Pottery		1				
Burnt clay		2				
Daub						
CBM						
Mortar						
Glass						
Fe (iron)						
Cu (copper alloy)						
Pb (lead)						
Slag						
Coal						
Hammerscale						
Unidentified magnetic material						
Result (please tick action taken for each fraction).	Sorted	✓	✓	✓	✓	
	Discarded	✓	✓	✓	✓	
Retained residues (please tick fraction and give reasons for retaining).		>10mm	10-4mm	4-2mm	<2mm	

SAMPLE INFORMATION									
Site code: X.A122.2016					Sample Number: 2				
Feature type:					Context Number: 907				
Provisional date:					Number of buckets/bags: 4				
Soil Description: 7.5YR 5/4 BROWN SANDY LOAM WITH SUBROUNDED & ROUNDED PEBBLES & GRAVEL . c 40% .									
FLOTATION									
Name of processor: 8				Date: 3/11/16		Volume floated: 40L			
Processed for (tick one)	CPR	<input checked="" type="checkbox"/>	Flot mesh size	250		Flot present (tick one)	Yes	<input checked="" type="checkbox"/>	
	Cremation	<input type="checkbox"/>		Residue mesh size	500		No	<input type="checkbox"/>	
Processing Notes:			Method of flotation (tick one)		Machine	<input checked="" type="checkbox"/>	NA ₂ CO ₃ (tick if used)		
					Bucket	<input type="checkbox"/>			
WATERLOGGED REMAINS									
Name of processor:				Date:		Volume floated:			
Processed for (tick one)	WPR	<input type="checkbox"/>	Mesh size	Flot	<input type="checkbox"/>	Containers used:	bag	<input type="checkbox"/>	
	Insect	<input type="checkbox"/>		Residue	<input type="checkbox"/>		box	<input type="checkbox"/>	
Processing Notes:									
SNAILS									
Name of processor:				Date:		Volume floated:			
Mesh size	Flot	<input type="checkbox"/>	NA ₂ CO ₃ (tick if used)	Processing Notes:					
	Residue	<input type="checkbox"/>							
WET-SIEVING									
Name of processor:				Date:		Volume sieved:			
Processed for (tick one)	Bone and artefacts	<input type="checkbox"/>	Size of bottom sieve (tick one)	1	0.5	0.25			
	Other	<input type="checkbox"/>							
Processing Notes:							NA ₂ CO ₃ (tick if used)		
SUB-SAMPLES									
Sub-samples taken? (tick one)	Yes	<input type="checkbox"/>	Taken for:	Size of sample (tick one/ give weight)	50g	100g	other		
	No	<input type="checkbox"/>							
UNPROCESSED SEDIMENT									
Volume unprocessed (in litres)					Reason retained:				

CB

MATERIAL SORTED		FRACTION SCORE (note abundance 1-4)				SORTING NOTES:
Site code: X. A122.2016		>10 mm	10-4 mm	4-2 mm	2-0.5 mm	
Sample No.	Context No.					
2	907					No diagnostic material in 2-0.5mm
Sorter (initials)			LG	LG	LG	
Checked by (initials)						
Date			08/11/16	08/11/16	29/11/16	
Mammal bone						
Micro-mammal bone (e.g. mouse size)						
Bird bone						
Fish bone						
Amphibian/reptile bone						
Burnt animal bone						
Undifferentiated bone						
Human bone						
Cremated bone						
Charred plant remains (seeds/chaff)						
Charcoal			2			
Mineralised plant remains						
Other plant remains						
Snail						
Marine shell						
Egg shell						
Insect						
Coprolite/ faecal matter						
Burnt flint						
Worked flint						
Flint debitage						
Pottery						
Burnt clay						
Daub						
CBM						
Mortar						
Glass						
Fe (iron)						
Cu (copper alloy)						
Pb (lead)						
Slag						
Coal						
Hammerscale						
Unidentified magnetic material						
Result (please tick action taken for each fraction).	Sorted		/	/	/	
	Discarded					
Retained residues (please tick fraction and give reasons for retaining).	>10mm					
	10-4mm					
	4-2mm					
<2mm						

SAMPLE INFORMATION									
Site code: X.A122.2016					Sample Number: 3				
Feature type: DITCH					Context Number: 909				
Provisional date:					Number of buckets/bags: 4				
Soil Description: 7.542 7/8 REDDISH YELLOW SILTY SAND - QUITE COARSE SAND S-A & S-R, ROUNDED STONES - 10mm-20mm 10%.									
FLOTATION									
Name of processor: 536				Date: 3/11/2016		Volume floated: 40L			
Processed for (tick one)	CPR	<input checked="" type="checkbox"/>	Flot mesh size	250		Flot present (tick one)	Yes	<input checked="" type="checkbox"/>	
	Cremation	<input type="checkbox"/>		Residue mesh size	500		No	<input type="checkbox"/>	
Processing Notes:			Method of flotation (tick one)		Machine	<input checked="" type="checkbox"/>	NA ₂ CO ₃ (tick if used)		
					Bucket	<input type="checkbox"/>			
WATERLOGGED REMAINS									
Name of processor:				Date:		Volume floated:			
Processed for (tick one)	WPR	<input type="checkbox"/>	Mesh size	Flot		Containers used:	bag	<input type="checkbox"/>	
	Insect	<input type="checkbox"/>		Residue			box	<input type="checkbox"/>	
Processing Notes:									
SNAILS									
Name of processor:				Date:		Volume floated:			
Mesh size	Flot	<input type="checkbox"/>	NA ₂ CO ₃ (tick if used)	Processing Notes:					
	Residue	<input type="checkbox"/>							
WET-SIEVING									
Name of processor:				Date:		Volume sieved:			
Processed for (tick one)	Bone and artefacts	<input type="checkbox"/>	Size of bottom sieve (tick one)	1		0.5		0.25	
	Other	<input type="checkbox"/>							
Processing Notes:							NA ₂ CO ₃ (tick if used)		
SUB-SAMPLES									
Sub-samples taken? (tick one)	Yes	<input type="checkbox"/>	Taken for:	Size of sample (tick one/ give weight)	50g	100g	other		
	No	<input type="checkbox"/>							
UNPROCESSED SEDIMENT									
Volume unprocessed (in litres)					Reason retained:				

MATERIAL SORTED		FRACTION SCORE (note abundance 1-4)				SORTING NOTES:
Site code: X-A122.2016		>10 mm	10-4 mm	4-2 mm	2-0.5 mm	
Sample No.	Context No.					
3	909					
Sorter (initials)		SSG →	LG	SR		
Checked by (initials)						
Date		8/11/16 →	8/11/16	5/12/16		
Mammal bone						
Micro-mammal bone (e.g. mouse size)						
Bird bone						
Fish bone						
Amphibian/reptile bone						
Burnt animal bone						
Undifferentiated bone						
Human bone						
Cremated bone						
Charred plant remains (seeds/chaff)						
Charcoal						
Mineralised plant remains						
Other plant remains						
Snail						
Marine shell						
Egg shell						
Insect						
Coprolite/ faecal matter						
Burnt flint						
Worked flint						
Flint debitage						
Pottery						
Burnt clay						
Daub						
CBM						
Mortar						
Glass						
Fe (iron)						
Cu (copper alloy)						
Pb (lead)						
Slag						
Coal						
Hammerscale						
Unidentified magnetic material						
Result (please tick action taken for each fraction).	Sorted	✓	✓	✓	✓	
	Discarded	✓	✓	✓	✓	
Retained residues (please tick fraction and give reasons for retaining).	>10mm					
	10-4mm					
	4-2mm					
	<2mm					

OXFORD ARCHAEOLOGY: ENVIRONMENTAL SAMPLE PROCESSING RECORD

SAMPLE INFORMATION									
Site code: X.A122.2016					Sample Number: 4				
Feature type:					Context Number: E11				
Provisional date:					Number of buckets/bags: 4				
Soil Description: 7.5YR 4/4 BROWN LOAMY SAND, c 30% SUBROUNDED & ROUNDED PEBBLES & GRAVEL.									
FLOTATION									
Name of processor: [Signature]				Date: 3/11/16		Volume floated: 40L			
Processed for (tick one)	CPR	<input checked="" type="checkbox"/>	Flot mesh size	250		Flot present (tick one)	Yes	<input checked="" type="checkbox"/>	
	Cremation	<input type="checkbox"/>		Residue mesh size	500		No	<input type="checkbox"/>	
Processing Notes:			Method of flotation (tick one)		Machine	<input checked="" type="checkbox"/>	NA ₂ CO ₃ (tick if used)		
					Bucket	<input type="checkbox"/>			
WATERLOGGED REMAINS									
Name of processor:				Date:		Volume floated:			
Processed for (tick one)	WPR	<input type="checkbox"/>	Mesh size	Flot	<input type="checkbox"/>	Containers used:	bag	<input type="checkbox"/>	
	Insect	<input type="checkbox"/>		Residue	<input type="checkbox"/>		box	<input type="checkbox"/>	
Processing Notes:									
SNAILS									
Name of processor:				Date:		Volume floated:			
Mesh size	Flot	<input type="checkbox"/>	NA ₂ CO ₃ (tick if used)	Processing Notes:					
	Residue	<input type="checkbox"/>							
WET-SIEVING									
Name of processor:				Date:		Volume sieved:			
Processed for (tick one)	Bone and artefacts	<input type="checkbox"/>	Size of bottom sieve (tick one)	1	0.5	0.25			
	Other	<input type="checkbox"/>							
Processing Notes:							NA ₂ CO ₃ (tick if used)		
SUB-SAMPLES									
Sub-samples taken? (tick one)	Yes	<input type="checkbox"/>	Taken for:	Size of sample (tick one/ give weight)	50g	100g	other		
	No	<input type="checkbox"/>							
UNPROCESSED SEDIMENT									
Volume unprocessed (in litres)					Reason retained:				

[Signature]

MATERIAL SORTED		FRACTION SCORE (note abundance 1-4)				SORTING NOTES:
Site code: XA122.2016		>10 mm	10-4 mm	4-2 mm	2-0.5 mm	
Sample No.	Context No.					
4	611					No diagnostic material in 2-0.5mm
Sorter (initials)		LG	LG	SSG	LG	
Checked by (initials)						
Date		08/11/16	08/11/16	08/11/2016	29/4/16	
Mammal bone						
Micro-mammal bone (e.g. mouse size)						
Bird bone						
Fish bone						
Amphibian/reptile bone						
Burnt animal bone						
Undifferentiated bone						
Human bone						
Cremated bone						
Charred plant remains (seeds/chaff)						
Charcoal			2			
Mineralised plant remains						
Other plant remains						
Snail						
Marine shell						
Egg shell						
Insect						
Coprolite/ faecal matter						
Burnt flint						
Worked flint						
Flint debitage						
Pottery		1				
Burnt clay		1				
Daub						
CBM						
Mortar						
Glass						
Fe (iron)						
Cu (copper alloy)						
Pb (lead)						
Slag						
Coal						
Hammerscale						
Unidentified magnetic material						
IRON STONE		1				
Result (please tick action taken for each fraction).	Sorted	/	/	✓	/	
	Discarded	/	/	✓	/	
Retained residues (please tick fraction and give reasons for retaining).	>10mm					
	10-4mm					
	4-2mm					