
# **ARCHAEOLOGICAL EVALUATION REPORT**





Suffolk County Council Suffolk County Council Archaeological Service

Incraeological Service © April 2007 Lucy Robinson, County Director of Environment and Transport Endeavour House, Russel Road, Ipswich, IP1 2BX SCCAS-

Suffolk County Council Suffolk County Council

Suffolk County Council Suffolk County Council Archaeological Service

#### List of Contributors

All Suffolk C.C. Archaeological Service unless otherwise stated.

Andrew Tester

Senior Project Officer

# Summary

folk County Council pl and Two short trenches excavated across the site of a proposed swimming pool and annex failed to locate any evidence of archaeological activity.

# **SMR** information

Planning application no.	SE/06/2468
Date of fieldwork:	22 March 2007
Grid Reference:	TL 7738 7018
Funding body:	Mr & Mrs Martin
Oasis reference	Suffolkc1-25689

#### **1. Introduction**

d out An archaeological evaluation was carried out at Bunkers Barn, Lackford. The work was a condition on planning application SE/06/2468 which is for a swimming pool and annex. The Brief and Specification for the work was prepared by Robert Carr and was based on evidence of Roman finds discovered close to the site.

The site lies at TL 7738 7018, on land adjoining the course of the Icknield. It is situated close to the watershed between the River Lark and the River Holt on a gentle north facing slope and is at approximately 34.5m OD.

# 2. Methodology

Two machine dug trenches, each 10m long, were excavated across the site of a proposed swimming pool and annex using a flat ditching bucket 1.6m wide. The trenches were positioned at right angles to the main footings and 0 designed to avoid services where possible and provide a representative view of the site, (Figure 2). Digital photos were taken of the trenches and notes taken of the sections. The trenches and spoil were carefully metal-detected. The Ject. (s Suffolk Cologics Archaeologics site has been issued with an SMR N0. LKD017. An OASIS form has been completed for the project. (suffolk 1-25689). Written records are held at Shire hall Bury St Edmunds.

J.Writte

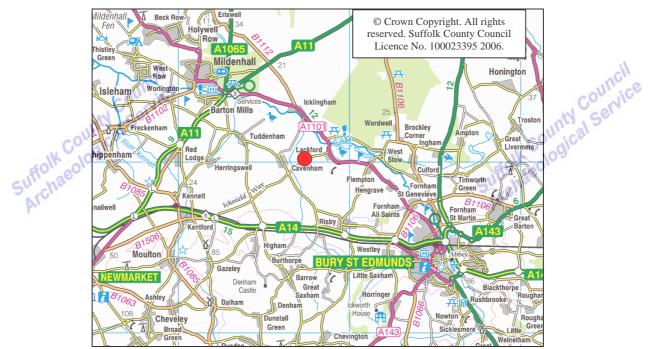


Figure 1. Site Location

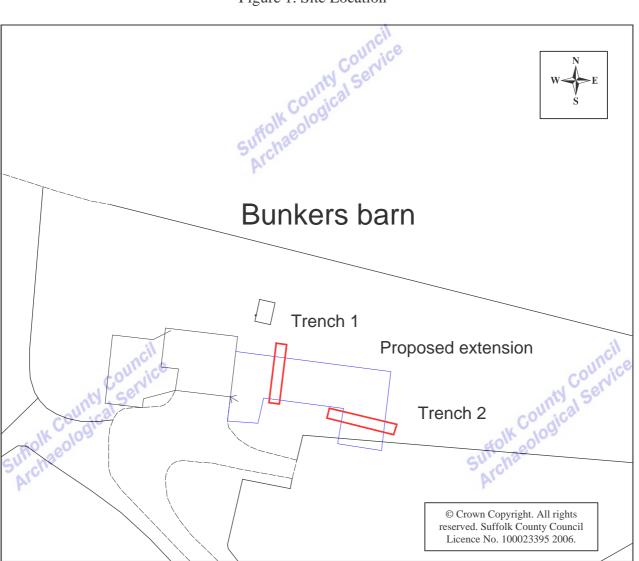


Figure 2. Trench plan

## 3. Results

Trench 1:	This trench was 9.6m in length aligned N-S. The profile consisted of 0.35m of dark
	loam topsoil over 0.05m of orange/brown gravel with sand. Below this was orange
	sand and gravel in patches. The topsoil contained various remains of modern
	building debris including brick. Two drains ran N-S across the trench associated
cours	with the standing building.
Trench 2:	This trench was 10.5m in length and aligned E-W. The profile consisted of 0.35m
uffu aeo.	of dark loam topsoil over 0.05m of orange/brown gravel with sand. Below this was
PAICIN	orange sand with gravel in patches. The topsoil contained various remains of
r	modern building debris including brick.

Table 1. Trench Descriptions

## Discussion

Despite the evidence of disturbance within the topsoil the interface between the orange/brown subsoil and the bright orange sand and natural ground beneath suggests that the soil profile has not been significantly disturbed in recent times. No evidence was found of any archaeological remains either from the trenching or the subsequent metal detecting of the area (this included tures f spoil from recent work re-routing drainage). Variations in soil colour and patches in the gravel are consistent with natural processes.

## **Recommendations**

Given the complete absence of finds or features from the evaluation it is suggested that no further archaeological work is required.

#### Disclaimer

Any opinions expressed in this report about the need for further archaeological work are those of the Field Projects Division alone. The need for further work will be determined by the Local Planning Authority and its archaeological advisors when a planning application is registered. Suffolk County Council's archaeological contracting service cannot accept responsibility for Nice inconvenience caused to clients should the Planning Authority take a different view to that Suffolk County Si Archaeological Si expressed in the report. Suffolk County Archaeological

Suffolk County Council Suffolk County Council

Suffolk County Council Suffolk County Council Archaeological Service

#### **Appendix 1**

# SINIY COUNCIL AL SERVICE - CONSERVATION Brief and Specification for an Archaeological Evaluation BUNKERS BARN, LACKERS T Mincill Suffolk County Counties Suffolk County a Service Suffolk County a Service Suffolk County a Service ARCHAEOLOGICAL SERVICE - CONSERVATION TEAM

The commissioning body should be aware that it may have Health & Safety and other responsibilities, see paragraphs 1.7 & 1.8.

#### 1. Background

This is the brief for the first part of a programme of archaeological work. There is likely to be a requirement for additional work, this will be the subject of another brief.

- 1.1 Planning consent [SE/06/2468] has been given for an extension for a swimming pool.
- The planning consent contains a condition (no. 3) requiring the implementation of a 1.2 programme of archaeological work before development begins (Planning Policy Guidance 16, paragraph 30 condition). An archaeological evaluation is recommended as the first part of such a programme of archaeological work; decisions on the need for, and scope of, any further work will be based upon the results of the evaluation and will be the subject of additional briefs.
- 1.3 The development area lies immediately adjacent to the reported find spot of an 'ancient cemetery' partially excavated in 1867 at Gravel Pit Hill. The same general area is the supposed find spot of a Roman urn and tweezers (County Sites and Monuments LKD 026 & LKD Misc). There is believed to be high potential for early occupation at this location.
- All arrangements for the field evaluation of the site, the timing of the work, access to the 1.4 site, the definition of the precise area of landholding and area for proposed development are to be defined and negotiated with the commissioning body.
- 1.5 Detailed standards, information and advice to supplement this brief are to be found in Standards for Field Archaeology in the East of England, East Anglian Archaeology Occasional Papers 14, 2003.
- 1.6 In accordance with the standards and guidance produced by the Institute of Field Archaeologists this brief should not be considered sufficient to enable the total execution of the project. A Project Design or Written Scheme of Investigation (PD/WSI) based upon this brief and the accompanying outline specification of minimum requirements, is an essential requirement. This must be submitted by the developers, or their agent, to the Conservation Team of the Archaeological Service of Suffolk County Council (Shire Hall, Bury St Edmunds IP33 2AR; telephone/fax: 01284 352443) for approval. The work must not commence until this office has approved both the archaeological contractor as suitable to undertake the work, and the PD/WSI as satisfactory. The PD/WSI will provide

*the basis for measurable standards* and will be used to establish whether the requirements of the planning condition will be adequately met.

- 1.7 Before any archaeological site work can commence it is the responsibility of the developer to provide the archaeological contractor with either the contaminated land report for the site or a written statement that there is no contamination. The developer should be aware that investigative sampling to test for contamination is likely to have an impact on any archaeological deposit which exists; proposals for sampling should be discussed with this office before execution.
- 1.8 The responsibility for identifying any restraints on field-work (e.g. Scheduled Monument status, Listed Building status, public utilities or other services, tree preservation orders, SSSIs, wildlife sites &c.) rests with the commissioning body and its archaeological contractor. The existence and content of the archaeological brief does not over-ride such restraints or imply that the target area is freely available.

#### 2. **Brief for the Archaeological Evaluation**

- 2.1 Establish whether any archaeological deposit exists in the area, with particular regard to any which are of sufficient importance to merit preservation *in situ* [at the discretion of the developer].
- 2.2 Identify the date, approximate form and purpose of any archaeological deposit within the application area, together with its likely extent, localised depth and quality of preservation.
- 2.3 Evaluate the likely impact of past land uses and natural soil processes. Define the potential for existing damage to archaeological deposits. Define the potential for colluvial/alluvial deposits, their impact and potential to mask any archaeological deposit. Define the potential for artificial soil deposits and their impact on any archaeological deposit.
- 2.4 Establish the potential for waterlogged organic deposits in the proposal area. Define the location and level of such deposits and their vulnerability to damage by development where this is defined.
- 2.5 Provide sufficient information to construct an archaeological conservation strategy, dealing with preservation, the recording of archaeological deposits, working practices, timetables and orders of cost.
- 2.6 This project will be carried through in a manner broadly consistent with English Heritage's *Management of Archaeological Projects*, 1991 (*MAP2*), all stages will follow a process of assessment and justification before proceeding to the next phase of the project. Field evaluation is to be followed by the preparation of a full archive, and an assessment of potential. Any further excavation required as mitigation is to be followed by the preparation of a full archive, and final report preparation of a full archive, and an assessment of potential, analysis and final report preparation may follow. Each stage will be the subject of a further brief and updated project design, this document covers only the evaluation stage.
- 2.7 The developer or his archaeologist will give the Conservation Team of the Archaeological Service of Suffolk County Council (address as above) five working days

notice of the commencement of ground works on the site, in order that the work of the archaeological contractor may be monitored.

If the approved evaluation design is not carried through in its entirety (particularly in the 2.8 instance of trenching being incomplete) the evaluation report may be rejected. Alternatively the presence of an archaeological deposit may be presumed, and untested areas included on this basis when defining the final mitigation strategy.

2.9 An outline specification, which defines certain minimum criteria, is set out below. Archa

#### **Specification: Field Evaluation**

3.

- 3.1 Trial trenches are to be excavated to cover a minimum 5% by area of the development area and shall be positioned to sample all parts of the site. Linear trenches are thought to be the most appropriate sampling method. Trenches are to be a minimum of 1.8m wide unless special circumstances can be demonstrated. If excavation is mechanised a toothless 'ditching bucket' must be used. A scale plan showing the proposed locations of the trial trenches should be included in the Project Design and the detailed trench design must be approved by the Conservation Team of the Archaeological Service before field work begins.
- 3.2 The topsoil may be mechanically removed using an appropriate machine fitted with toothless bucket and other equipment. All machine excavation is to be under the direct control and supervision of an archaeologist. The topsoil should be examined for archaeological material.
- The top of the first archaeological deposit may be cleared by machine, but must then be 3.3 cleaned off by hand. There is a presumption that excavation of all archaeological deposits will be done by hand unless it can be shown there will not be a loss of evidence by using a machine. The decision as to the proper method of further excavation will be made by the senior project archaeologist with regard to the nature of the deposit.
- 3.4 In all evaluation excavation there is a presumption of the need to cause the minimum disturbance to the site consistent with adequate evaluation; that significant archaeological features, e.g. solid or bonded structural remains, building slots or postholes, should be preserved intact even if fills are sampled.
- 3.5 There must be sufficient excavation to give clear evidence for the period, depth and nature of any archaeological deposit. The depth and nature of colluvial or other masking Servic deposits must be established across the site.
- Archaeological contexts should, where possible, be sampled for palaeoenvironmental 3.6 Best practice should allow for sampling of interpretable and datable remains. archaeological deposits and provision should be made for this. The contractor shall show what provision has been made for environmental assessment of the site and must provide details of the sampling strategies for retrieving artefacts, biological remains (for palaeoenvironmental and palaeoeconomic investigations), and samples of sediments and/or soils (for micromorphological and other pedological/sedimentological analyses. Advice on the appropriateness of the proposed strategies will be sought from J Heathcote, English Heritage Regional Adviser for Archaeological Science (East of England). A guide to sampling archaeological deposits (Murphy and Wiltshire 1994) is available.

- 3.7 Any natural subsoil surface revealed should be hand cleaned and examined for archaeological deposits and artefacts. Sample excavation of any archaeological features revealed may be necessary in order to gauge their date and character.
- 3.8 Metal detector searches must take place at all stages of the excavation by an experienced metal detector user.
- 3.9 All finds will be collected and processed (unless variations in this principle are agreed with the Conservation Team of SCC Archaeological Service during the course of the evaluation).
- 3.10 Human remains must be left *in situ* except in those cases where damage or desecration are to be expected, or in the event that analysis of the remains is shown to be a requirement of satisfactory evaluation of the site. However, the excavator should be aware of, and comply with, the provisions of Section 25 of the Burial Act 1857. *"Guidance for best practice for treatment of human remains excavated from Christian burial grounds in England" English Heritage and the Church of England 2005* provides advice and defines a level of practice which should be followed whatever the likely belief of the buried individuals.
- 3.11 Plans of any archaeological features on the site are to be drawn at 1:20 or 1:50, depending on the complexity of the data to be recorded. Sections should be drawn at 1:10 or 1:20 again depending on the complexity to be recorded. Any variations from this must be agreed with the Conservation Team.
- 3.12 A photographic record of the work is to be made, consisting of both monochrome photographs and colour transparencies.
- 3.13 Topsoil, subsoil and archaeological deposit to be kept separate during excavation to allow sequential backfilling of excavations.

#### 4. General Management

- 4.1 A timetable for all stages of the project must be agreed before the first stage of work commences, including monitoring by the Conservation Team of SCC Archaeological Service.
- 4.2 The composition of the project staff must be detailed and agreed (this is to include any subcontractors).
- 4.3 It is the archaeological contractor's responsibility to ensure that adequate resources are available to fulfil the brief.
- 4.4 A general Health and Safety Policy must be provided, with detailed risk assessment and management strategy for this particular site.
- 4.5 No initial survey to detect public utility or other services has taken place. The responsibility for this rests with the archaeological contractor.
- 4.6 The Institute of Field Archaeologists' *Standard and Guidance for Archaeological Deskbased Assessments* and for *Field Evaluations* should be used for additional guidance in the execution of the project and in drawing up the report.

#### 5. **Report Requirements**

5.1 An archive of all records and finds must be prepared consistent with the principles of English Heritage's *Management of Archaeological Projects*, 1991 (particularly Appendix 3.1 and Appendix 4.1).

رزا

- 5.2 The data recording methods and conventions used must be consistent with, and approved by, the County Sites and Monuments Record.
- 5.3 The objective account of the archaeological evidence must be clearly distinguished from its archaeological interpretation.
- 5.4 An opinion as to the necessity for further evaluation and its scope may be given. No further site work should be embarked upon until the primary fieldwork results are assessed and the need for further work is established
- 5.5 Reports on specific areas of specialist study must include sufficient detail to permit assessment of potential for analysis, including tabulation of data by context, and must include non-technical summaries.
- 5.6 The Report must include a discussion and an assessment of the archaeological evidence. Its conclusions must include a clear statement of the archaeological potential of the site, and the significance of that potential in the context of the Regional Research Framework (*East Anglian Archaeology*, Occasional Papers 3 & 8, 1997 and 2000).
- 5.7 Finds must be appropriately conserved and stored in accordance with *UK Institute of Conservators Guidelines*. The finds, as an indissoluble part of the site archive, should be deposited with the County SMR if the landowner can be persuaded to agree to this. If this is not possible for all or any part of the finds archive, then provision must be made for additional recording (e.g. photography, illustration, analysis) as appropriate. Account must be taken of any requirements the County SMR may have regarding the conservation, ordering, organisation, labelling, marking and storage of excavated material.
- 5.8 The site archive is to be deposited with the County SMR within three months of the completion of fieldwork. It will then become publicly accessible.
- 5.9 Where positive conclusions are drawn from a project (whether it be evaluation or excavation) a summary report, in the established format, suitable for inclusion in the annual 'Archaeology in Suffolk' section of the *Proceedings of the Suffolk Institute for Archaeology*, must be prepared. It should be included in the project report, or submitted to the Conservation Team, by the end of the calendar year in which the evaluation work takes place, whichever is the sooner.
- 5.10 County SMR sheets must be completed, as per the county SMR manual, for all sites where archaeological finds and/or features are located.

- 5.11 At the start of work (immediately before fieldwork commences) an OASIS online record http://ads.ahds.ac.uk/project/oasis/ must be initiated and key fields completed on Details, Location and Creators forms.
- All parts of the OASIS online form must be completed for submission to the SMR. This 6.12 shor Suffolk Colog Archaeolog should include an uploaded .pdf version of the entire report (a paper copy should also be included with the archive).

Specification by: R D Carr

Suffolk County Council Archaeological Service Conservation Team Environment and Transport Department Shire Hall **Burv St Edmunds** Suffolk IP33 2AR County Council Rological Servic

Tel: 01284 352441

Date: 12 February 2007

Reference: /Bunkers Barn

This brief and specification remains valid for 12 months from the above date. If work is not carried out in full within that time this document will lapse; the authority should be notified and a revised brief and specification may be issued.

If the work defined by this brief forms a part of a programme of archaeological work required by a Planning Condition, the results must be considered by the Conservation Team of the Archaeological Service of Suffolk County Council, who have the responsibility for advising the appropriate Planning Authority. Suffolk County Countrice Suffolk County Countrice Archaeological Service Suffolk County Counties