Devon County Council Historic Environment Record

Civil Parish & District: Bishopsteignton, Teignbridge	National Grid Reference SX 91775 75440		Number:	
Subject: Archaeological monitoring at the 7 th Tee, Teignmouth Golf Course Photo attached? N				
Planning Application no: 09/00757/FUL		Recipient museum: Royal Albert Memorial Museum		
OASIS ID: exeterar1-67494		Museum Accession no: 277/2009		
Contractor's reference number/code: EA6887		Dates fieldwork undertaken: 07.07.2009 and 16.11.2009		

Description of works:

Archaeological monitoring was undertaken by Exeter Archaeology during groundworks associated with the construction of a new toilet adjacent to the 7th tee at Teignmouth Golf Club, Bishopsteignton, Devon. The work was required as a condition of planning permission. Teignmouth Golf Course broadly occupies the southwestern portion of Little Haldon, a southern outlier of the hills that form Great Haldon to the north, and overlooks, from a height of some 245m AOD, the mouth of the river Teign to the south. The geology comprises Eocene gravels over Cretaceous greensand, supporting heath with mixed birch and pine scrub.

The proposed development comprises the construction of a single new toilet block 1.8m square, a 2m square septic tank, and a soakaway trench 500mm wide and 10m long, adjacent to the 7th tee.

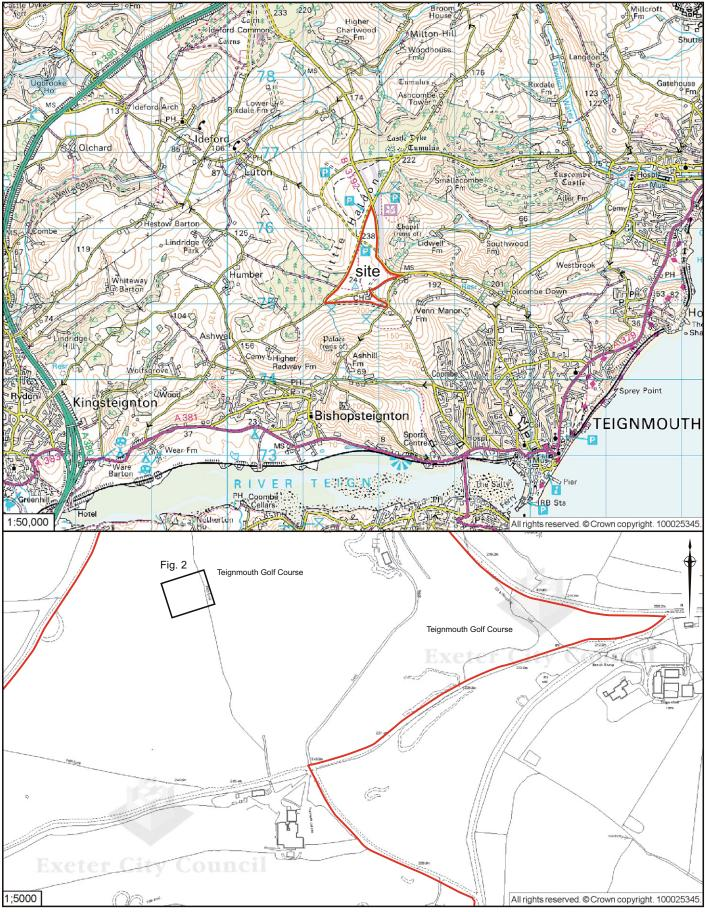
Results:

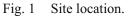
In all cases, groundworks exposed only *c*.200mm of stoney heathland soil and heather root-mat lying directly on natural flint gravel.

Conclusion:

No archaeological features, deposits, or artefacts were present.

Recorders:	Date sent to HER:
P. Pearce & A. Farnell (Exeter Archaeology)	16-11-2009





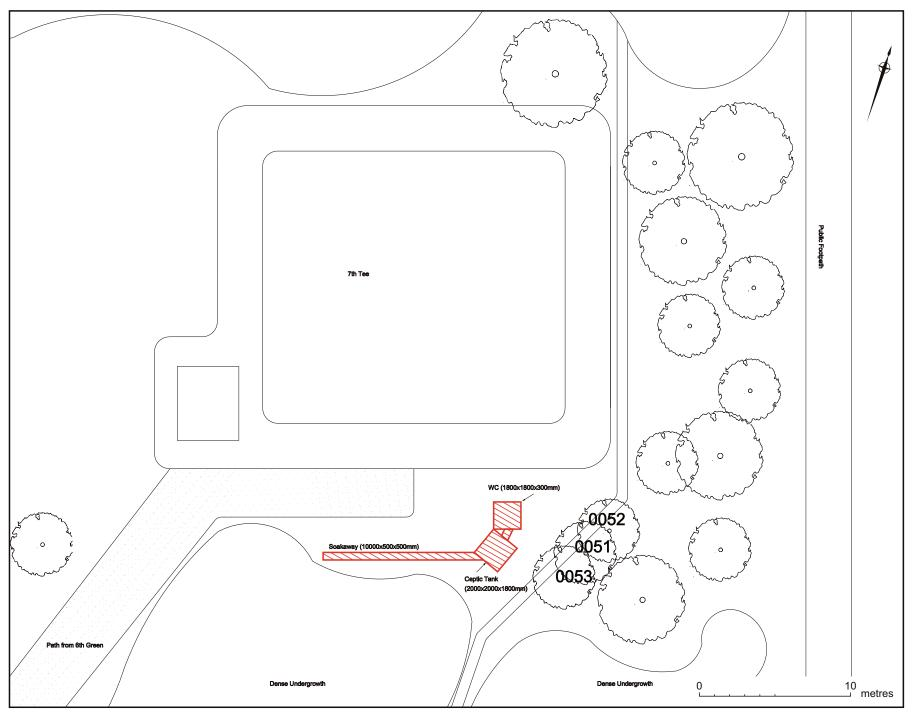


Fig. 2 Location of observations (red). Plan reproduced with the permission of MJS Printing and Design.