ARCHAEOLOGICAL SOLUTIONS LTD

THE MILL TOWER, COURSERS ROAD COLNEY HEATH, ST ALBANS

HISTORIC BUILDING PHOTOGRAPHIC RECORDING

Authors: Tansy Collins BSc			
NGR: TL 2047 0544	Report No: 4083		
District: St Albans	Site Code: AS 1503		
Approved: Claire Halpin	Project No: 4565		
Signed:	Date: May 2012		

98-100 Fore Street, Hertford SG14 1AB Tel 01992 558170

Unit 6, Brunel Business Court, Eastern Way, Bury St Edmunds IP32 7AJ Tel 01284 765210

e-mail info@ascontracts.co.uk www.archaeologicalsolutions.co.uk











This report is confidential to the client. Archaeological Solutions Ltd accepts no responsibility or liability to any third party to whom this report, or any part of it, is made known. Any such party relies upon this report entirely at their own risk. No part of this report may be reproduced by any means without permission.

CONTENTS

OASIS SUMMARY SHEET

SUMMARY

- 1 INTRODUCTION
- 2 DESCRIPTION OF THE SITE
- 3 METHOD OF WORK
- 4 PHOTOGRAPHIC SURVEY

DEPOSITION OF ARCHIVE

ACKNOWLEDGEMENTS

BIBLIOGRAPHY

APPENDICES

- 1 BUILDING LISTINGS
- 2 HER SUMMARY SHEET

OASIS SUMMARY SHEET

Project details	
Project name	The Mill Tower, Coursers Road, Colney Heath

In May 2012, AS Ltd carried out an historic building photographic survey at The Mill Tower in Colney Heath, Hertfordshire. The recording was carried out in order to comply with a condition of planning / listed building consent for the installation of a high level passive ventilator into the apex of the mill tower and removal of existing external epoxy resin coating and refinishing in vapour permeable paint.

The photographic recording was carried out with medium format black and white film duplicated by digital photography and included general views of the exterior of the mill tower as well as detailed shots of the nature of the brickwork as well as window apertures and similar.

Project dates (fieldwork)	23 rd May 2012					
Previous work (Y/N/?)	N	Future	e work	TBC		
P. number	4565	Site code		AS1503		
Type of project	Historic building photographic recording					
Site status	Grade II Listed					
Current land use	Former wind	dmill tov	ver			
Planned development	Repair and I					
Main features (+dates)	Mid-19 th century mill tower					
Significant finds (+dates)	n/a					
Project location						
County/ District/ Parish	Hertfordshire St Albans Colney Heat				Colney Heath	
HER/ SMR for area	Hertfordshire HER					
Post code (if known)	-					
Area of site						
NGR	TL 2047 0544					
Height AOD (max/ min)	c. 75m AOD					
Project creators						
Brief issued by	-					
Project supervisor/s	Tansy Collins					
Funded by	Mr and Mrs Ketley					
Full title	The Mill Tower, Coursers Road, Colney Heath: historic building					
	photographic recording					
Authors	Collins, T.					
Report no.	4083					
Date (of report)	May 2012					

THE MILL TOWER, COURSERS ROAD COLNEY HEATH, HERFORDSHIRE

HISTORIC BUILDING PHOTOGRAPHIC RECORDING

SUMMARY

In May 2012, AS Ltd carried out an historic building photographic survey at The Mill Tower in Colney Heath, Hertfordshire. The recording was carried out in order to comply with a condition of planning / listed building consent for the installation of a high level passive ventilator into the apex of the mill tower and removal of existing external epoxy resin coating and refinishing in vapour permeable paint.

The photographic recording was carried out with medium format black and white film duplicated by digital photography and included general views of the exterior of the mill tower as well as detailed shots of the nature of the brickwork as well as window apertures and similar.

1 INTRODUCTION

- 1.1 In May 2012, Archaeological Solutions Ltd (AS) carried out an historic building photographic survey at The Mill Tower in Colney Heath, Hertfordshire (NGR TL 2047 0554). The recording was carried out in order to comply with a condition of planning / listed building consent for the installation of a high level passive ventilator into the apex of the mill tower and removal of existing external epoxy resin coating and refinishing in vapour permeable paint (St Albans Council Planning Ref. 5/11/1704LB & 5/11/1586).
- 1.2 The historic building assessment conformed to a specification prepared by AS dated 15th December 2011 as well as guidelines laid out in the English Heritage document *Understanding Historic Buildings: a guide to good recording practice* (2006). The programme of work defined in the specification comprised an initial external photographic recording following the removal of the existing epoxy resin coating and the exposure of the brick fabric, which is the subject of this report. Following the submission of this record, St Albans District Council (SADC) will confirm if any further recording works are required which will follow the objectives laid out in the second part of the specification.
- 1.3 The objective of this project included a full photographic recording of the exterior of the mill tower.

Planning policy

1.4 The National Planning Policy Framework (NPPF 2012) states that those parts of the historic environment that have significance because of their historic, archaeological, architectural or artistic interest are heritage assets. The NPPF aims to deliver sustainable development by ensuring that policies and decisions that concern the historic environment recognise that heritage assets are a non-renewable resource, take account of the wider social, cultural, economic and environmental benefits of heritage conservation, and recognise that intelligently managed change may sometimes be necessary if heritage assets are to be maintained for the long term. The NPPF requires applications to describe the

significance of any heritage asset, including its setting that may be affected in proportion to the asset's importance and the potential impact of the proposal.

1.5 The NPPF aims to conserve England's heritage assets in a manner appropriate to their significance, with substantial harm to designated heritage assets (i.e. listed buildings, scheduled monuments) only permitted in exceptional circumstances when the public benefit of a proposal outweighs the conservation of the asset. The effect of proposals on non-designated heritage assets must be balanced against the scale of loss and significance of the asset, but non-designated heritage assets of demonstrably equivalent significance may be considered subject to the same policies as those that are designated. The NPPF states that opportunities to capture evidence from the historic environment, to record and advance the understanding of heritage assets and to make this publicly available is a requirement of development management. This opportunity should be taken in a manner proportionate to the significance of a heritage asset and to impact of the proposal, particularly where a heritage asset is to be lost.

2 METHODOLOGY

- 2.1 The site was visited on the 23rd May 2012 in order to carry out the photographic recording of the exterior of the building. The photographic recording was carried out by Tansy Collins using medium format (4.5cm x 6cm) black and white film and included all external views. This utilised a Zenza Bronica ETRS camera and Ilford HP5 IOS 400 120mm film. Colour photographs were taken using a Canon 1000D (10 megapixels) digital camera, duplicating the black and white photography, and supplementary colour photography used 35mm Ektachrome colour transparency. External lighting and weather conditions were good at the time of the survey and a scale was used wherever possible.
- 2.2 Scaffolding had been erected around the tower to enable to the removal of the epoxy resin coating and these were in place at the time of the survey. Detailed shots were taken from each of the scaffolding levels and these were used to locate the photographs but do not relate to any floor levels within the building. The digital photographs have been included as colour plates, together with location plots shown on sketch plans (Fig. 2)

3 DESCRIPTION OF THE SITE (Fig. 1)

- 3.1 Colney Heath is a comparatively large village situated south-east of St Albans and south-west of Hatfield in the southern part of Hertfordshire. The immediate landscape is fairly rural in appearance despite the proximity of Hatfield as well as motorways to the east and south.
- 3.2 The site itself lies to the south-west of the village on the west side of Coursers Road given access via a short driveway. The mill tower is now linked to the main house by modern connecting units to the south-east.
- 3.3 The mill tower is Grade II listed (Appendix 1) as mid-19th century in date, the sails removed *c.* 1890. It is constructed of red brick pierced by small casement windows. No early OS maps indicate the presence of a windmill, and by 1879 is referred to as a corn mill by which time it may have been steam powered. Porbable original structures formerly survived adjoining the mill tower,

but these were demolished with the construction of the modern extensions and the mill tower itself converted for residential use with no evidence for surviving machinery.

4 PHOTOGRAPHIC SURVEY



DP 01 North-east elevation of the mill tower with house to the south-east, taken from the north-east



North-east elevation of the mill tower, taken from the north-east

DP 02



DP 03 North side of the mill tower with house to the rear, taken from the north



DP 04 North side of the mill tower, taken from the north



DP 05 West side of the mill tower with the house to the rear, taken from the west



DP 06 View of the house with the mill tower to the rear, taken from the east



DP 07 Sample of English bond brickwork at ground floor level, taken from the north-West



DP 08 Casement window on the west side at ground floor level, taken from the south-west



DP 09 Cambered arch over casement window on the west side at ground floor level with repaired brickwork, taken from the south-west




DP 10 Blocked aperture on the south side of the mill tower at Level 2, taken from the west



DP 11 Sample of brickwork laid in a variable bond at level 2, taken from the east



DP 12 Casement window on the west side at Level 3, taken from the north-east



DP 13 Sample of header bond brickwork at Level 4, taken from the north-west




DP 14 Header bond brickwork at Level 4, taken from the north-east



DP 15 North side of the mill tower at Level 5 showing casement window, taken from the north-west



DP 16 Casement window on the south side of the mill tower at Level 5, taken from the south-east



DP 17 Modern concrete dome and leading at the apex to the mill tower, taken from the west

DEPOSITION OF THE ARCHIVE

An archive of all materials produced by the report has been created and listed. Copies of the final report will be issued to the local planning authority and Hertfordshire HER. The archive will be lodged with HALS.

ACKNOWLEDGEMENTS

Archaeological Solutions Limited would like to thank Tony Statham of Briffa Phillips Ltd for commissioning the project on behalf of their clients Mr and Mrs Ketley.

BIBLIOGRAPHY

Gurney, D. 2003 Standards for Field Archaeology in the East of England. East Anglian Archaeology Occasional Paper no. 14

English Heritage (EH) 2006 Understanding Historic Buildings: A guide to good recording practise. EH, Swindon

Moore, C. 1999 Hertfordshire Windmills and Windmillers Windsup Publishing Hertfordshire

APPENDIX 1 BUILDING LISTINGS

List entry Summary

This building is listed under the Planning (Listed Buildings and Conservation Areas) Act 1990 as amended for its special architectural or historic interest.

Name: MILL AT MILL HOUSE List entry Number: 1296524

Location: MILL AT MILL HOUSE, COURSERS ROAD

The building may lie within the boundary of more than one authority.

County District District Type Parish

Hertfordshire St. Albans District Authority Colney Heath

National Park: Not applicable to this List entry.

Grade: II

Date first listed: 27-Sep-1984

Date of most recent amendment: Not applicable to this List entry.

Legacy System Information

The contents of this record have been generated from a legacy data system.

Legacy System: LBS

UID: 163547
Asset Groupings

This list entry does not comprise part of an Asset Grouping. Asset Groupings are not part of the official record but are added later for information.

List entry Description

Details:

TL 20 NW COLNEY HEATH COURSERS ROAD (west side) COLNEY HEATH

11/12 Mill at Mill House

- II

Windmill, the sails removed c.1890. Built soon after 1862. Tarred red brick cone with cemented top. Some C20 replacement brick to ground floor. Small casement windows on 3 levels, one on W side retaining glazing bars. About 15 metres high. Known as Colney Heath Mill. (M Tomkins Hertfordshire Countryside, 1972).

Listing NGR: TL2048505446

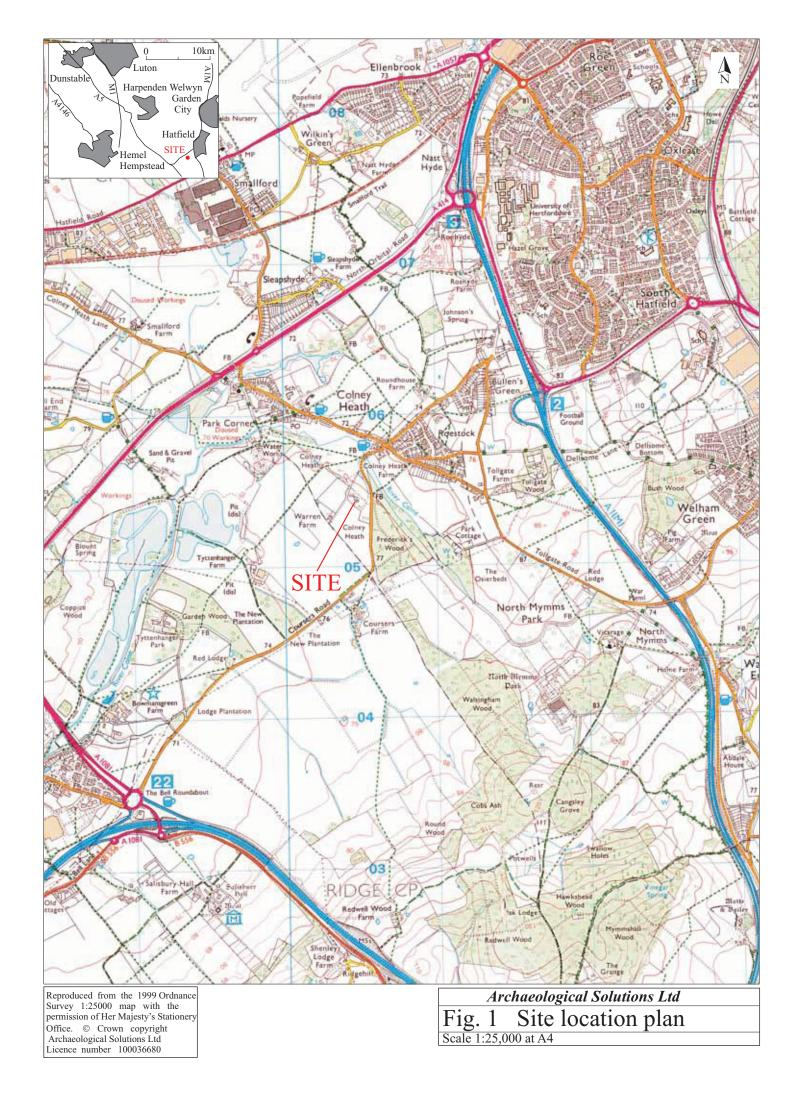
Book Reference - Author: M Tomkins - Title: Hertfordshire - Date: 1972

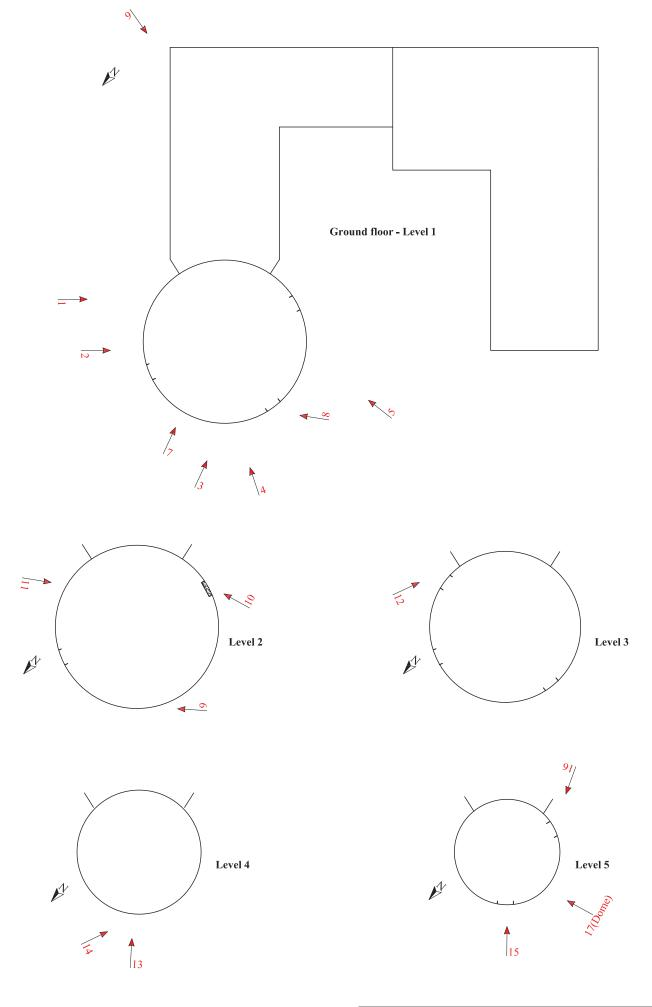
APPENDIX 2 HER SUMMARY SHEET

Site name and	The Mill Tower, Coursers Road, Colney Heath, Hertfordshire			
address:				
County: Hertfordshire	District: St Albans			
Village/Town:	Parish: Colney Heath			
Colney Heath				
Planning application	5/11/1704LB & 5/11/1586			
reference:				
Client	Mr & Mrs M Ketley			
name/address/tel:				
Nature of application:	Repair and renovation			
Present land use:	Residential			
Size of application	Size of area investigated:			
area:	·			
NGR (8 figures):	TL 2047 0544			
Site Code:	AS 1503			
Site director /	Archaeological Solutions Ltd			
organisation:				
Type of work:	Historic building photographic recording			
Date of work:	May 2012			
Location of				
finds/Curating				
museum:	41.			
Related SMR Nos: -	Periods represented: mid-19 th century			
Relevant previous	-			
summaries/reports: -				
Summary of fieldwork results:	In May 2012, AS Ltd carried out an historic building photographic survey at The Mill Tower in Colney Heath, Hertfordshire. The recording was carried out in order to comply with a condition of planning / listed building consent for the installation of a high level passive ventilator into the apex of the mill tower and removal of existing external epoxy resin coating and refinishing in vapour permeable paint. The photographic recording was carried out with medium			
Author of cummon	format black and white film duplicated by digital photography and included general views of the exterior of the mill tower as well as detailed shots of the nature of the brickwork as well as window apertures and similar.			
Author of summary: Tansy Collins	Date of Summary: May 2012			

APPENDIX 6 BUILDING RECORDING ARCHIVE FORM

Site Details									
Site Name: The Mill Tower, Coursers Road, Colney Heath									
County: Hertfordshire			Mus	eum Co	ollecti	ng A	rea: HA	LS	
Site Code: AS 1503			Proj	ect Nur	nber:	4565			
Date of Work: May	Date of Work: May 2012			Related Work:					
Brief/s				Specifi	icatio	n/s			
Date	Prese	ent		Date			Pres	Present	
None	-			15 th De	c 201	1	Yes	Yes	
Site Records (Des	criptio	n)							
1 sheets A4 photogr	raphic I	ocations							
Site Drawings (Giv	e Deta	ils of Form	nats	& Size)					
-									
Architect's Drawin	gs:								
-									
Digital Drawings									
Printouts of Drawi	ngs	Printouts	of E)ata		Digi	ital Data	a	
In report				Digital photo					
						and	drawing	gs on CD	
Reports									
Report No		Report Type				Present			
4083	Histo	listoric building recording				Yes			
Site Photographs									
Black & White Contact Prints		-	Colour Slide						
	legs	Negs		ontacts	Film		Negs	Present	
No Type		Present		esent	No				
	l-14	Yes	Ye		1		22-27	Yes	
Photographic Location Plans Present? (Give Details)									
In report and separate printout in archive folder									
Digital Photographs (Give Details):									
Digital photography duplicates black and white photography. Index and									
selected plates printed in report. Separate printout of index included in archive folder and digitally on CD.									
rolder and digitally d	loider and digitally on CD.								





Archaeological Solutions Ltd
Photographic location plan Fig. 2

Not to scale