

Crown Copyright Reserved Photo: by J. K. St. Joseph Waulud's Bank aerial photograph looking north-west. The excavation sites are marked I and II.





PLATE III



(a) WALLUD'S BANK, the Neolithic Hut site looking north-east.

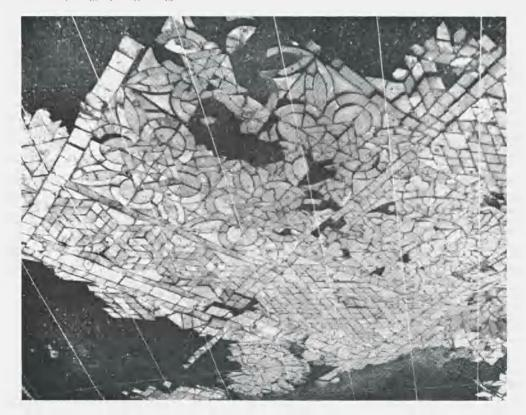


(b) WAULUD'S BANK, Rinyo-Clacton and Indeterminate Neolithic sherds.



Crown Copyright Reserved PwILBURY HILL from the south. Excavation \rightarrow 1959 1960 - .

Photo: by J. K. St. Joseph



Рһою: Аlexander Chrystal, А.к.н.н.л.

waярем аввет, Tile mosaic floor looking northwards.



WARDEN ABBEY (a) Box G2/A South eastern angle buttress of choir, showing depth at which foundations were found. The light coloured brick feature to the right of the picture is part of a Tudor out house.



WARDEN ABBEY (b) Box F3/B looking south eastwards, south wall of choir with part of buttress showing single block of dressed limestone plinth at original ground level.

PLATE VI