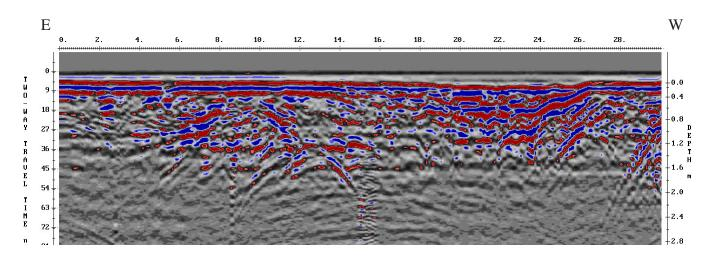
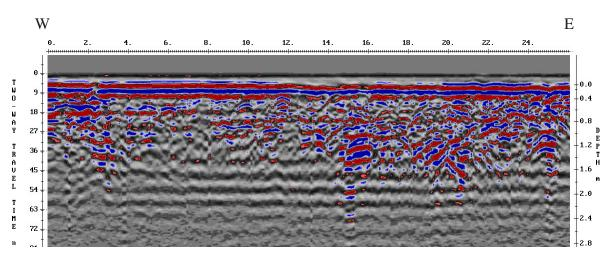
High Ercall

Radargrams

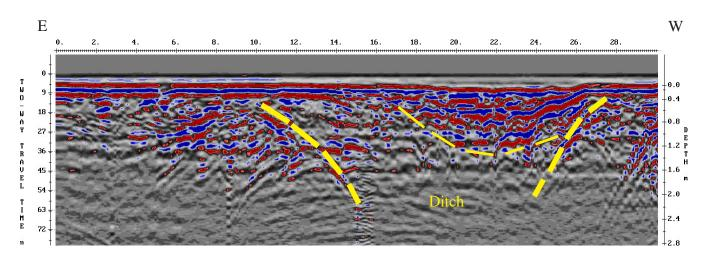
Line 1 - Lawn west of house



Line 2 - Graveyard east of church



Line 1 Simplified Interpretation



GSB Prospection 2001/34