APPENDIX 5: PHOTOGRAPHIC ARCHIVE





- 1. (LEFT) Trench #1; VIEWED FROM THE WEST (SCALE 2M).
- 2. (RIGHT) AS ABOVE, VIEWED FROM THE EAST (SCALE 2M).



3. Trench #1, the western end over the terminus of the henge ditch [2902]; viewed from the south-west (scale 2m).




4. Trench #1, feature [2908]; viewed from the south (scale 2m).



5. Trench #1, feature [2910]; viewed from the south (scale 2m).



6. Trench #1, features [2912] [2914] and [2916]; viewed from the south (scale 2m).



7. Trench #1, feature [2918]; viewed from the south (scale 2m).



8. TRENCH #1, FEATURE [2920]; VIEWED FROM THE SOUTH (SCALE 2M).



9. (LEFT) TRENCH #2, VIEWED FROM THE SOUTH (SCALE 2M).
10. (RIGHT) AS ABOVE, DETAIL OF HENGE DITCH [3010]; VIEWED FROM THE SOUTH (SCALE 2M).



11. Trench #2, viewed from the North (Scale 2M).



12. Trench #2, features [3004] [3006] and [3008]; viewed from the east (scale 2m).

45




13. Trench #2, henge ditch [3010]; viewed from the south-east (scale 2m).



14. Trench #2, henge ditch [3010]; viewed from the north-east (scale 2m).




15. TRENCH #2, FEATURES [3016] [3018] [3020] AND [3022]; VIEWED FROM THE EAST (SCALE 2M).




16. Trench #2, feature [3024]; viewed from the east (scale 2m).



17. Trench #2, feature [3026]; viewed from the east (scale 2m).



 $18.\ Trench\ \#2,\ group\ <3028>;\ viewed\ from\ the\ east\ (scale\ 2m).$



20. TRENCH #2, FEATURE [3029]; VIEWED FROM THE EAST (SCALE 2M).



 $21.\,\text{Trench}\,\text{\#}2\text{, feature}\,[3031]\text{; viewed from the east (scale 2m)}.$



22. AS ABOVE, VIEWED FROM THE SOUTH-EAST (SCALE 2M).



 $23.\,Trench\,\#2$, henge ditch [3010]; viewed from the south-east (scale 2m).





24. (LEFT) TRENCH #3, VIEWED FROM THE SOUTH-WEST (SCALE 2M). 25. (RIGHT) AS ABOVE, VIEWED FROM THE NORTH-EAST (SCALE 2M).



 $26.\,Trench\,\#3,\,feature\,[3109];$ viewed from the south-east (scale 2m).



27. Trench #3, Feature [3107]; VIEWED FROM THE SOUTH-EAST (SCALE 2M).



28. Trench #3, North-West facing section at the Western end, showing layers (3002) and (3013); viewed from the North (scale 2m).



29. Trench #3, North-West facing section towards the Western end, showing the grey gritty sand to the base of the ploughsoil (indicated); viewed from the North (scale 2m).



30. (LEFT) Trench #3, feature [3105]; viewed from the east (scale 2m). 31. (RIGHT) Trench #3, feature [3103]; viewed from the east (scale 2m).



32. TRENCH #4, VIEWED FROM THE NORTH-NORTH-WEST (SCALE 2M).



 $33.\ \mbox{As above, viewed from the south-south-west (scale <math display="inline">2\mbox{m}).}$



34. TRENCH #4, FEATURE [3204]; VIEWED FROM THE WEST (SCALE 2M).



 $35.\ Trench\ \#4$, feature [3206]; viewed from the west (scale 2m).



36. Trench #4, features [3208] and [3210]; viewed from the west (scale 2m).



 $37.\,\text{Trench}\,\text{\#4}\text{, feature}\,[3212]\text{; viewed from the west (scale 2m)}.$



38. TRENCH #4, FEATURE [3215]; VIEWED FROM THE WEST (SCALE 2M).



39. (LEFT) TRENCH #3 WITH BLUE GLASS CHIPS IN PLACE; VIEWED FROM THE NORTH-EAST. 40. (RIGHT) TRENCH #4 WITH BLUE GLASS CHIPS IN PLACE; VIEWED FROM THE NORTH.



41. SOUTH-FACING SECTION OF TP#1; VIEWED FROM THE SOUTH.



42. South-facing section of TP#2; viewed from the south.



43. SOUTH-FACING SECTION OF TP#3; VIEWED FROM THE SOUTH.



44. SOUTH-FACING SECTION OF TP#4; VIEWED FROM THE SOUTH.



45. South-facing section of TP#5; viewed from the south.



46. SOUTH-FACING SECTION OF TP#6; VIEWED FROM THE SOUTH.



47. SOUTH-FACING SECTION OF TP#7; VIEWED FROM THE SOUTH.



48. South-facing section of TP#8; viewed from the south.



49. SOUTH-FACING SECTION OF TP#9; VIEWED FROM THE SOUTH.



50. SOUTH-FACING SECTION OF TP#10; VIEWED FROM THE SOUTH.



51. SOUTH-FACING SECTION OF TP#11; VIEWED FROM THE SOUTH.



52. SOUTH-FACING SECTION OF TP#12; VIEWED FROM THE SOUTH.



53. SOUTH-FACING SECTION OF TP#13; VIEWED FROM THE SOUTH.



 $54.\,South\mbox{-}{\rm Facing}$ section of TP#14; viewed from the south.



55. South-facing section of TP#15; viewed from the south.




 $56.\,South\mbox{-facing section}$ of TP#16; viewed from the south.



57. SOUTH-FACING SECTION OF TP#17; VIEWED FROM THE SOUTH.



 $58.\,South\mbox{-}{\it Facing section of TP} \#18; \mbox{viewed from the south}.$



59. SOUTH-FACING SECTION OF TP#19; VIEWED FROM THE SOUTH.



 $60.\,South\mbox{-}{\rm Facing}$ section of TP#20; viewed from the south.



61. SOUTH-FACING SECTION OF TP#21; VIEWED FROM THE SOUTH.




62. South-facing section of TP#22; viewed from the south.



63. SOUTH-FACING SECTION OF TP#23; VIEWED FROM THE SOUTH.



 $64.\,South\mbox{-}{\mbox{Facing section}}$ of TP#24; viewed from the south.



65. SOUTH-FACING SECTION OF TP#25; VIEWED FROM THE SOUTH.



 $66.\,South\mbox{-facing section}$ of TP#26; viewed from the south.



67. SOUTH-FACING SECTION OF TP#27; VIEWED FROM THE SOUTH.



 $68.\,South\text{-}\mathsf{Facing}\,\mathsf{section}\,\mathsf{of}\,\mathsf{TP\#28};\mathsf{viewed}\,\mathsf{from}\,\mathsf{the}\,\mathsf{south}.$



69. (LEFT) TRENCH #4 AFTER HEAVY RAIN; VIEWED FROM THE SOUTH.70. (RIGHT) THE OVERFLOW CHANNEL CUT FOR TRENCH #4; VIEWED FROM THE SOUTH-EAST.



THE OLD DAIRY
HACCHE LANE BUSINESS PARK
PATHFIELDS BUSINESS PARK
SOUTH MOLTON
DEVON
EX36 3LH

Tel: 01769 573555
EMAIL: MAIL@SWARCH.NET