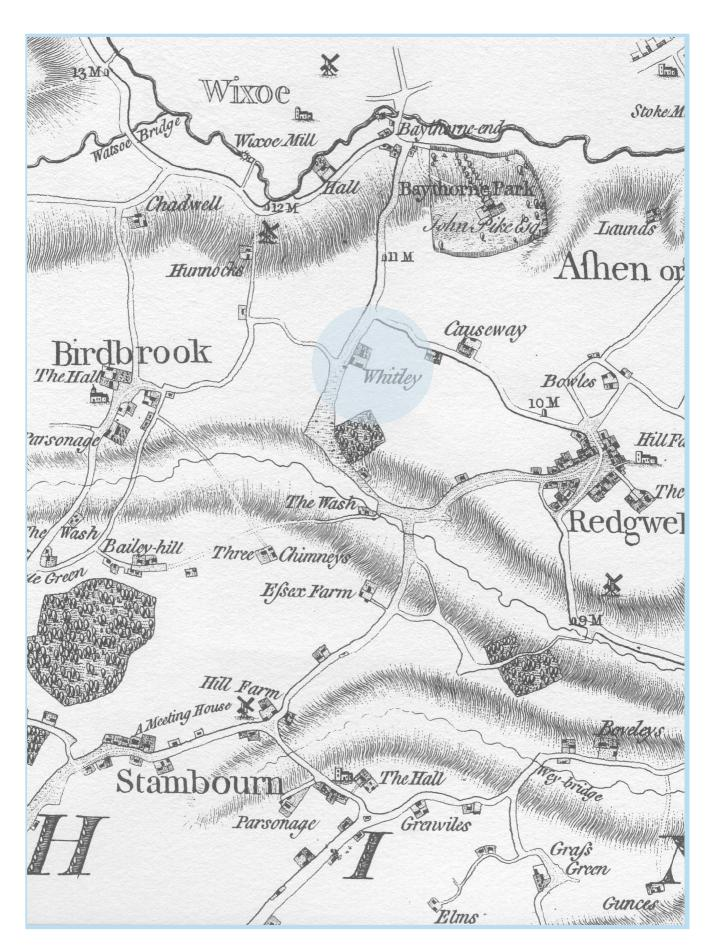

Whitley House, Four Ash Hill, Baythorne End, Birdbrook. Essex.



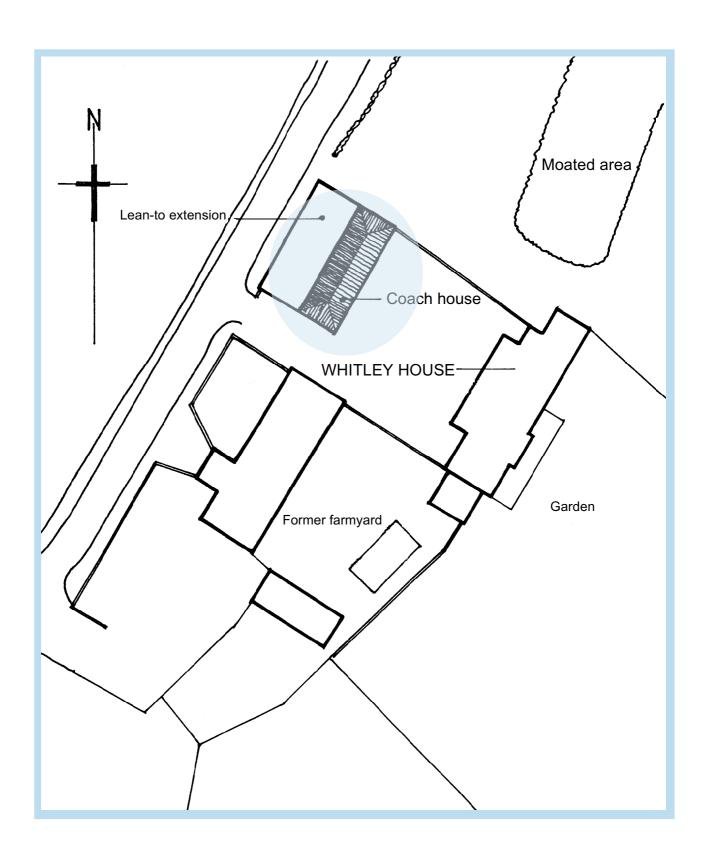
Extract from the Chapman & Andree map of Essex from 1777.

Whitley House, Four Ash Hill, Baythorne End, Birdbrook. Essex.



Enlarged extract from the Chapman & Andree map of Essex from 1777.

Whitley House, Four Ash Hill, Baythorne End, Birdbrook. Essex.



Extract from 1:500 site map by James Boutwood.