



# Plot ND6 Avon Street Temple Quay Bristol

Archaeological Watching Brief



for:

Cast Real Estate and Construction Consultancy

on behalf of Legal and General BTR Residential

CA Project: 6486

CA Report: 6486\_1

OASIS ID: cotswold2-510807

December 2022



# Plot ND6 Avon Street Temple Quay Bristol

Archaeological Watching Brief

CA Project: 6486 CA Report: 6486\_1 OASIS ID: cotswold2-510807

Document Control Grid							
Revision	Date	Author	Checked by	Status	Reasons for revision	Approved by	
А	1 December 2022	Noel Boothroyd	Monica Fombellida	Draft	П	Alex Thomson	

This report is confidential to the client. Cotswold Archaeology accepts no responsibility or liability to any third party to whom this report, or any part of it, is made known. Any such party relies upon this report entirely at their own risk. No part of this report may be reproduced by any means without permission.

Cirencester	Milton Keynes	Andover	Suffolk		
Building 11	Unit 8, The IO Centre	Stanley House	Unit 5, Plot 11		
Kemble Enterprise Park	Fingle Drive, Stonebridge	Walworth Road	Maitland Road		
Cirencester	Milton Keynes	Andover	Lion Barn Industrial Estate		
Gloucestershire	Buckinghamshire	Hampshire	Needham Market		
GL7 6BQ	MK13 0AT	SP10 5LH	Suffolk IP6 8NZ		
<b>t.</b> 01285 771 022	t. 01908 564 660	t. 01264 347 630	t. 01449 900 120		
e. enquiries@cotswoldarchaeology.co.uk					

### **CONTENTS**

LIST O	F ILLUSTRATIONS	1
SUMM	ARY	2
1.	INTRODUCTION	3
2.	ARCHAEOLOGICAL BACKGROUND	4
3.	AIMS AND OBJECTIVES	6
4.	METHODOLOGY	6
5.	RESULTS	6
6.	DISCUSSION	8
7.	CA PROJECT TEAM	8
8.	REFERENCES	8
APPEN	IDIX A: CONTEXT DESCRIPTIONS	10
APPEN	IDIX B: OASIS REPORT FORM	11

### **LIST OF ILLUSTRATIONS**

- Fig. 1 Site location plan (1:25,000)
- Fig. 2 The site, showing monitored groundworks, archaeological features and previous archaeological evaluation results (1:250)
- Fig. 3 The site, showing monitored groundworks, archaeological features and previous archaeological evaluation results over 1884 Ordnance Survey (1:250)
- Fig. 4 Trench 4: Photograph
- Fig. 5 Trench 6: Photograph
- Fig. 6 Trench 7: Photographs
- Fig. 7 Trench 7: Photographs

#### **SUMMARY**

Project name: Plot ND6

**Location:** Avon Street, Temple Quay, Bristol

**NGR**: 359694 172818

Type: Watching brief

Date: March 2018 and May 2019

**Planning reference:** Bristol City Council ref: 17/04673/F

OASIS ID: cotswold2-510571

Location of Archive: To be deposited with Bristol City Museums, Galleries and Archives

and the Archaeology Data Service (ADS)

Site Code: TQA 19

In March 2018 and May 2019, Cotswold Archaeology carried out an archaeological watching brief during groundworks at Plot ND6, Avon Street, Temple Quay, Bristol.

Wall foundations and a well of post-medieval date were encountered during the course of the monitored groundworks, which likely relate to structures depicted on historic 1884 OS mapping. The levels of truncation due to posterior demolition were observed towards the north-west of the site.

No artefactual material was recovered during the course of these works.

# 1. INTRODUCTION

- 1.1. In March 2018 and May 2019, Cotswold Archaeology (CA) carried out an archaeological watching brief at Plot ND6, Avon Street, Temple Quay, Bristol (centred at NGR: 359694 172818; Fig. 1). This watching brief was undertaken for Cast Real Estate and Construction Consultancy on behalf of Legal and General: BTR Residential.
- 1.2. Bristol City Council (BCC) has granted planning permission for the construction of a mixed-use building comprising residential and commercial units (BCC planning ref: 17/04673/F), conditional on the implementation of a programme of archaeological work in the form of a watching brief.
- 1.3. The scope of this watching brief was defined by Peter Insole, Principal Historic Environment Adviser, BCC. The watching brief was carried out in accordance with a Written Scheme of Investigation (WSI) prepared by CA (2019) and approved by Mr Insole.
- 1.4. The watching brief was also undertaken in line with Standard and guidance for an archaeological watching brief (ClfA 2014; updated October 2020), Management of Research Projects in the Historic Environment (MoRPHE) PPN 3: Archaeological Excavation (Historic England 2015) and Management of Research Projects in the Historic Environment: The MoRPHE Project Managers' Guide (Historic England 2015).

#### Plot ND6

- 1.5. Plot ND6 is located *c*. 1km to the south-east of Bristol city centre and measures *c*. 0.2ha in extent; it comprises a single, open plot of land, with an electricity sub-station located at the south-western corner of the plot. The plot is bounded to the west by Providence Place, to the south by Avon Street, to the east by New Kingsley Road and to the north by Old Bread Street. The surrounding area is relatively flat and lowlying, and historically comprised part of the River Avon floodplain. The ground level in the vicinity of the plot lies at approximately 9.5m AOD and is broadly flat.
- 1.6. The bedrock geology within the plot is mapped as sandstone of the Redcliffe Member, a sedimentary bedrock formed during the Triassic Period. The overlying superficial deposits are mapped as Tidal Flat Deposits, comprising superficial clays and silts formed during the Quaternary Period (BGS 2022).

# 2. ARCHAEOLOGICAL BACKGROUND

- 2.1. The plot has been the subject of a Desk-Based Assessment (DBA; CA 2016) and an archaeological trial trench evaluation (CA 2017). What follows is a brief summary of the results of these reports.
- 2.2. The land on which the plot is located comprised agricultural land throughout the medieval period, and it is thought that a number of market gardens were located here, with little evidence of development of any kind before the later medieval period (CA 2016).
- 2.3. The River Avon Navigation, which runs *c.* 70m to the south-west of the plot, has been utilised by ships since the medieval period. In 1808, the river was converted into the Floating Harbour, which increased its commercial capacity by stopping the tidal action of the river, thus allowing ships to stay afloat at all times. This encouraged the development of local industries, particularly those directly located on the riverside. Historically, the area became a centre for the production of glass, soap, sugar, malt and beer, and this is reflected in a large number of post-medieval and modern industrial sites (CA 2016).
- 2.4. The plot lies just off the 1673 James Millerd plan, which depicts the area surrounding the plot as largely undeveloped. The earliest available map to depict the plot is the 1742 Rocque Map of Bristol, which shows the plot as partly occupied by a brickyard which extended into the northernmost corner of the plot. Millerd's 1673 Plan of Bristol shows 'The Brick Kilns' to the south of the plot. This evidence all suggests that a widespread and intensive brickmaking industry existed in this part of Bristol during the late 17th to early 18th centuries, utilising alluvial clay extracted from the area, and potentially mixed with other clays and materials from elsewhere, brought in along the river to the south (CA 2017).
- 2.5. The 1773 Donne's Map of Bristol depicts built forms within the eastern half of the site and a glasswork to the south of Cheese Lane, now Avon Street (CA 2016).
- 2.6. Ashmead's 1828 Plan of Bristol shows buildings located in the northern half of the plot, and yards associated with probable terraced housing occupying much of the south of the plot (CA 2016).

- 2.7. On the Tithe Map of 1847, further buildings are depicted in the north of the plot, and some buildings now depicted in the south within the yard spaces. A central building had been constructed by the time of Ashmead's Map of 1855. Fewer buildings are depicted on Ashmead's 1874 Map of Bristol (CA 2016).
- 2.8. By First Edition Ordnance Survey (OS) map of 1884 (the buildings within the plot are labelled as 'Atlas Works'. The same building layout is depicted on Second Edition OS of 1900. Fewer buildings are depicted on 1951 OS, and the buildings are labelled as 'cooperage', suggesting that the plot was probably utilised for cask or barrel production, and therefore likely to have served the numerous malting houses in the vicinity (CA 2016).
- 2.9. 1980 aerial photographs of the plot indicate that the eastern range of buildings had been removed by this stage. The buildings to the south were removed by 1989, as not present in this year aerial photographs. The remaining buildings were demolished between 2005 and 2006 (Google Earth 2005 and 2006). In more recent years, the site has been used for car parking and hardstanding, and wooden railings which remain within the site related to this former use (CA 2016).
- 2.10. To the immediate west of Plot ND6, archaeological excavations at Plot 2, Glassfields, by Cotswold Archaeology (CA 2020) identified late 17th to early 18th-century clay extraction pits, possibly relating to brick making given the presence of a brickyard and brick kilns shown nearby on Millerd's 1673 plan. The excavations also revealed remains of buildings associated with the Bristol Distillery and 18th century residential properties, as well as a 19th-century clay tobacco-pipe manufactory on Old Bread Street (CA 2016).

### **Archaeological Evaluation**

- 2.11. During the evaluation of Plot ND6 (CA 2017) post-medieval clay extraction pits were identified within the western area of site and potentially related to brick manufacture. Post-medieval structural remains were also identified which may relate to 18th and 19th-century residential and industrial buildings shown on historic mapping. A significant degree of modern truncation was evident within the northern area of site, and modern made ground sealed the archaeological remains throughout.
- 2.12. Archaeological evaluation of Plot ND7 to the east of the site identified 2-3m of made ground, modern disturbance, garden soils and two truncated post-medieval features, including a well, cutting alluvial deposits (CA 2015).

# 3. AIMS AND OBJECTIVES

- 3.1. The general objectives of the watching brief were:
  - to monitor the development groundworks, and to identify, investigate and record any significant buried archaeological deposits/features thus revealed;
  - at the conclusion of the project, to produce an integrated project archive and a report setting out the watching brief results and the archaeological conclusions that can be drawn from the recorded data.
- 3.2. The specific objective of the watching brief was to investigate and record any remains associated with post-medieval activity within the plot, as per the results of the previous evaluation (CA 2017).

#### 4. METHODOLOGY

- 4.1. The watching brief comprised the archaeological observation of all intrusive groundworks associated with the proposed development, including the excavation of foundation and service trenches.
- 4.2. Archaeological features/deposits were investigated, planned and recorded in accordance with *CA Technical Manual 1: Fieldwork Recording Manual*.
- 4.3. No deposits were identified that required sampling.
- 4.4. CA will make arrangements with Bristol City Museums, Galleries and Archives for the deposition of the project archive Bristol City Museums, Galleries and Archives. The archives (museum and digital) will be prepared and deposited in accordance with Standard and guidance for the creation, compilation, transfer and deposition of archaeological archives (CIfA 2014; updated October 2020).
- 4.5. A summary of information from this project, as set out in Appendix B, will be entered onto the OASIS online database of archaeological projects in Britain.

## 5. RESULTS

- 5.1. This section provides an overview of the watching brief results. Detailed summaries of the recorded contexts are given in Appendix A.
- 5.2. The earliest deposit observed was alluvium 503/705, comprising light orange brown sandy clay, which was revealed at a depth of 1.6m below present ground level (bpgl)

in Trench 5 and 2.8m bpgl in Trench 7. The archaeological features, where present, were recorded cutting this alluvium. The alluvium and archaeological features were overlain by dark grey sandy silt and rubble made ground 502/702, averaging 1m in thickness, which was sealed in turn by up to 1.05m of modern crushed stone.

5.3. Structural remains were recorded in Trenches 5-7.

### Trench 5 (Figs 2, 3 and 4)

5.4. A broadly south-west/north-east aligned foundation wall 505 was observed within the south-west of Trench 5, measuring at least 1m in length and 0.6m in width, and built of limestone bounded with light grey mortar.

#### Trench 6 (Figs. 2, 3 and 5)

5.5. Toward the north-eastern corner of the site the cap of a possible well was uncovered. The cap was made of concrete with limestone inclusions, sealing a well shaft, which was not investigated further.

#### Trench 7 (Figs 2, 3, 6 and 7)

- 5.6. Two stone wall foundations and one brick wall were observed in Trench 7.
- 5.7. Construction cut 707 was observed at the north-eastern limit of the trench, cutting through alluvial deposit 705 on a roughly north-east/south-west alignment. It measured 0.5m in width and was filled by a dark brown orange sand clay backfill containing ash, mortar and gravel inclusions. This fill was covered by stone foundation wall 704, which was made of limestone and sandstone bounded with light grey ashy mortar and measured 0.5m in width and survived to a maximum hight of 0.6m.
- 5.8. Foundation wall 704 was perpendicularly abutted by brick foundation wall 703, which was made of orange bricks bounded by ashy mortar and was broadly north-west/south-east aligned. It survived to a maximum height of 1m, and to a maximum length of 1.55m.
- 5.9. North-west/south-east aligned construction cut 709 was recorded cutting alluvium 705 at the north-western limit of the trench. At the base of the cut two courses of sandstone foundation wall 708 was observed, being in turn covered by fill 710, a grey-red sandy clay with grey ashy mortar inclusions, and by structure 711, a single layer of orange bricks of unknown function.

# 6. DISCUSSION

- 6.1. The watching brief identified archaeological remains within the area of observed groundworks consisting of foundation walls and a well. Similar structures were recorded during the preceding archaeological evaluation (see above *Archaeological Background*). However, this central are of the site was subject to modern truncation. It was recorded by the preceding evaluation (CA 2017) that the modern truncation due to demolition of former buildings was particularly prevalent on the north-west of Trench 2 and that truncation may have also been extend towards the north-east.
- 6.2. Foundation Walls 703/704 align with foundation wall recorded by the preceding evaluation (Trench 2, wall 2008, CA 2017), that were probably associated with the 'Atlas Works' depicted in 1884 OS map.
- 6.3. Foundation wall 708/7011 may relate to the same internal structure identified by the Evaluation and interpreted as privies (CA 2017). However, due to the level of truncation this remain uncertain.
- 6.4. Foundation Wall 505 was recorded in the location of a backyard separation wall depicted in 1884 OS map (see Fig. 3) and therefore it may relate to this feature.
- 6.5. A well not depicted by historical cartography was encountered towards the northeastern corner of the site. Similar wells were encountered in plot ND7 towards the east of the site.

### 7. CA PROJECT TEAM

7.1. Fieldwork was undertaken by Noel Boothroyd and Peter Searle. This report was written by Noel Boothroyd. The report illustrations were prepared by Ryan Wilson. The project archive has been compiled by and prepared for deposition by Hazel O'Neill. The project was managed for CA by Richard Young.

## 8. REFERENCES

- BGS (British Geological Survey) 2022 BGS Geology Viewer <a href="https://www.bgs.ac.uk/map-viewers/bgs-geology-viewer/">https://www.bgs.ac.uk/map-viewers/bgs-geology-viewer/</a>, Accessed November 2022
- CA (Cotswold Archaeology) 2015 Plot ND7 Temple Quay, Avon Street, Bristol:

  Archaeological Evaluation. CA typescript report no. **15119**

- CA 2017 Plot ND6 Temple Quay, Bristol: Archaeological Evaluation. CA typescript report no. 17645
- CA 2018 Plot ND6 Temple Quay, Bristol: Written Scheme of Investigation
- D. Large & F. Round 1974 *Public Health in Mid-Victorian Bristol* Bristol Branch of the Historical Association, The University, Bristol

# **APPENDIX A: CONTEXT DESCRIPTIONS**

Area	Context No.	Туре	Fill off	Interpretation	Description	Length (m)	Width (m)	Depth/ thickness (m)
5	500	Layer		Made ground	Light brown crushed stone hardcore	>7.5	>7.5	0.3
5	501	Layer		Made ground	Red brown crushed stone hardcore	>7.5	>7.5	0.4
5	502	Layer		Made ground	Black sandy silt and rubble	>7.5	>7.5	0.9
5	503	Layer		Alluvium	Light green brown clay	>7.5	>7.5	1
5	504	Layer		Alluvium	Light grey brown clay	>7.5	>7.5	>0.4
5	505	Structure		Foundation Wall	Limestone wall bounded with light grey morter	>1	0.4	>0.5
7	700	Layer		Made ground	Light brown crushed stone hardcore	>12.5	>12.5	0.6
7	701	Layer		Made ground	Red brown crushed stone hardcore	>12.5	>12.5	0.8
7	702	Layer		Made ground	Black sandy silt and cbm inclusions	>12.5	>12.5	1.4
7	703	Structure		Foundation wall	Red brick wall aligned N/S	1.55		1
7	704	Structure	707	Foundation wall	SW/NE aligned limestone and sandstone with light grey ashy morter		0.5	0.6
7	705	Layer		Alluvium	Light orange brown, sand clay	>12.5	>12.5	>1.2
7	706	Fill	707	Backfill	Dark orange brown, sand clay with ash, mortar and gravel inclusions		0.5	0.9
7	707	Cut		Construction cut	With vertical sides and flat base		0.5	0.9
7	708	Structure	709	Foundation wall	NW/SE aligned, made of sandstone		0.5	0.9
7	709	Cut		Construction cut	NW/SE aligned, with steep sides and flat base		>1	0.9
7	710	Fill	709	Backfill	Dark orange brown, sand clay with ash, mortar and gravel inclusions		>1	0.9
7	711	Structure	711	Structure	A layer of two orange bricks		0.32	0.8

# **APPENDIX B: OASIS REPORT FORM**

In March 2018 and May 2019, Cotswold Archaeology carried out an archaeological watching brief during groundworks at Plot ND6, Avon Street, Temple Quay, Bristol  Short description  In March 2018 and May 2019, Cotswold Archaeology carried out an archaeological watching brief during groundworks at Plot ND6, Avon Street, Temple Quay, Bristol  Short description  In March 2018 and May 2019, Project date were encountered during the course of the monitored groundworks, which likely relate to structures depicted on historic 1884 OS mapping. The levels of truncation due to posterior demolition were observed towards the north-west of the site.  No artefactual material was recovered during the course of these works.  Project dates  March 2018 and May 2019 truncation due to posterior demolition were observed towards the north-west of the site.  No artefactual material was recovered during the course of these works.  Project dates  March 2018 and May 2019  Watching Brief  Field evaluation (CA 2017)  Desk-based assessment (CA 2016)  Future work  Project LOCATION  Site location  Avon Street, Temple Quay, Bristol  Study area (m²/ha)  O.2ha  Site co-ordinates  359694 172818  PROJECT CREATORS  Name of organisation  Cotswold Archaeology  Project brief originator  n/a  Project design (WSI) originator  Project design (WSI) originator  Project Manager  Richard Young  Project Supervisor  MONUMENT TYPE  Intended final location of	PROJECT DETAILS					
In March 2018 and May 2019, Cotswold Archaeology carried out an archaeological watching brief during groundworks at Plot ND6, Avon Street, Temple Quay, Bristol.  Wall foundations and a well of post-medieval date were encountered during the course of the monitored groundworks, which likely relate to structures depicted on historic 1884 OS mapping. The levels of truncation due to posterior demolition were observed towards the north-west of the site.  No artefactual material was recovered during the course of these works.  Project dates  Project type  Watching Brief  Field evaluation (CA 2017)  Desk-based assessment (CA 2016)  Future work  Unknown  PROJECT LOCATION  Site location  Avon Street, Temple Quay, Bristol  Study area (m²/ha)  Jo.2ha  Site co-ordinates  359694 172818  PROJECT CREATORS  Name of organisation  Cotswold Archaeology  Project brief originator  Project design (WSI) originator  Project design (WSI) originator  Project Supervisor  Noel Boothroyd and Peter Searle  MONUMENT TYPE  none  SIGNIFICANT FINDS  PROJECT ARCHIVES  Bristol City Museums, Galleries and Archives  Bristol City Museums, Galleries and Archives  Digital	Project name	ple Quay, Bristol				
Project type Previous work Previous work Previous work Field evaluation (CA 2017) Desk-based assessment (CA 2016)  Future work PROJECT LOCATION Site location Avon Street, Temple Quay, Bristol Study area (m²/ha) Site co-ordinates 359694 172818 PROJECT CREATORS Name of organisation Project brief originator Project design (WSI) originator Project Manager Project Supervisor MONUMENT TYPE SIGNIFICANT FINDS PROJECT ARCHIVES Paper  Bristol City Museums, Galleries and Archives Digital  Watching Brief Field evaluation (CA 2017) Desk-based assessment (CA 2016)  Avon Street, Temple Quay, Bristol  Cotswold Archaeology Project Guay, Bristol  Cotswold Archaeology Project design (WSI) originator Noel Boothroyd and Peter Searle MONUMENT TYPE Intended final location of archive Bristol City Museums, Galleries and Archives Digital maps, digital photos	In March 2018 and May 2019, Cotswold Archaeology carried an archaeological watching brief during groundworks at Plot NI Avon Street, Temple Quay, Bristol.  Wall foundations and a well of post-medieval date we encountered during the course of the monitored groundwork which likely relate to structures depicted on historic 1884 mapping. The levels of truncation due to posterior demolition we observed towards the north-west of the site.  No artefactual material was recovered during the course of the					
Previous work  Field evaluation (CA 2017) Desk-based assessment (CA 2016)  Future work  PROJECT LOCATION  Site location  Avon Street, Temple Quay, Bristol  Study area (m²/ha) Site co-ordinates  PROJECT CREATORS  Name of organisation  Project brief originator  Project design (WSI) originator  Project Manager  Project Supervisor  MONUMENT TYPE  SIGNIFICANT FINDS  PROJECT ARCHIVES  Paper  Digital  Field evaluation (CA 2017) Desk-based assessment (CA 2016)  Location  Avon Street, Temple Quay, Bristol  Stody Prizet, Temple Quay, Bristol  Stody Prizet, Temple Quay, Bristol  Stody Project Archives  No.eha  Cotswold Archaeology  Project design (WSI) originator  Project Manager  Richard Young  Richard Young  Project Supervisor  Noel Boothroyd and Peter Searle  None  Content  Content  Content  Context sheets, trench sheets, photographic registers  Digital maps, digital photos	Project dates	March 2018 and May 2019				
Previous work  Field evaluation (CA 2017) Desk-based assessment (CA 2016)  Future work  PROJECT LOCATION  Site location  Avon Street, Temple Quay, Bristol  Study area (m²/ha) Site co-ordinates  PROJECT CREATORS  Name of organisation  Project brief originator  Project design (WSI) originator  Project Manager  Project Supervisor  MONUMENT TYPE  SIGNIFICANT FINDS  PROJECT ARCHIVES  Paper  Digital  Field evaluation (CA 2017) Desk-based assessment (CA 2016)  Location  Avon Street, Temple Quay, Bristol  Stody Prizet, Temple Quay, Bristol  Stody Prizet, Temple Quay, Bristol  Stody Project Archives  No.eha  Cotswold Archaeology  Project design (WSI) originator  Project Manager  Richard Young  Richard Young  Project Supervisor  Noel Boothroyd and Peter Searle  None  Content  Content  Content  Context sheets, trench sheets, photographic registers  Digital maps, digital photos	Project type	Watching Brief				
PROJECT LOCATION  Site location Avon Street, Temple Quay, Bristol  Study area (m²/ha) 0.2ha  Site co-ordinates 359694 172818  PROJECT CREATORS  Name of organisation Cotswold Archaeology Project brief originator n/a  Project design (WSI) originator Cotswold Archaeology Project Manager Richard Young Project Supervisor Noel Boothroyd and Peter Searle  MONUMENT TYPE none  SIGNIFICANT FINDS none  PROJECT ARCHIVES Intended final location of archive Context sheets, trench sheets, photographic registers  Digital Bristol City Museums, Galleries and Archives Digital maps, digital photos	Previous work	Field evaluation (CA 2017)	Field evaluation (CA 2017)			
Site location Avon Street, Temple Quay, Bristol  Study area (m²/ha) 0.2ha  Site co-ordinates 359694 172818  PROJECT CREATORS  Name of organisation Cotswold Archaeology  Project brief originator n/a  Project design (WSI) originator Cotswold Archaeology  Project Manager Richard Young  Project Supervisor Noel Boothroyd and Peter Searle  MONUMENT TYPE none  SIGNIFICANT FINDS none  PROJECT ARCHIVES Intended final location of archive Signification of archive Context sheets, trench sheets, photographic registers  Digital Bristol City Museums, Galleries and Archives Digital maps, digital photos	Future work	Unknown	Unknown			
Study area (m²/ha)  Site co-ordinates  PROJECT CREATORS  Name of organisation  Project brief originator  Project design (WSI) originator  Project Manager  Project Supervisor  MONUMENT TYPE  SIGNIFICANT FINDS  PROJECT ARCHIVES  Paper  Bristol City Museums, Galleries and Archives  Bristol City Museums, Galleries and Archives  Digital  Octswold Archaeology  Cotswold Archaeology  Richard Young  Noel Boothroyd and Peter Searle  None  Content  Content  Content  Context sheets, trench sheets, photographic registers  Digital Bristol City Museums, Galleries and Archives  Digital photos	PROJECT LOCATION					
Site co-ordinates  PROJECT CREATORS  Name of organisation  Project brief originator  Project design (WSI) originator  Project Manager  Project Supervisor  MONUMENT TYPE  SIGNIFICANT FINDS  PROJECT ARCHIVES  Paper  Digital  Site co-ordinates  359694 172818  Cotswold Archaeology  Rothard Young  Richard Young  Noel Boothroyd and Peter Searle  none  SIGNIFICANT FINDS  Intended final location of archive  Bristol City Museums, Galleries and Archives  Digital Digital Digital Digital Digital Digital Photos	Site location	Avon Street, Temple Quay,	Avon Street, Temple Quay, Bristol			
PROJECT CREATORS  Name of organisation  Project brief originator  Project design (WSI) originator  Project Manager  Project Supervisor  MONUMENT TYPE  SIGNIFICANT FINDS  PROJECT ARCHIVES  Paper  Bristol City Museums, Galleries and Archives  Bristol City Museums, Galleries and Archives  Digital  Cotswold Archaeology  Richard Young  Richard Young  Noel Boothroyd and Peter Searle  None  Content  Content  Context sheets, trench sheets, photographic registers  Digital Digital Digital photos	Study area (m²/ha)	0.2ha	0.2ha			
Name of organisation Project brief originator Project design (WSI) originator Project Manager Project Manager Project Supervisor MONUMENT TYPE SIGNIFICANT FINDS PROJECT ARCHIVES Paper  Bristol City Museums, Galleries and Archives Digital  Cotswold Archaeology Richard Young Noel Boothroyd and Peter Searle Noel Boothroyd and Peter Searle None Content Content Digital  Digital  Digital  Context sheets, trench sheets, photographic registers Digital Digital  Digital	Site co-ordinates	359694 172818	359694 172818			
Project brief originator	PROJECT CREATORS					
Project design (WSI) originator  Project Manager  Project Supervisor  Richard Young  Project Supervisor  Noel Boothroyd and Peter Searle  MONUMENT TYPE  SIGNIFICANT FINDS  PROJECT ARCHIVES  Paper  Bristol City Museums, Galleries and Archives  Bristol City Museums, Galleries and Archives  Digital  Context sheets, trench sheets, photographic registers  Digital Digital Digital Digital photos	Name of organisation	Cotswold Archaeology	Cotswold Archaeology			
Project Manager Richard Young Project Supervisor Noel Boothroyd and Peter Searle  MONUMENT TYPE none  SIGNIFICANT FINDS none  PROJECT ARCHIVES Intended final location of archive Content  Paper Bristol City Museums, Galleries and Archives Digital Bristol City Museums, Galleries and Archives Digital Dig	Project brief originator	n/a				
Project Supervisor  MONUMENT TYPE  SIGNIFICANT FINDS  PROJECT ARCHIVES  Paper  Bristol City Museums, Galleries and Archives  Bristol City Museums, Galleries and Archives  Digital  Noel Boothroyd and Peter Searle  none  Content  Content  Content  Context sheets, trench sheets, photographic registers  Digital Bristol City Museums, Galleries and Archives  Digital photos	Project design (WSI) originator					
MONUMENT TYPE       none         SIGNIFICANT FINDS       none         PROJECT ARCHIVES       Intended final location of archive       Content         Paper       Bristol City Museums, Galleries and Archives       Context sheets, trench sheets, photographic registers         Digital       Bristol City Museums, Galleries and Archives       Digital maps, digital photos	Project Manager					
PROJECT ARCHIVES         Intended final location of archive         Content           Paper         Bristol City Museums, Galleries and Archives         Context sheets, trench sheets, photographic registers           Digital         Bristol City Museums, Galleries and Archives         Digital maps, digital photos		Noel Boothroyd and Peter S	earle			
PROJECT ARCHIVES  Intended final location of archive  Bristol City Museums, Galleries and Archives  Digital  Context sheets, trench sheets, photographic registers  Bristol City Museums, Galleries and Archives  Digital maps, digital photos	MONUMENT TYPE	none	none			
Paper Bristol City Museums, Galleries and Archives Context sheets, trench sheets, photographic registers  Bristol City Museums, Galleries and Archives Digital maps, digital photos	SIGNIFICANT FINDS	none	none			
Digital  Galleries and Archives photographic registers  Bristol City Museums, Galleries and Archives  Digital maps, digital photos	PROJECT ARCHIVES		Content			
Galleries and Archives Digital maps, digital photos	Paper	Galleries and Archives				
BIBLIOGRAPHY	Digital		Digital maps, digital photos			
	BIBLIOGRAPHY	·				

CA (Cotswold Archaeology) 2022 *Plot ND6 Avon Street, Temple Quay, Bristol: Archaeological Watching Brief* CA typescript report **6486\_1** 



#### Andover Office

Stanley House Walworth Road Andover Hampshire SP10 5LH

t: 01264 347630

#### Cirencester Office

Building 11 Cotswold Business Park Cirencester Gloucestershire GL7 6BQ

t: 01285 771022

# **Milton Keynes Office**

Unit 8 - The IO Centre Fingle Drive, Stonebridge Milton Keynes Buckinghamshire MK13 0AT

t: 01908 564660

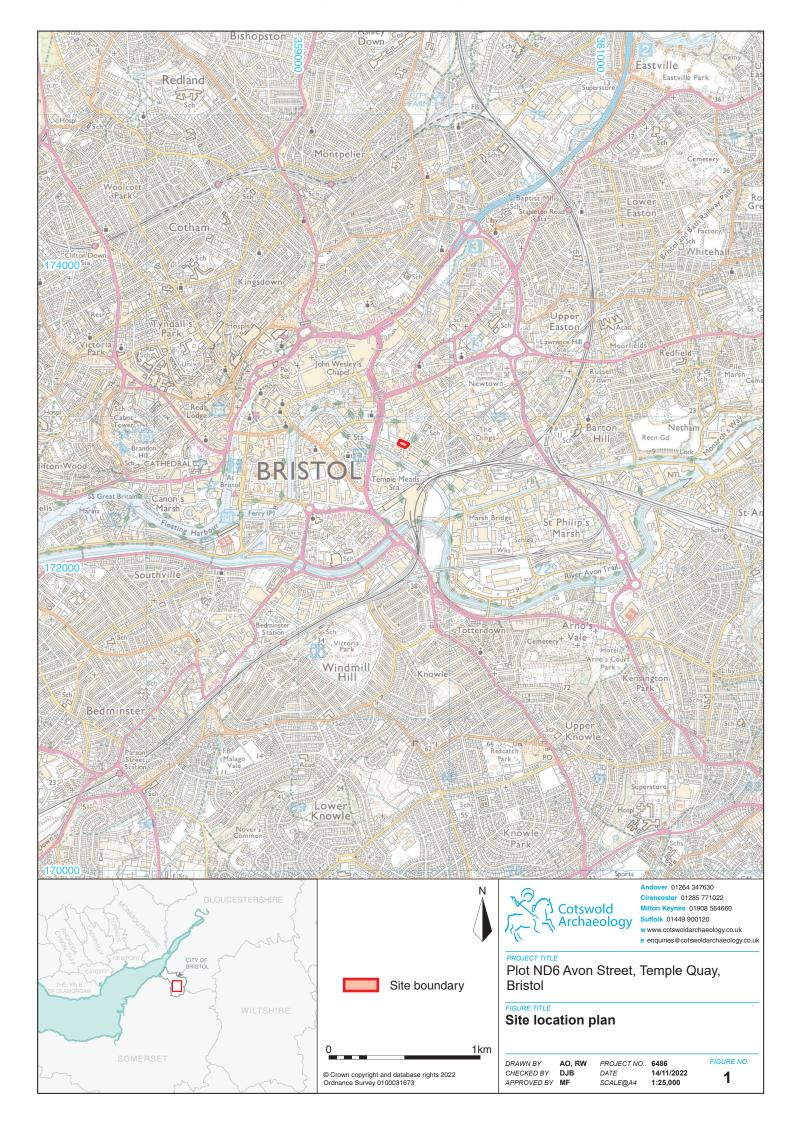
# **Suffolk Office**

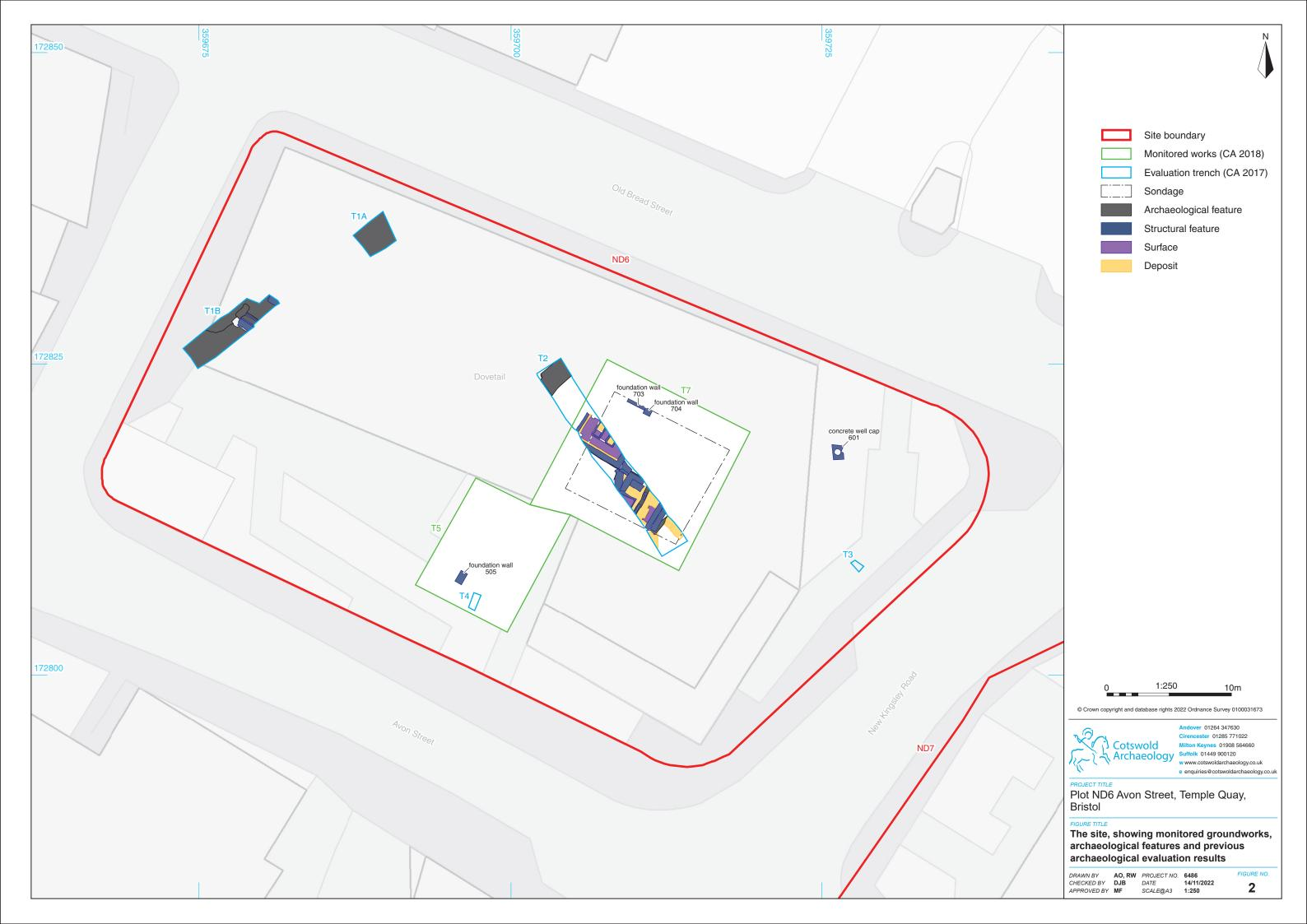
Unit 5, Plot 11, Maitland Road Lion Barn Industrial Estate Needham Market Suffolk IP6 8NZ

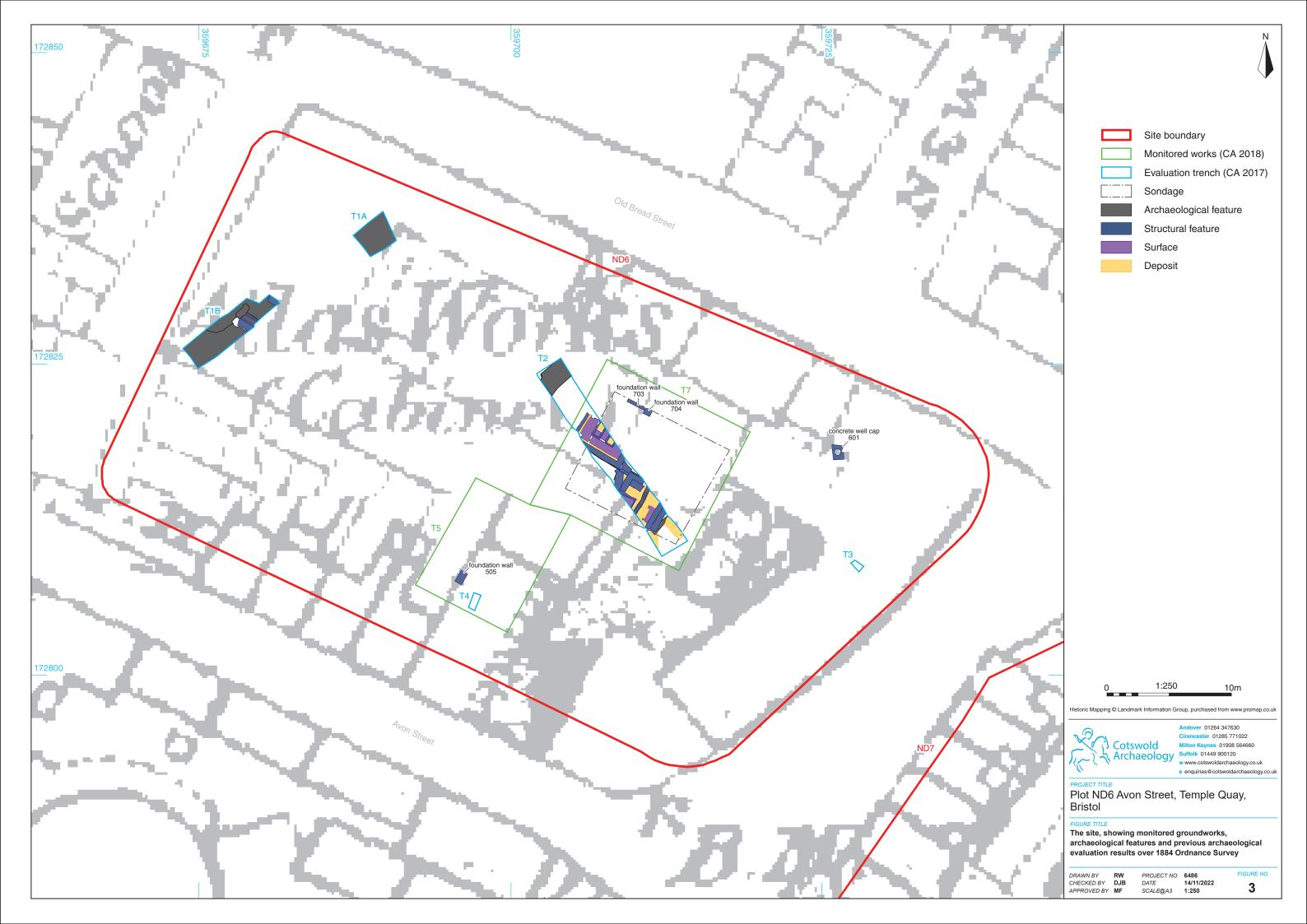
t: 01449 900120













Trench 5, foundation wall 505, looking west (0.5m scale)



Andover 01264 347630 Cirencester 01285 771022 Milton Keynes 01908 564660 Suffolk 01449 900120

w www.cotswoldarchaeology.co.uk
e enquiries@cotswoldarchaeology.co.uk

Plot ND6 Avon Street, Temple Quay, Bristol

FIGURE TITLE
Trench 5: photograph

DRAWN BY RW
CHECKED BY DJB
APPROVED BY MF

PROJECT NO. 6486

DATE 14/11/2022

SCALE@A4 NA

FIGURE NO.





Concrete well cap 601, looking south (0.4m scale)



Andover 01264 347630 Cirencester 01285 771022 Milton Keynes 01908 564660 Suffolk 01449 900120

w www.cotswoldarchaeology.co.uk
e enquiries@cotswoldarchaeology.co.uk

PROJECT TITLE
Plot ND6 Avon Street, Temple Quay,
Bristol

FIGURE TITLE
Trench 6: photograph

DRAWN BY RW
CHECKED BY DJB
APPROVED BY MF

PROJECT NO. 6486

DATE 14/11/2022

SCALE@A4 NA

FIGURE NO.

5



Trench 7, looking north-east (0.5m scale)



Brick foundation wall 703, foundation cut 707 and stone wall 704, looking north-east (0.5m scale)



Andover 01264 347630 Cirencester 01285 771022 Milton Keynes 01908 564660 Suffolk 01449 900120

w www.cotswoldarchaeology.co.uk
e enquiries@cotswoldarchaeology.co.uk

Plot ND6 Avon Street, Temple Quay, Bristol

FIGURE TITLE

Trench 7: photographs

DRAWN BY RW
CHECKED BY DJB
APPROVED BY MF

 PROJECT NO.
 6486

 DATE
 14/11/2022

 SCALE@A4
 NA

FIGURE NO.



Trench 7, looking south-west (0.5m scale)



Foundation wall 708, looking south-west (0.5m scale)



PROJECT TITLE
Plot ND6 Avon Street, Temple Quay,
Bristol

FIGURE TITLE
Trench 7: photographs

DRAWN BY RW
CHECKED BY DJB
APPROVED BY MF

PROJECT NO. 6486

DATE 14/11/2022

SCALE@A3 NA

7