Reproduced from Ordnance Survey's 1:25 000 map of 1998 with the permission of the controller of Her Majesty's Stationery Office. Crown Copyright reserved. Licence No: AL 50125A Licencee: Stratascan Ltd. Vineyard House Upper Hook Road Upton Upon Severn WR8 0SA

72

71

70

69

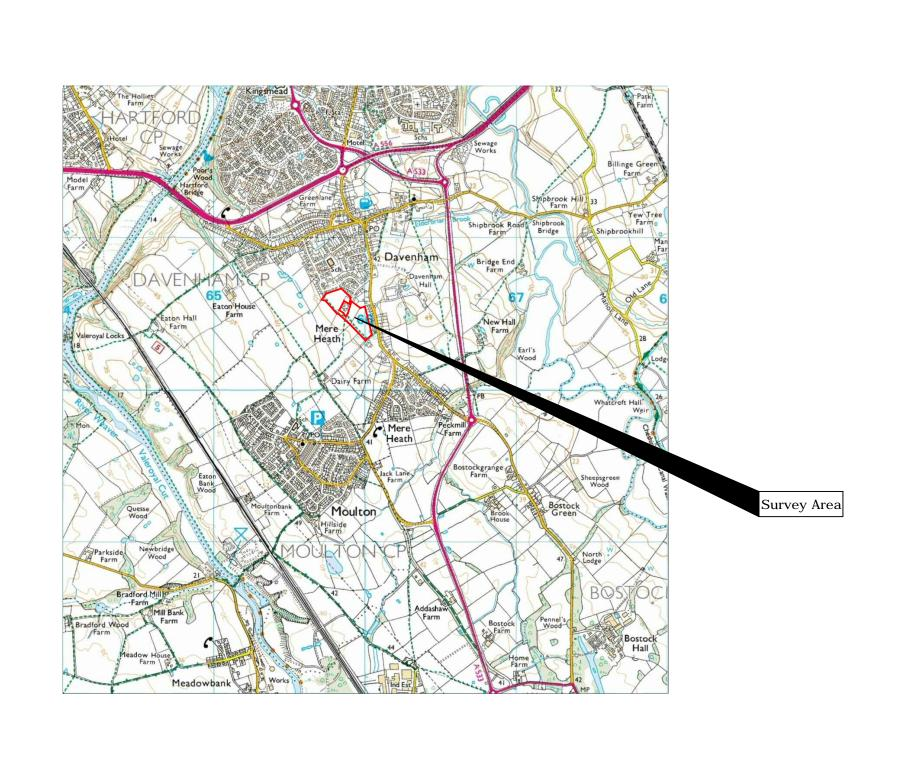
68

64

65


66

OS 100km square = SJ

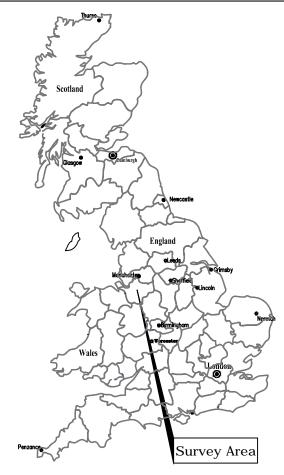


67

68



© Stratascan Ltd - ----



Site centred on NGR

SJ 659 704

Client

RICHBOROUGH ESTATES LTD.

Project Title

Job No. 6979 LAND OFF FOUNTAIN LANE, DAVENHAM, CHESHIRE

Subject

LOCATION PLAN OF SURVEY AREA



AND ENGINEERING

VINEYARD HOUSE

T: 01684 592266 UPTON UPON SEVERN E: info@stratascan.co.uk www.stratascan.co.uk





GROUP MEMBER ISO 9001 certified



S on d	U KAS O RAMIY MANAGEMENT	ISO 14001 certified	U K I
	078		071

· · · · · · · · · · · · · · · · · · ·				
Scale 1:25000	0m 500	1000m		
Plot	Checked by	Issue No.		
A3	PPB	01		
Survey date	Drawn by	Figure No.		
JUN 14	OJP	01		

