

Ferneylea Riding Arena, Ferneylea, Oldhamstocks, East Lothian.

Archaeological Watching Brief Report No. 1680

CFA ARCHAEOLOGY LTD

The Old Engine House Eskmills Business Park Musselburgh East Lothian EH21 7PQ

Tel: 0131 273 4380 Fax: 0131 273 4381 email: info@cfa-archaeology.co.uk web: www.cfa-archaeology.co.uk

Author	Ian Suddaby MA FSA Scot MIfA
Illustrator	Shelly Werner BA MPhil PhD FSA Scot
Editor	Bruce Glendinning BSc PgDip MIfA
Commissioned by	Alison van Dijk
Date issued	October 2009
Version	0
OASIS Reference	cfaarcha1-64568
Planning Application No	09/00015/FUL
Grid Ref	NT 749 700

This document has been prepared in accordance with CFA Archaeology Ltd standard operating procedures.

Ferneylea Riding Arena, Ferneylea, Oldhamstocks, East Lothian.

Archaeological Watching Brief
Report No. 1680

CONTENTS

1.	Introduction	3
2.	Working Methods	3
3.	Archaeological Results	4
4.	Conclusion	5
Appendi	ces	
1.	Context Register	6
2.	Photographic Register	6
3.	Discovery and Excavation in Scotland Entry	7
Illustrati	ons (bound at rear)	
Fig. 1 Fig 2 Fig 3	The location of the riding arena at Ferneylea General Shot General Shot of Trench	

1. INTRODUCTION

1.1 General

- 1.1.1 This report presents the results of an archaeological watching brief undertaken by CFA Archaeology Ltd (CFA) in September 2009 during groundbreaking works prior to the erection of a riding arena at Ferneylea House, Oldhamstocks (NGR: NT 749 700 centre, Fig. 1). The work was commissioned by Alison van Dijk following the granting of planning permission (09/00015/FUL).
- 1.1.2 A Written Scheme of Investigation (WSI) for the project was produced by CFA and approved by the East Lothian Council Archaeology Service.

1.2 Background

1.2.1 The applicant plans to erect a riding arena to the north of Ferneylea House, Oldhamstocks. Previously planned for the area to the east of the house, the development was moved to the north to avoid a cropmark enclosure (NMRS No. NT76NW 11).

1.3 Objectives

- 1.3.1 The aim of the watching brief was:
 - To monitor the groundbreaking work and record in detail any archaeological remains encountered and to provide a full archive of such remains for future reference.

2. WORKING METHODS

2.1 General

- 2.1.1 CFA Archaeology Ltd follows the Institute for Archaeologists' (IfA) Code of Conduct, Standards and Guidance for Archaeological Fieldwork.
- 2.1.2 All groundbreaking works were carried out using a tracked excavator equipped with a flat-bladed ditching bucket under constant archaeological supervision.

3. ARCHAEOLOGICAL RESULTS

3.1 General

3.1.1 Numbers in bold and parentheses refer to contexts, a full list of which is contained in Appendix 1.

3.2 Results

- 3.2.1 The riding arena (Fig 1) was located on gently sloping ground which required the south-western portion the arena to be terraced into the slope and the remaining area to be built up with the excavated material from upslope. Topsoil across the area was light reddish brown silty sand (001) which varied in depth from 0.5m in the south to 0.25m at the northern edge of the arena.
- 3.2.2 The removal of topsoil revealed field drains of two different construction types. Stone filled drains (003) were aligned SSE-NNW they were 0.3m wide by 0.4m deep and were spaced 4.3m apart. Drains containing one-piece clay pipes with flat bases (004) were aligned ENE-WSW. These were 0.25m wide by 0.55m deep and were spaced 8.9m apart.

4. **CONCLUSIONS**

- 4.1 An archaeological watching brief was successfully carried out during groundbreaking works associated with the erection of a riding arena at Ferneylea Farm, Oldhamstocks.
- 4.2 No archaeological features other than field drains were recorded during this programme of work. No finds were recovered.
- 4.3 The project archive, comprising all CFA record sheets, maps and reports, will be deposited with the National Monuments Record of Scotland (NMRS) and copies of reports will be lodged with NMRS and the East Lothian Council Sites and Monuments Record.
- 4.4 A summary statement of the results of this watching brief will be submitted for publication in *Discovery and Excavation in Scotland* and a draft of this entry is included as Appendix 3.
- 4.5 A summary statement of the results of this archaeological work will be submitted for inclusion on the OASIS website.

APPENDIX 1: Context List

Context No.	Description
001	Topsoil. Reddish-brown silty sand
002	Natural subsoil. Creamy-pink or creamy-orange sandy till with inclusions of small stones
003	Stone filled field drains
004	Clay pipe field drains

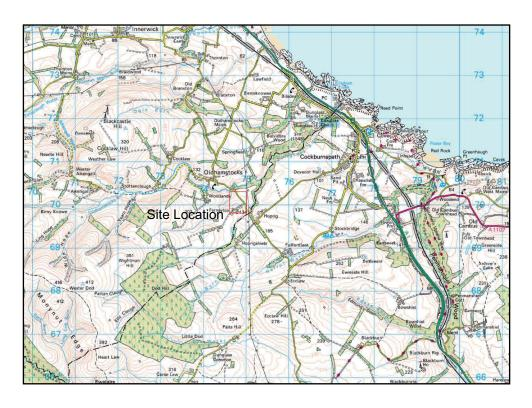
APPENDIX 2: Photographic Register

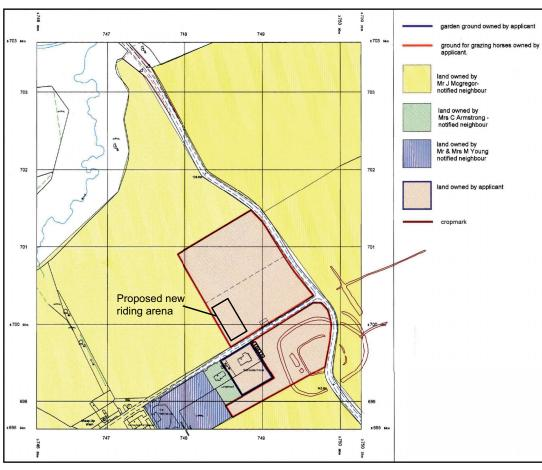
Shot	Description	From	Conditions
1-3	Site panorama pre-ex	NE	Overcast
4-5	Working shots	SE	Bright
6	Field drain running left to right but almost invisible due to upper fill being of almost clean subsoil	NE	Overcast
7	Working shot	SE	Overcast
8	Geological feature	SE	bright
9-13	Geological feature	SW	Bright
14-15	As 9-13. Sondage removed to show creamy deposit running under natural subsoil.	W	Overcast
16-17	Intersection of the two field drain systems. Plan view.	W	Overcast
18-19	General site views post-excavation	W	Overcast

APPENDIX 4: Discovery and Excavation in Scotland Entry

LOCAL AUTHORITY:	East Lothian				
PROJECT TITLE/SITE NAME:	Ferneylea Riding Arena, Ferneylea, Oldhamstocks				
PROJECT CODE:	FERL				
PARISH:	Oldhamstocks				
NAME OF CONTRIBUTOR:	Ian Suddaby				
NAME OF ORGANISATION:	CFA Archaeology Ltd				
TYPE(S) OF PROJECT:	Archaeological Watching Brief				
NMRS NO(S):	None				
SITE/MONUMENT TYPE(S):	None				
SIGNIFICANT FINDS:	None				
NGR (2 letters, 10 figures)	NT 74855 69990				
START DATE (this season)	18 September 2009				
END DATE (this season)	18 September 2009				
PREVIOUS WORK (incl. DES ref.)	None				
MAIN (NARRATIVE) DESCRIPTION: (May include information from other fields)	A watching brief was undertaken during the groundbreaking work whice took place prior to the erection of a riding arena at Ferneylea Farn Oldhamstocks. Other then field drains, no features were recorded.				
PROPOSED FUTURE WORK:	None				
CAPTION(S) FOR ILLUSTRS:	N/A				
SPONSOR OR FUNDING BODY:	Alison van Dijk				
ADDRESS OF MAIN CONTRIBUTOR:	The Old Engine House, Eskmills Park, Musselburgh, EH21 7PQ				
EMAIL ADDRESS:	cfa@cfa-archaeology.co.uk				
ARCHIVE LOCATION (intended/deposited)	National Monuments Record of Scotland / East Lothian SMR				







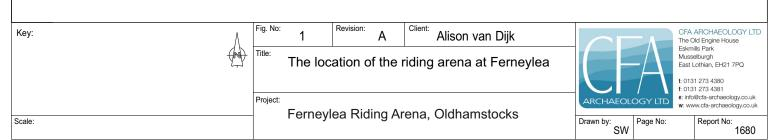






Fig. 2 - General shot



Fig. 3 - General shot of trench

Key:	Fig. No:	2-3	Revision:	Α	Alison van Dijk		The C	ARCHAEOLOGY LTD Old Engine House	
	Title:						Muss	Eskmills Park Musselburgh East Lothian, EH21 7PQ	
						f: 013	31 273 4380 31 273 4381		
	Ferneylea Riding Arena, Oldhamstocks					ARCHAEOLOGY LTD e: info@cfa-archaeology.co.uk w: www.cfa-archaeology.co.uk			
Scale:						Drawn by:	Page No:	Report No: 1680	