# Archaeological trial-trenching evaluation: New Hall School, The Avenue, Boreham, Essex

July 2015



# report prepared by Ben Holloway

# on behalf of New Hall School

Planning reference: 14/01846/FUL CAT project ref.: 15/04i HER project code: BONH15 NGR: TL 7386 0958 Chelmsford Museum accession code: pending OASIS: colchest3-214033



**Colchester Archaeological Trust** Roman Circus House, Roman Circus Walk, Colchester, Essex CO2 7GZ

tel.: 01206 501785

email: archaeologists@catuk.org

CAT Report 851 July 2015

#### 1 Summary

The site is an easement for a new access road across arable land south of New Hall School and north west of the A12 Boreham Interchange.

Four 15m-long trenches positioned within the easement revealed no archaeological features or finds. There was no evidence for the continuation of the prehistoric landscape excavated to the south of the Interchange (and 600m south of this site) in 1993.

#### 2 Introduction (Fig 1)

This is the report on the archaeological trial-trenching evaluation commissioned by Nigel Floyd on behalf of New Hall School Trust, and carried out by the Colchester Archaeological Trust (CAT) on 1st July 2015. Although the school address is 'The Avenue', the new road line will link Generals Lane with White Hart Lane.

At the time of the evaluation, the site was an arable field, an 'L-shaped' easement 500m in length, centred at NGR TL 7386 0958. Proposed work is the construction of a new access road to the school.

ECC Place Services (ECCPS) was consulted by Chelmsford City Council in November 2014 (14/01846/FUL). In response to consultation, ECCPS made the following recommendation to the LPA in line with advice given in *National Planning Policy Framework* (DCLG 2012):

" L2 Implementation of Archaeological Fieldwork Programme No development including any site clearance or groundworks of any kind shall take place within the site until the applicant or their agents; the owner of the site or successors in title has secured the implementation of a programme of archaeological work from an accredited archaeological contractor in accordance with a written scheme of investigation which has been submitted to and approved in writing by the local planning authority. The development shall be carried out in a manner that accommodates the approved

A brief detailing the required archaeological work (an evaluation by trial-trenching) was written by Place Services officer Alison Bennett (ECC 2015).

All archaeological work was carried out in accordance with a Written Scheme of Investigation (WSI) produced by CAT in response to the Place Services brief and agreed with the Place Services officer (CAT 2015).

In addition to the WSI, all fieldwork and reporting was done in accordance with the Chartered Institute for Archaeology's *Standard and guidance for archaeological field evaluation* (CIfA 2014a) and *Standard and guidance for the collection, documentation, conservation and research of archaeological materials* (CIfA 2014b). The guidance contained in *Standards for field archaeology in the East of England* (EAA 14) and *Research and archaeology revisited: A revised framework for the East of England*, East Anglian Archaeological Occasional Papers 24 (EAA 24) was also followed.

# 3 Archaeological background

programme of archaeological work."

The following archaeological background utilises the Essex Historic Environment Record (EHER) held at Essex County Council, County Hall, Chelmsford.

The proposed development lies in an area which contains known archaeological remains. To the north and west are cropmarks of undated and prehistoric enclosures and other features (EHER 5763, 5796). The Boreham to Springfield Link Main crossed this area just to the north of the proposed access road, and revealed three undated ditches. Along the line of this link main Early Neolithic and Late Neolithic/Bronze Age worked flints were found (EHER 47632). To the west and south-west of the school, recent excavations prior to the Countryside Zest development have revealed archaeological features contemporary with New Hall, and remains of Iron Age settlement (EHER 47635).

## 4 Aim

The aim of the evaluation was to record and establish the character, extent, date, significance and condition of any remains and deposits likely to be disturbed by the proposed works.

#### 5 Results of the evaluation (Figs 1-2)

This section gives an archaeological summary of the evaluation trenches (T1-4), with context and finds dating information.

The evaluation trenches (T1-4) were excavated under archaeological supervision using a tracked excavator. The removal of modern ploughsoil (L1) revealed natural clean yellow/grey clay (L2).

No archaeological features or deposits were revealed, nor were there any finds. Some minor modern disturbance in the form of plough-scarring was visible across the site. Modern plastic and brick in ploughsoil L1 was not retained.

#### 6 Finds

Fragments of modern brick and plastic fragments were seen in the ploughsoil and compressed into L2 by the action of ploughing. None were collected.

#### 7 Discussion

No archeological features or finds were revealed by this evaluation. The excavated sequence of ploughsoil over natural clay is consistent with long term agricultural use of this land. There was no evidence of prehistoric activity of the type excavated 600m to the south on the Boreham Interchange site in 1993.

#### 8 Acknowledgements

CAT thanks New Hall School Trust for commissioning and funding the work. The project was managed by B Holloway, and fieldwork was carried out by BH and Emma Holloway. Site plans are by Mark Baister, and sections by EH. The project was monitored for ECC Place Services by Alison Bennett.

## 9 References

Note: all CAT reports, except for DBAs, are available online in PDF format at <a href="http://cat.essex.ac.uk">http://cat.essex.ac.uk</a>

CAT	2015	Written Scheme of Investigation for an archaeologicak evaluation and excavation at New Hall School, The Avenuem Boreham, Essex.
ClfA	2014a	Standard and guidance for archaeological field evaluation
ClfA	2014b	Standard and guidance for the collection, documentation, conservation and research of archaeological materials
DCLG	2012	<i>National Planning Policy Framework</i> (Dept of Communities and Local Government).
EAA <b>14</b>	2003	Standards for field archaeology in the East of England, <i>East Anglian Archaeology, Occasional Papers</i> , <b>14</b> , ed by D Gurney
EAA <b>24</b>	2011	Research and archaeology revisited: A revised framework for the East of England, East Anglian Archaeology Occasional Papers <b>24</b> , by Maria Medlycott
ECC	2015	Brief for archaeological trial-trenching and excavation at New Hall School, The Avenue, Boreham.

## 10 Abbreviations and glossary

Bronze Age	period from <i>circa</i> 2,500 - 700 BC
CAT	Colchester Archaeological Trust
ClfA	Chartered Institute for Archaeologists
context	specific location of finds on an archaeological site
feature (F)	an identifiable thing like a pit, a wall, a drain: can contain 'contexts'
Iron Age	period from <i>circa</i> 700 BC to the Roman invasion of AD 43
layer (L)	distinct or distinguishable deposit of soil
medieval	period from AD 1066 to <i>circa</i> AD1500/1530
modern	period from <i>c</i> AD 1800 to the present
natural	geological deposit undisturbed by human activity
Neolithic	period from <i>circa</i> 4,500 BC to 2,500 BC
NGR	National Grid Reference
post-medieval	from Henry VIII to <i>c</i> AD1800
prehistoric	pre-Roman
residual	something out of its original context - a Roman coin in a modern pit
section	(abbreviation sx or Sx) vertical slice through feature/s or layer/s
WSI	Written Scheme of Investigation

## 11 Archive deposition

The paper and digital archive is currently held by the Colchester Archaeological Trust at Roman Circus House, Roman Circus Walk, Colchester, Essex CO2 7GZ, but will be permanently deposited with Chelmsford Museum under accession code: pending (requested 8/7/15).

## © Colchester Archaeological Trust 2015

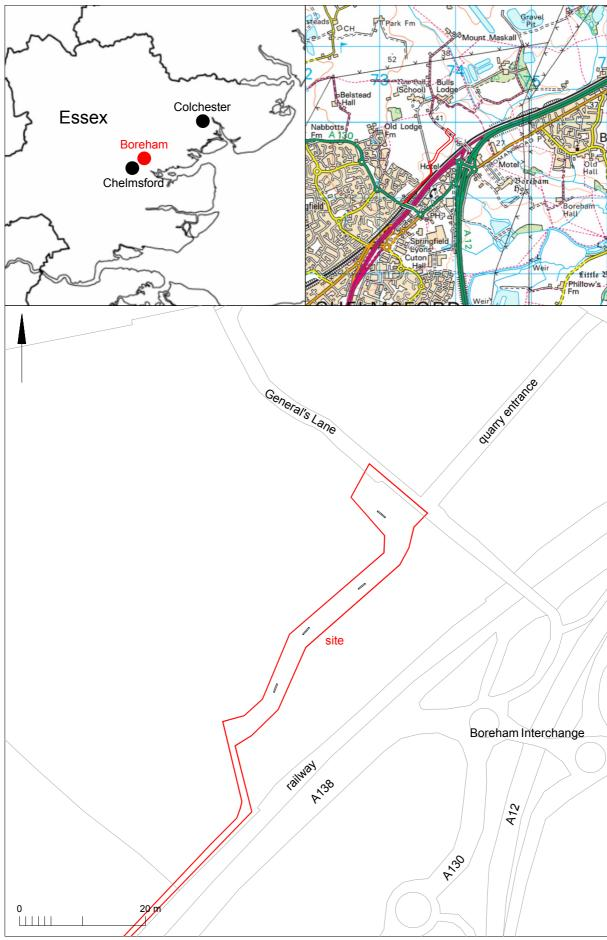
**Distribution list:** Mr Nigel Floyd Alison Bennett Essex County Council Place Services Essex Historic Environment Record, Essex County Council CAT Report 851: Archaeological trial-trenching evaluation: New Hall School, The Avenue, Boreham, Essex. July 2015

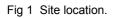


Colchester Archaeological Trust Roman Circus House Roman Circus Walk, Colchester, Essex CO2 7GZ

tel.: 01206 510 785 email: archaeologists@catuk.org

Checked by: Philip Crummy Date: 13.07.15





Copyright Colchester Archaeological Trust. © Crown copyright. All rights reserved. Licence number 100039294.

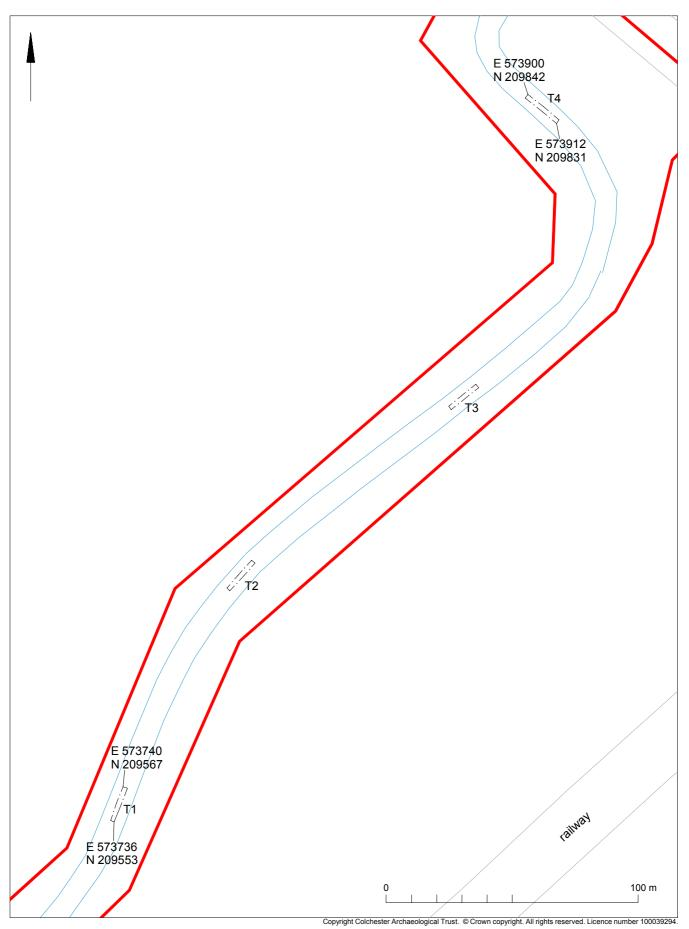


Fig 2 Evaluation results, proposed road shown in blue.

# Essex Historic Environment Record/ Essex Archaeology and History

Address: New Hall School, The Avenue, Boreham, Essex				
Parish: Boreham	District: Chelmsford			
<b>NGR:</b> TL 7386 0958	Site code:			
	CAT project code – 15/04i			
	HEM code - BONH15			
Type of work:	Site director/group:			
Evaluation	Colchester Archaeological Trust			
	Ŭ			
Date of work:	Size of area investigated:			
1st July 2015	60m (linear)			
-	· · · ·			
Location of curating museum:	Funding source:			
Chelmsford museum accession code :	Developer			
pending (requested 8/7/15)				
Further seasons anticipated?	Related EHER number:			
no	EHER 5763, 5796, 47632, 47635,			
Final report: CAT Report 851				
Periods represented: modern				
Summary of fieldwork results:				
The site is an easement for a new acces				
Hall School and north west of the A12 Boreham Interchange.				
Four 15m-long trenches positioned with				
archaeological features or finds. There was no evidence for the continuation of				
the prehistoric landscape excavated to the south of the Interchange (and 600m				
south of this site) in 1993.				
Previous summaries/reports: None				
ECC monitor: Alison Bennett				
Keywords:	Significance: n/a			
Author of summary:	Date of summary:			
Ben Holloway	July 2015			

# Summary sheet