Archaeological evaluation on land adjacent to Bury Grove, Whiteditch Lane, Newport, Essex, CB11 3UD

September 2016



by Laura Pooley figures by Ben Holloway and Emma Holloway

fieldwork by Ben Holloway and Alec Wade

on behalf of Tarry Moore, Alun Design Consultancy Ltd

NGR: TL 51651 34724 (centre) Planning ref.: UTT/15/1942/FUL CAT project ref.: 16/08j ECC code: NP21

Saffron Walden Museum accession code: SAFWM 2016.23

OASIS ref.: colchest3-261010



Colchester Archaeological Trust

Roman Circus House, Roman Circus Walk, Colchester, Essex, CO2 7GZ

tel.: 01206 501785

email: archaeologists@catuk.org

CAT Report 1020 September 2016

Contents

1	Summary	1
2	Introduction	1
3	Archaeological background	1
4	Results	1
5	Finds	3
6	Discussion	3
7	Acknowledgements	3
8	References	3
9	Abbreviations and glossary	4
10	Contents of archive	4
11	Archive deposition	4
	·	

Figures after p5

List of photographs, tables and figures

Cover: general site shot

Photograph 1	T1, looking N	2
Photograph 2	T2, looking W	3

- Fig 1 Site location and trenches
 Fig 2 Results
 Fig 3 Representative trench sections

1 Summary

An archaeological evaluation by trial-trenching was carried out on land adjacent to Bury Grove, Whiteditch Lane, Newport, Essex in advance of the construction of two new dwellings. Despite being located within the medieval town of Newport, no significant archaeological horizons were identified.

2 Introduction (Fig 1)

This is the archive report for an archaeological evaluation by trial-trenching on land adjacent to Bury Grove, Whiteditch Lane, Newport, Essex which was carried out on 19th September 2016. The work was commissioned by Tarry Moore, Alun Design Consultancy Ltd in advance of the construction of two new dwellings, and was undertaken by Colchester Archaeological Trust (CAT).

In response to consultation with Essex County Council Place Services (ECCPS), Historic Environment Advisor Richard Havis advised that in order to establish the archaeological implications of this application, the applicant should be required to commission a scheme of archaeological investigation in accordance with the *National Planning Policy Framework* (DCLG 2012).

All archaeological work was carried out in accordance with a *Brief for archaeological trial-trenching and excavation*, detailing the required archaeological work, written by Richard Havis (ECCPS 2016), and a Written Scheme of Investigation (WSI) prepared by CAT in response to the brief and agreed with ECCPS (CAT 2016).

In addition to the brief and WSI, all fieldwork and reporting was done in accordance with English Heritage's *Management of Research Projects in the Historic Environment (MoRPHE)* (English Heritage 2006), and with *Standards for field archaeology in the East of England* (EAA **14** and **24**). This report mirrors standards and practices contained in the Institute for Archaeologists' *Standard and guidance for archaeological field evaluation* (CIfA 2014a) and *Standard and guidance for the collection, documentation, conservation and research of archaeological materials* (CIfA 2014b).

3 Archaeological background

The following archaeological background utilises the Essex Historic Environment Record (EHER) held at Essex County Council, County Hall, Chelmsford.

The EHER shows that the proposed development lies in an archaeologically sensitive area to the north of the medieval town of Newport (EHER 376-7). The proposed development lies just outside the suggested limits of the medieval town, however, there is documentary evidence of a castle being in the vicinity (EHER 234). Initially thought to be in the area of the school, excavations here have failed to identify any remains. An evaluation to the west of the proposed site revealed two areas of activity with multiple pits, two small ditches and pottery dating to the Late Bronze Age/Early Iron Age (EHER 48597). The nature of this evidence suggests that it was probably related to settlement activity which could extend onto the site. There is also a wide range of prehistoric through to medieval deposits in the immediate area of Newport.

4 Results (Figs 2-3)

Two trial-trenches were excavated on the development site, the first within the footprint of a new dwelling and the second further to the east to avoid the demolished swimming pool. All of the trenches were dug by mechanical excavator under archaeological supervision.

Trench 1 (T1) - 10m long by 1.8m wide

Trench T1 was excavated through modern topsoil (L1, c 140-180mm thick) sealing an accumulation horizon of silty-clay (L4, c 160-270mm thick), which in turn sealed natural clay (L6). No significant archaeological horizons were identified.

Trench 2 (T2) - 10m long by 1.8m wide

Trench T2 was excavated through modern topsoil (L5, c 70-120mm thick) and a layer of redeposited natural believed to be the up-cast from the adjacent swimming pool (L2, c 110mm thick). Beneath L2 buried topsoil (L1, c 200mm thick) led onto a thick layer of silty-clay accumulation (L4, c 520-570mm) and a possible natural silty-clay (L5, c 110mm thick). Natural clay (L6) was sealed by L5. An electricity cable and service trench were recorded. No significant archaeological horizons were identified.



Photograph 1 T1, looking N



Photograph 2 T2, looking W

5 Finds

No archaeological finds were identified.

6 Discussion

Despite being located within the medieval town of Newport and close to prehistoric activity, no significant archaeological horizons were identified.

7 Acknowledgements

CAT thanks Tarry Moore, Alun Design Consultancy Ltd for commissioning and funding the work. The project was managed by C Lister, fieldwork was carried out by B Holloway and A Wade. Figures are by BH and E Holloway. The project was monitored for ECCPS by Richard Havis.

8 References

Note: all CAT reports, except for DBAs, are available online in PDF format at http://cat.essex.ac.uk

CAT CAT	2014 2016	Health & Safety Policy Written Scheme of Investigation (WSI) for an archaeological evaluation on land adjacent to Bury Grove, Whiteditch Lane, Newport, Essex, CB11 3UD
CIfA	2014a	Standard and Guidance for an archaeological evaluation
CIfA	2014b	Standard and guidance for the collection, documentation, conservation and research of archaeological materials
DCLG	2012	National Planning Policy Framework
ECC	2016	Brief for Archaeological trial trenching and excavation at the land adjacent Bury Grove, Whiteditch Lane, Newport, Essex
English Heritage	2006	Management of Research Projects in the Historic Environment (MoRPHE)
Gurney, D	2003	Standards for field archaeology in the East of England. East Anglian Archaeology Occasional Papers 14 (EAA 14).

Medlycott, M 2011 Research and archaeology revisited: A revised framework for the

East of England. East Anglian Archaeology Occasional Papers

24 (EAA 24)

9 Abbreviations and glossary

CAT Colchester Archaeological Trust
ClfA Chartered Institute for Archaeologists

context specific location of finds on an archaeological site

ECCPS Essex County Council Place Services EHER Essex Historic Environment Record

feature (F) an identifiable thing like a pit, a wall, a drain: can contain 'contexts'

layer (L) distinct or distinguishable deposit of soil medieval period from AD 1066 to Henry VIII modern period from c AD 1800 to the present

natural geological deposit undisturbed by human activity

NGR National Grid Reference post-medieval from Henry VIII to *c* AD 1800

residual something out of its original context, eg a Roman coin in a modern pit Section (abbreviation sx or Sx) vertical slice through feature/s or layer/s

WSI Written Scheme of Investigation

10 Contents of archive

Finds: n/a

Paper and digital record

One A4 document wallet containing: The report (CAT Report 1020)

ECC Evaluation Brief, CAT Written Scheme of Investigation

Original site record (Feature and layer sheets, Finds record, plans)

Site digital photos and log, Architectural plans, Attendance register, Risk assessment

11 Archive deposition

The paper and digital archive is currently held by the Colchester Archaeological Trust at Roman Circus House, Roman Circus Walk, Colchester, Essex CO2 7GZ, but will be permanently deposited with Saffron Walden Museum under accession code SAFWM: 2016.23.

© Colchester Archaeological Trust 2016

Distribution list:

Tarry Moore, Alun Design Consultancy Ltd Historic Environment Advisor, ECC Place Services Essex Historic Environment Record, Essex County Council



Colchester Archaeological Trust

Roman Circus House, Roman Circus Walk, Colchester, Essex, CO2 7GZ

tel.: 01206 501785

email: archaeologists@catuk.org

Checked by: Philip Crummy Date: 28.09.2016

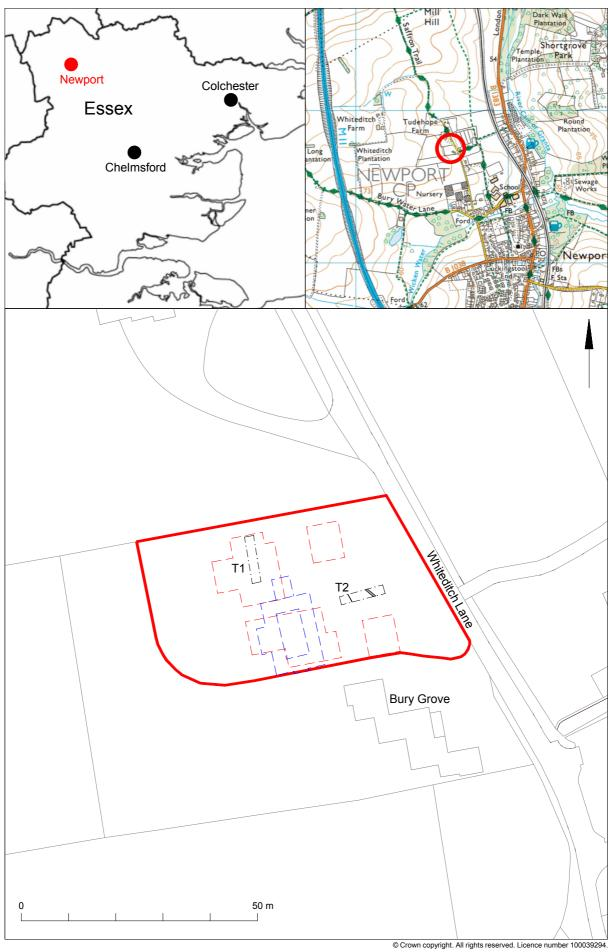


Fig 1 Site location and trenches.

Footprints of proposed buildings in red. Demolished swimming pool in blue.

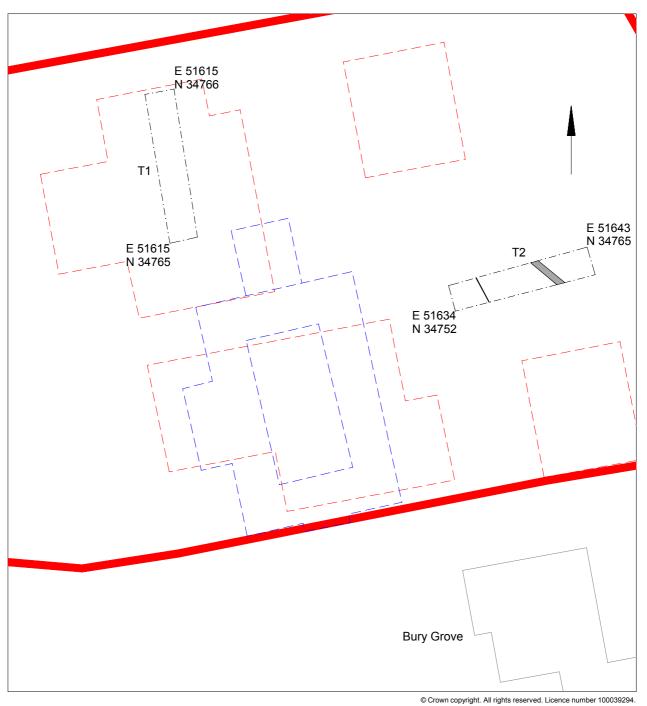


Fig 2 Results
Footprints of proposed buildings in red. Demolished swimming pool in blue.

0 10 m
Lucy 10 m

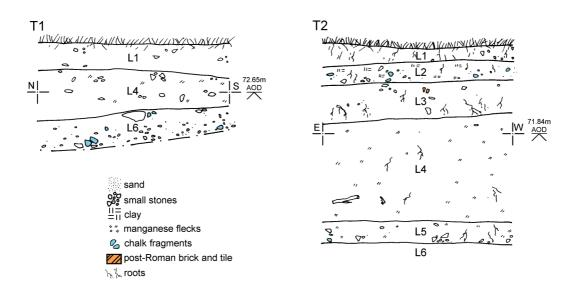


Fig 3 Representative trench sections.

Essex Historic Environment Record/ Essex Archaeology and History

Summary sheet

Address: land adjacent Bury Grove, Whiteditch Lane,					
Newport, Essex, CB11 3UD					
Parish: Newport	District: Uttlesford				
NGR: TL 51651 34724 (centre)	Site code: CAT project code: 16/08j ECC project code: NP21 OASIS project ID: colchest3-261010				
Type of work: Evaluation	Site director/group: Colchester Archaeological Trust				
Date of work: 19th September 2016	Size of area investigated: Two trenches totalling 20m long by 1.8m wide (36m²)				
Location of curating museum: Saffron Walden Museum accession code SAFWM: 2016.23	Funding source: developer				
Further seasons anticipated? No	Related EHER number: EHER 234, 376-7, 48597				
Final report: CAT Report 1020					
Periods represented: modern					
Summary of fieldwork results: An archaeological evaluation by trial-trenching was carried out on land adjacent to Bury Grove, Whiteditch Lane, Newport, Essex in advance of the construction of two new dwellings. Despite being located within the medieval town of Newport, no significant archaeological horizons were identified.					
Previous summaries/reports: –					
Keywords: -	Significance: –				
Author of summary: Laura Pooley	Date of summary: September 2016				