Archaeological monitoring at Martello Tower E, Clacton-on-Sea, Essex, CO15 1XT

September 2020



by Sarah Carter

figures by Chris Lister fieldwork by Mark Baister and Sarah Carter

commissioned by Layla Davey on behalf of Tendring District Council

NGR: TM 16714 13756 (centre) CAT project ref.: 20/04f OASIS ref.: colchest3-406884



Colchester Archaeological Trust

Roman Circus House, Roman Circus Walk, Colchester, Essex, CO2 7GZ

tel.: 01206 501785 email: sc@catuk.org

CAT Report 1611 October 2020

Contents

 Summary Introduction Archaeological background Aims Results Finds Discussion Acknowledgements References Abbreviations and glossary Contents of archive Archive deposition 	1 1 2 2 2 2 2 3 3 3 3 4
Appendix 1 Photographs	5
Figures	after p16

OASIS summary sheet

List of photographs and figures

Photograph 1	Detail of trench dug around tower. Photograph	2
Photograph 2	taken facing north Martello Tower external view. Photograph	5
Photograph 3	taken facing south-east. Martello Tower external view. Photograph	5
Photograph 4	taken facing west. Martello Tower external view. Photograph taken facing north-east.	6
Photograph 5	Martello Tower internal view, ground-floor. Detail of central pillar. Photograph taken facing south-east.	6
Photograph 6	Martello Tower internal view, first-floor. Detail of central pillar. Photograph taken facing south-west.	7
Photograph 7	Martello Tower internal view, first-floor. Detail of smoke vents. Photograph taken facing north-west.	7
Photograph 8	Martello Tower internal view, first-floor. Detail of embrasure. Photograph taken facing south.	8
Photograph 9	Martello Tower internal view, first-floor. Detail of stairwell embrasure. Photograph taken facing north-east.	8
Photograph 10	Martello Tower external view. Detail of embrasure. Photograph taken facing west.	9
Photograph 11	Martello Tower internal view, ground-floor. Detail of damage to floor above.	9
Photograph 12	•	10
Photograph 13	Martello Tower external view, second-floor. Detail of damage to floor, possibly due to removal of 20th-century water tank. Photograph taken facing	10
Photograph 14	south-east. Martello Tower internal view, ground-floor. Detail of floor construction. Photograph taken facing north-east.	11
Photograph 15	Martello Tower internal view, ground-floor. Detail of altered beam from floor above.	11
Photograph 16	Martello Tower internal view, first-floor. Detail of entrance to stairwell. Photograph taken facing north-east.	12
Photograph 17		12

Photograph 18	of stairwell. Photograph taken facing south-west. Martello Tower external view, second-floor. Detail of entrance to stairwell. Photograph taken facing	13
Photograph 19	south-west. Martello Tower external view, second-floor. Detail of	13
T Hotograph To	original gun emplacement. Photograph taken facing south-west.	10
Photograph 20	Martello Tower external view, second-floor. Detail of original gun emplacement. Photograph taken facing south-east.	14
Photograph 21	Martello Tower internal view, ground-floor. Detail of storage alcove. Photograph taken facing north-east.	14
Photograph 22	Martello Tower internal view, first-floor. Photograph taken facing north-west.	15
Photograph 23	Martello Tower internal view, ground-floor. Photograph taken facing south-east.	15
Photograph 24	Martello Tower internal view, first-floor. Detail of fireplace. Photograph taken facing south-east.	16

Fig 1 Site location

1 Summary

Archaeological monitoring was carried out at Martello Tower E, Clacton-on-Sea, Essex during groundworks to repair the tower. Martello Tower E is a 19th-century and Grade II listed building which lies on the coast of Clacton-on-Sea. During the clearance of the debris within the tower a small amount of finds dated to the 20th-century were recovered. A trench was dug around the perimeter of the tower, exposing the lower courses of bricks and foundations.

2 Introduction (Fig 1)

This is the report on archaeological monitoring at Martello Tower E, Clacton-on-Sea, Essex which was carried out in September 2020. The work was commissioned by Layla Davey on behalf of Tendring District Council and was undertaken by Colchester Archaeological Trust (CAT).

The proposed work comprised the restoration of the Martello tower. The Historic England Inspector of Monuments (Will Fletcher) advised that the applicant should commission a scheme of archaeological monitoring to be carried out during the restoration works.

All fieldwork and reporting was done in accordance with English Heritage's *Management of Research Projects in the Historic Environment (MoRPHE)* (Historic England 2015), and with *Standards for field archaeology in the East of England* (EAA **14** and **24**). This report mirrors standards and practices contained in the Institute for Archaeologists' *Standard and guidance for archaeological field excavation* (CIfA 2014a) and *Standard and guidance for the collection, documentation, conservation and research of archaeological materials* (CIfA 2014b).

3 Archaeological background

The following archaeological background includes extracts from the Essex Historic Environment Record (EHER) held at Essex County Council, County Hall, Chelmsford, Essex (accessible to the public via http://www.heritagegateway.org.uk). In addition, the history website https://martellotowers.co.uk/ was consulted.

Martello towers are small coastal artillery forts built across the British Empire after the renewal of the war with France in 1803. The design of the towers was based on a tower in Martello Bay, Corsica. They were generally circular, up to 12m tall and had a ground-floor, first-floor and a roof. The walls were thick (up to 4m), particularly on the seaward side, and were battered to resist cannon fire. The ground-floor served as a storage area for the powder magazine, with alcoves for shot, cartridge and general storage, and contained a water cistern. The first-floor would have been living quarters for around 25 men, and would have contained the only exit from the tower, accessed by an external staircase. The roof was open, supported by a large central pillar rising from the lower-floors below, and carried one or more swivelling cannons within a deep embrasure.

Martello Tower E lies on the shoreline of Clacton-on-Sea, at the western end of the town. It is a Grade II listed building (NHLE no 1016554) and is one of the 103 towers built between 1809 and 1812 along the south-east coast, from West Sussex to Suffolk.

When completed Tower E stood some distance back from the shoreline, behind a now destroyed forward battery and guard house. After its completion in 1812 the tower was armed and provisioned but never garrisoned, and it was not until after 1816 that married pensioners from sapper and artillery units were appointed as caretakers.

Not much is known about Tower E's use throughout the rest of the 19th century. In 1904 the War Office sold the tower to the West Clacton Estate, an amusement park,

and it became the home of the estates manager. In 1935 the tower was sold to Butlins Holiday Camp, and a water cistern was subsequently mounted to the roof to supply nearby chalets. During the Second World War the holiday camp was requisitioned by the government and used as a training site for the pioneer corps. The camp closed in 1983 and the tower has been unused since.

4 Aim

Archaeological monitoring was undertaken to excavate and record any archaeological deposits and remains exposed by the removal of debris within the tower and any external groundworks.

5 Results (Fig 2)

Removal of the debris within the tower revealed a small quantity of 20th-century finds, most likely material discarded around the time of the final use of the tower's interior.

Around the perimeter of the tower a trench was excavated through a soft silty-sand topsoil. It was excavated to a depth of 0.5m and exposed the tower foundations and its lower courses of brickwork (Photograph 1).



Photograph 1 Detail of trench dug around tower. Photograph taken facing north.

During the monitoring works the opportunity was taken to photograph the interior of the tower. These were to record the surviving features and the damage, particularly to the floor, that had occurred since the tower became derelict in the mid 20th century. A selection of photographs have been included in appendix 1.

6 Finds

Finds included 2 glass bottles, several fragments of crockery and other ceramic, glazed tile fragments and iron fragments, all dating to the 20th century. No finds were retained.

7 Conclusion

During clearance works within the tower, a selection of 20th-century finds were uncovered. These were most likely material discarded when the tower was requisitioned, during the Second World War as a training site.

8 **Acknowledgements**

CAT thanks Layla Davey for commissioning and Tendring District Council for funding the work. The project was managed by C Lister, fieldwork was carried out by M Baister and S Carter. Figures are by C Lister. The project was monitored for Historic England by W Fletcher.

9 References

Note: all CAT reports, except for DBAs, are available online in PDF format at http://cat.essex.ac.uk

Brown, N &	2000	Research and Archaeology: A Framework for the Eastern Counties
Glazebrook, J		2. Research agenda and strategy. East Anglian Archaeology
		Occasional Paper 8 (EAA 8)
CAT	2019	Health & Safety Policy
CIfA	2014b	Standard and guidance for the collection, documentation,
		conservation and research of archaeological materials
Gurney, D	2003	Standards for field archaeology in the East of England. East Anglian
		Archaeology Occasional Papers 14 (EAA 14)
Historic	2015	Management of Research Projects in the Historic Environment
England		(MoRPHE)
Medlycott, M	2011	Research and archaeology revisited: A revised framework for the
		East of England. East Anglian Archaeology Occasional Papers 24
		(EAA 24)
MHCLG	2019	National Planning Policy Framework. Ministry of Housing,
		Communities and Local Government

10 Abbreviations and glossary

CAT Colchester Archaeological Trust **CBM** ceramic building material, ie brick/tile CIfA Chartered Institute for Archaeologists

clinker the stony residue from burnt coal or from a furnace

a single unit of excavation, which is often referred to numerically, and can be context

any feature, layer or find **Essex County Council**

ECC **ECCPS** Essex County Council Place Services **EHER** Essex Historic Environment Record

opening in a parapet or wall within a fortification to allow gunfire through embrasure feature (F) an identifiable thing like a pit, a wall, a drain: can contain 'contexts'

layer (L) distinct or distinguishable deposit (layer) of material

medieval period from AD 1066 to c 1500 period from c AD 1800 to the present modern

NGR National Grid Reference

Online AccesS to the Index of Archaeological InvestigationS, **OASIS**

http://oasis.ac.uk/pages/wiki/Main

rectangular thin tile with peg-hole(s) used mainly for roofing, first appeared c peg-tile

AD1200 and continued in use to present day, but commonly post-medieval to

post-medieval from c AD 1500 to c 1800

(abbreviation sx or Sx) vertical slice through feature/s or layer/s section

WSI written scheme of investigation

11 Contents of archive

Finds: none retained

Paper record

One A4 document wallet containing:
The report (CAT Report 1611)
Photographic thumbnails and log **Digital record**The report (CAT Report 1611)
Photographs, photographic thumbnails and log

Graphics files

12 Archive deposition

The paper and digital archive is currently held by the Colchester Archaeological Trust at Roman Circus House, Roman Circus Walk, Colchester, Essex CO2 7GZ, but will be permanently deposited with Colchester Museum under project ref. tbc.

© Colchester Archaeological Trust 2020

Distribution list:

Layla Davey
Historic England Inspector of Ancient Monuments.
ECC Place Services Historic Environment Advisor
Essex Historic Environment Record, Essex County Council



Colchester Archaeological Trust

Roman Circus House, Roman Circus Walk, Colchester, Essex, CO2 7GZ

tel.: 01206 501785 email: sc@catuk.org

Checked by: Philip Crummy

Date: 28/10/2020

Appendix 1



Photograph 2 Martello Tower external view. Photograph taken facing south-east.



Photograph 3 Martello Tower external view. Photograph taken facing west.



Photograph 4 Martello Tower external view. Photograph taken facing north-east.



Photograph 5 Martello Tower internal view, ground-floor. Detail of central pillar. Photograph taken facing south-east.



Photograph 6 Martello Tower internal view, first-floor. Detail of central pillar. Photograph taken facing south-west.



Photograph 7 Martello Tower internal view, first-floor. Detail of smoke vents. Photograph taken facing north-west.



Photograph 8 Martello Tower internal view, first-floor. Detail of embrasure. Photograph taken facing south.



Photograph 9 Martello Tower internal view, first-floor. Detail of stairwell embrasure. Photograph taken facing north-east.



Photograph 10 Martello Tower external view. Detail of embrasure. Photograph taken facing west.



Photograph 11 Martello Tower internal view, ground-floor. Detail of damage to floor above.



Photograph 12 Martello Tower internal view, ground-floor. Detail of damage to floor above.




Photograph 13 Martello Tower external view, second-floor. Detail of damage to floor, possibly due to removal of 20th-century water tank. Photograph taken facing south-east.



Photograph 14 Martello Tower internal view, ground-floor. Detail of floor construction. Photograph taken facing north-east.



Photograph 15 Martello Tower internal view, ground-floor. Detail of altered beam from floor above.



Photograph 16 Martello Tower internal view, first-floor. Detail of entrance to stairwell. Photograph taken facing north-east.



Photograph 17 Martello Tower internal view, second-floor. Detail of stairwell. Photograph taken facing south-west.




Photograph 18 Martello Tower external view, second-floor. Detail of entrance to stairwell. Photograph taken facing south-west.



Photograph 19 Martello Tower external view, second-floor. Detail of original gun emplacement. Photograph taken facing south-west.



Photograph 20 Martello Tower external view, second-floor. Detail of original gun emplacement. Photograph taken facing south-east.



Photograph 21 Martello Tower internal view, ground-floor. Detail of storage alcove. Photograph taken facing north-east.



Photograph 22 Martello Tower internal view, first-floor. Photograph taken facing north-west.



Photograph 23 Martello Tower internal view, ground-floor. Photograph taken facing southeast.



Photograph 24 Martello Tower internal view, first-floor. Detail of fireplace. Photograph taken facing south-east.

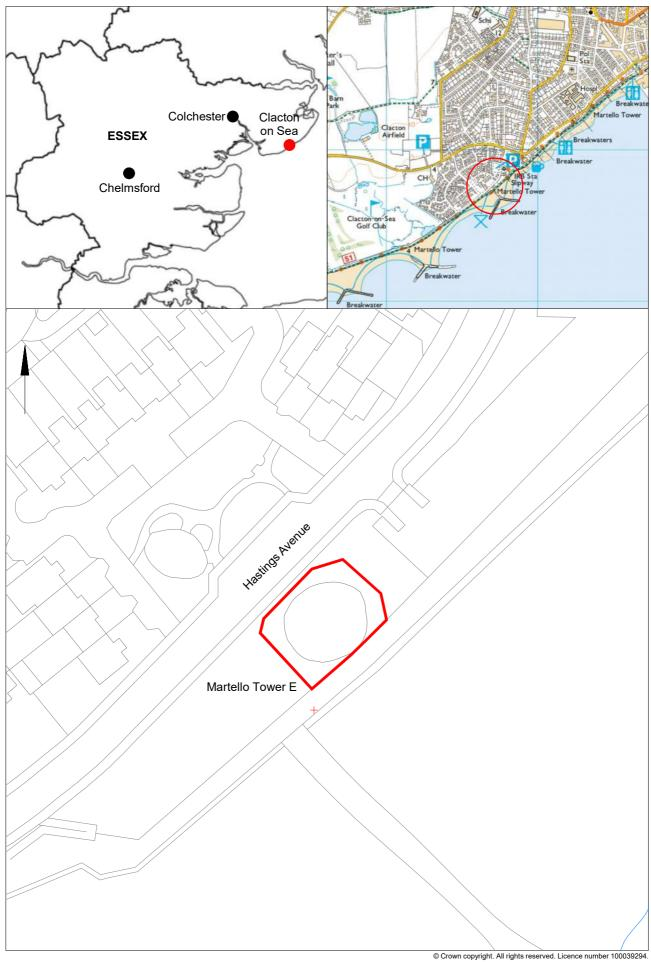


Fig 1 Site location. 0 50 m

OASIS DATA COLLECTION FORM: England

List of Projects | Manage Projects | Search Projects | New project | Change your details | HER coverage | Change country | Log out

Printable version

OASIS ID: colchest3-406884

Project details

Project name Archaeological monitoring at Martello Tower E, Clacton-on-Sea, Essex, CO15 1XT

Short description of the project

Archaeological monitoring was carried out at Martello Tower E, Clacton-on-Sea, Essex during groundworks to repair the tower. Martello Tower E is a 19th-century and Grade II listed building which lies on the coast of Clacton-on-Sea. During the clearance of the debris within the tower a small amount of finds dated to the 20th-century were recovered. A trench was dug around the perimeter of the tower, exposing the lower courses of bricks and foundations.

Project dates Start: 15-09-2020 End: 17-09-2020

Previous/future

work

No / Not known

Any associated project reference

2020/04f - Contracting Unit No.

project referer codes

Type of project Recording project
Site status Listed Building
Current Land use Other 15 - Other
Monument type NONE None
Significant Finds NONE None
Investigation type "Watching Brief"

Prompt Listed Building Consent

Project location

Country England

Site location ESSEX TENDRING CLACTON ON SEA Martello Tower E

Postcode CO15 1XT

Study area 0 Square metres

Site coordinates TM 16714 13756 51.779866468896 1.142065837402 51 46 47 N 001 08 31 E Point

Project creators

Name of

Colchester Archaeological Trust

Organisation

Project brief HISTOF originator

HISTORIC ENGLAND

https://oasis.ac.uk/form/print.cfm

Project design

originator

none

Project

Chris Lister

director/manager

Project supervisor Chris Lister

Type of

Owner

sponsor/funding

body

Name of

Historic England

sponsor/funding

body

Project archives

Physical Archive

No

Exists?

Digital Archive recipient

Archaeological Data Service

Digital Contents

"none"

Digital Media available

"Images raster / digital photography", "Text"

Paper Archive

recipient

Colchester Museum

Paper Contents "none"

Paper Media

available

"Photograph", "Report"

Project bibliography 1

Grey literature (unpublished document/manuscript)

Publication type

Title Archaeological monitoring at Martello Tower E, Clacton-on-Sea, Essex, CO15 1XT

Author(s)/Editor(s) Carter, S

Other

CAT Report 1611

bibliographic

details

Date 2020

Issuer or publisher Colchester Archaeological Trust

Place of issue or

publication

Colchester

Description A4 loose leaf comb bound

URL cat.essex.ac.uk

Entered by S Carter (sc@catuk.org)

Entered on 28 October 2020

OASIS:

Please e-mail Historic England for OASIS help and advice © ADS 1996-2012 Created by Jo Gilham and Jen Mitcham, email Last modified Wednesday 9 May 2012 Cite only: http://www.oasis.ac.uk/form/print.cfm for this page

Cookies Privacy Policy

https://oasis.ac.uk/form/print.cfm