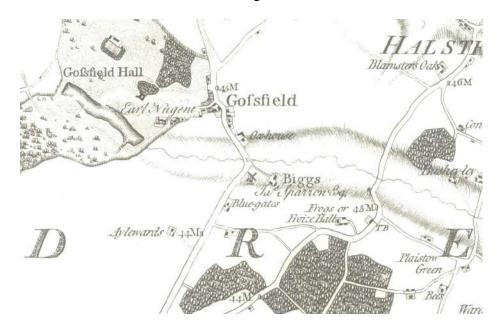
# Archaeological evaluation at Gosfield Tennis Club, Braintree Road, Gosfield, Braintree, CO9 1PR

# January 2021



# by Sarah Carter

figures by Chris Lister, Ben Holloway and Emma Holloway fieldwork by Ben Holloway with Matthew Perou, Megan Seehra and Bronagh Quinn

## commissioned by Jeremy Runicles on behalf of Balkerne Gate Developments (Essex and Suffolk) Ltd

NGR: TL 78410 28726 (centre) Planning ref.: 19/00998/OUT CAT project ref.: 2020/12a ECC code: GFBR20 OASIS ref.: colchest3-410496



#### **Colchester Archaeological Trust**

Roman Circus House, Roman Circus Walk, Colchester, Essex, CO2 7GZ

tel.: 01206 501785 email: sc@catuk.org

CAT Report 1623 January 2021

## Contents

Summary	1
Introduction	1
Archaeological background	1
Aim	2
Results	2
Finds	4
Conclusion	5
Acknowledgements	5
References	5
Abbreviations and glossary	5
Contents of archive	6
Archive deposition	6
ures	after p6
	Introduction Archaeological background Aim Results Finds Conclusion Acknowledgements References Abbreviations and glossary Contents of archive Archive deposition

OASIS summary sheet

# List of photographs, tables and figures

Cover: extract from Chapman and André's map of Essex, 1777

Map 1	Extract of Chapman and André 1777 Map. Site location in red.	2
Photograph 1 Photograph 2 Photograph 3 Photograph 4	T1 trench shot – facing southeast T2 trench shot – facing southwest T3 trench shot – facing northwest T4 trench shot – facing northeast	3 4 4
Fig 1 Fig 2 Fig 3	Site location. Evaluation results. Representative sections.	

## 1 Summary

A four-trench archaeological evaluation was carried out at Gosfield Tennis Club in advance of the construction of five new dwellings with access and car parking for the tennis club. The site was located along the Chelmsford-Braintree-Long Melford Roman road, to the south of the historic settlement of Gosfield. Despite the location no archaeological remains or material were encountered.

## 2 Introduction (Fig 1)

This is the report for an archaeological evaluation by trial-trenching at Gosfield Tennis Club, Braintree Road, Gosfield, Braintree, Essex which was carried out on the 4th January 2021. The work was commissioned by Jeremy Runicles on behalf of Balkerne Gate Developments (Essex and Suffolk) Ltd in advance of the construction of five new dwellings, including parking, utilities and access and car parking for the tennis club. The work was undertaken by Colchester Archaeological Trust (CAT).

In response to consultation with Essex County Council Place Services (ECCPS), Historic Environment Advisor Teresa O'Connor advised that in order to establish the archaeological implications of this application, the applicant should be required to commission a scheme of archaeological investigation in accordance with the *National Planning Policy Framework* (MHCLG 2019).

All archaeological work was carried out in accordance with a *Brief for trial-trenching* evaluation at Gosfield Tennis Club, Braintree Rd, Gosfield, Braintree, detailing the required archaeological work, written by Teresa O'Connor (ECCPS 2020), and a written scheme of investigation (WSI) prepared by CAT in response to the brief and agreed with ECCPS (CAT 2020).

In addition to the brief and WSI, all fieldwork and reporting was done in accordance with English Heritage's *Management of Research Projects in the Historic Environment (MoRPHE)* (English Heritage 2015), and with *Standards for field archaeology in the East of England* (EAA **14** and **24**). This report mirrors standards and practices contained in the Institute for Archaeologists' *Standard and guidance for archaeological field evaluation* (CIfA 2014a) and *Standard and guidance for the collection, documentation, conservation and research of archaeological materials* (CIfA 2014b).

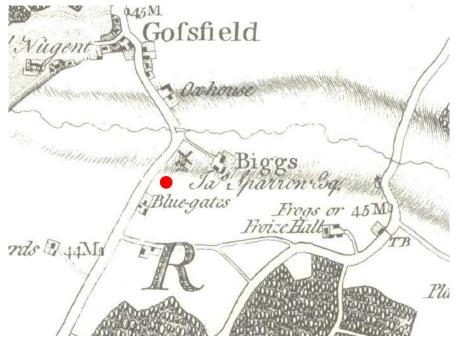
#### 3 Archaeological background

The following archaeological background draws on the brief and the Essex Historic Environment Records (EHER) held at Essex County Council, County Hall, Chelmsford, Essex (accessible to the public via <a href="http://www.heritagegateway.org.uk">http://www.heritagegateway.org.uk</a>).

The proposed development site lies along the Chelmsford-Braintree-Long Melford Roman road (EHER 6057), close to the crossing point of the Bourne Brook. Roman tile has been recorded from close to the crossing point (EHER 6488). The road runs parallel to the London-Dunmow Roman road with a seven mile gap between them. An evaluation in 1995 along the path of the A131 Great Leighs Bypass, confirmed the presence of the Roman road at several points along its course, notably in trench C, where metalling survived, but more generally through identifying its road-side ditches (Lavender 1995).

The Chapman and André map of 177 shows a mill to the north of the site (EHER 6458), the site of Biggs (which subsequently became Gosfield place) (EHER 47682) to the north-east and Bluegates to the south. The Tithe Map identifies the parcel of land as Bluegate pasture which suggests an association with the property identified on the Chapman and André map. The southern boundary of the site may have formed a continuation of a tree lined avenue leading to Gosfield Place, whose gardens were

designed by Humphrey Repton in 1811. Cropmark evidence for watermeadows lies to the rear of the site which may be medieval in origin (EHER 14259).



Map 1 Extract of Chapman and André 1777 map. Site location in red.

To the north-west of the development site a series of cropmarks have been identified. Mainly extraction pits and linear features (EHER 14272, EHER 14273, EHER 17219), many of which are former field boundaries marked on the 1st edition OS map.

#### 4 Aims

The aim of the archaeological evaluation was to record the extent of any surviving archaeological deposits, and to assess the archaeological potential of the site to allow the ECCHEA to determine if further investigation is required.

#### **5 Results** (Figs 2-3)

Four trial-trenches were machine-excavated under the supervision of a CAT archaeologist. Trenches 1, 2 and 3 measured 20m long and 1.8m wide and Trench 4 5m long and 1.8m wide.

Three layers were recorded. Topsoil (L1, c 0.20-0.52m thick, friable moist dark grey/brown silty clay) sealed subsoil (L2, c 0.21-0.36m thick, friable moist medium yellow/orange/brown silty clay with brick flecks), beneath which lay natural (L3, firm, moist medium yellow/orange/brown clay with frequent stones), encountered at a depth of 0.55-0.72m below current ground level.

A sondage was excavated in the centre of T2 to confirm the identification of the natural.



Photograph 1 T1 trench shot – facing southeast



Photograph 2 T2 Trench shot – facing southwest



Photograph 3 T3 trench shot – facing northwest



Photograph 4 T4 trench shot – facing northeast

No archaeological remains or material were encountered.

## 6 Finds

There were no finds.

#### 7 Conclusion

Despite being located in an archaeologically-sensitive area, no archaeological remains or material were encountered.

#### 8 Acknowledgements

CAT thanks Jeremy Runicles for commissioning and Balkerne Gate Developments (Essex and Suffolk) Ltd for funding the work. The project was managed by C Lister with fieldwork carried out by B Holloway with M Perou, M Seehra and B Quinn. Figures are by C Lister, B Holloway and E Holloway. The project was monitored for ECCPS by Teresa O'Connor.

#### 9 References

Note: all CAT reports, except for DBAs, are available online in PDF format at <a href="http://cat.essex.ac.uk">http://cat.essex.ac.uk</a>

Brown, N & Glazebrook, J	2000	Research and Archaeology: A Framework for the Eastern Counties 2. Research agenda and strategy. East Anglian Archaeology Occasional
		Paper 8 (EAA 8)
CAT	2020	Health & Safety Policy
CAT	2020	Written Scheme of Investigation (WSI) for an archaeological evaluation by trial trenching at Gosfield Tennis Club, Braintree Road, Gosfield, Braintree, CO9 1PR by S Carter
CIfA	2014a	Standard and Guidance for archaeological evaluation
CIfA	2014b	Standard and guidance for the collection, documentation, conservation and research of archaeological materials
ECCPS	2020	Brief for Historic trial-trenching evaluation at Gosfield Tennis Club, Braintree Road, Gosfield, Braintree by T O'Connor
Gurney, D	2003	Standards for field archaeology in the East of England. East Anglian Archaeology Occasional Papers 14 (EAA 14)
Historic England (HE)	2015	Management of Research Projects in the Historic Environment (MoRPHE)
Historic	2018	The Role of the Human Osteologist in an Archaeological Fieldwork
England (HE)		Project, by S Mays, M Brickley and J Sidell
Medlycott, M	2011	Research and archaeology revisited: A revised framework for the East of
		England. East Anglian Archaeology Occasional Papers 24 (EAA 24)
MHCLG	2019	National Planning Policy Framework. Ministry of Housing,
		Communities and Local Government

## 10 Abbreviations and glossary

CAT	Colchester Archaeological Trust
CBM	ceramic building material, ie brick/tile
CIfA	Chartered Institute for Archaeologists

context specific location of finds on an archaeological site

ECC Essex County Council

ECCHEA Essex County Council Historic Environment Advisor

ECCPS Essex County Council Place Services EHER Essex Historic Environment Record

feature (F) an identifiable thing like a pit, a wall, a drain: can contain 'contexts'

layer (L) distinct or distinguishable deposit (layer) of material

 $\begin{array}{lll} \text{medieval} & \text{period from AD 1066 to } c \text{ 1500} \\ \text{Mesolithic} & \text{period from } c \text{ 10,000} - 4000 \text{BC} \\ \text{modern} & \text{period from } c \text{ AD 1800 to the present} \\ \end{array}$ 

natural geological deposit undisturbed by human activity

NGR National Grid Reference

OASIS Online AccesS to the Index of Archaeological InvestigationS,

http://oasis.ac.uk/pages/wiki/Main

post-medieval from c AD 1500 to c 1800

prehistoric pre-Roman

Roman the period from AD 43 to c AD 410

section (abbreviation sx or Sx) vertical slice through feature/s or layer/s

wsi written scheme of investigation

#### 11 Contents of archive

Finds: None

#### Paper and digital record

One A4 document wallet containing: The report (CAT Report 1623)

ECC evaluation brief, CAT written scheme of investigation Original site record (feature and layer sheets, finds record, plans)

Site digital photos and log

Digital record

The report (CAT Report 1623)
CBC evaluation brief, CAT written scheme of investigation
Site digital photographs, thumbnails and log
Graphic files
Survey data

## 12 Archive deposition

The paper and digital archive is currently held by the Colchester Archaeological Trust at Roman Circus House, Roman Circus Walk, Colchester, Essex CO2 7GZ, but will be permanently deposited with Braintree Museum.

#### © Colchester Archaeological Trust 2021

#### **Distribution list:**

Balkerne Gate Developments (Essex and Suffolk) Ltd ECC Place Services Historic Environment Advisor Essex Historic Environment Record, Essex County Council

#### **Colchester Archaeological Trust**

Roman Circus House, Roman Circus Walk, Colchester, Essex, CO2 7GZ

tel.: 01206 501785 email: sc@catuk.org

Checked by: Philip Crummy

Date: 15/01/21

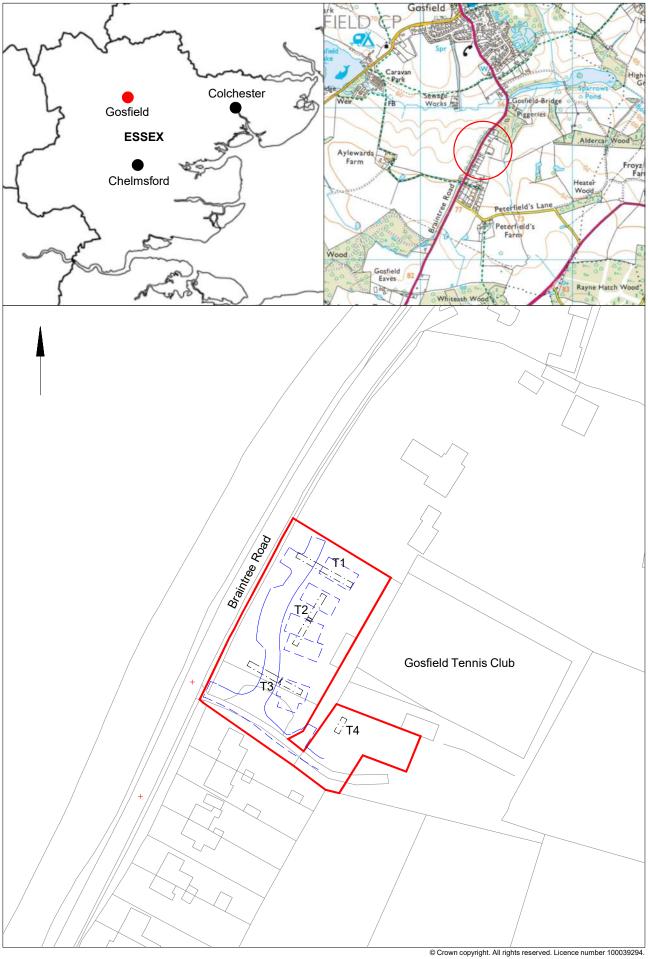


Fig 1 Site location (red) and trench layout in relation to proposed development (blue).

0 50 m

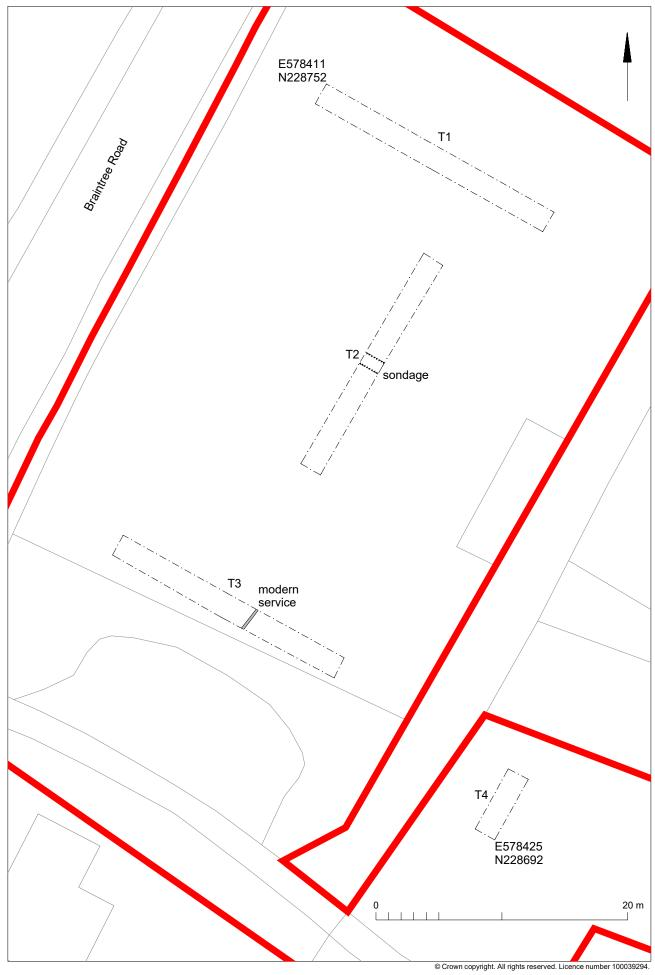


Fig 2 Results.

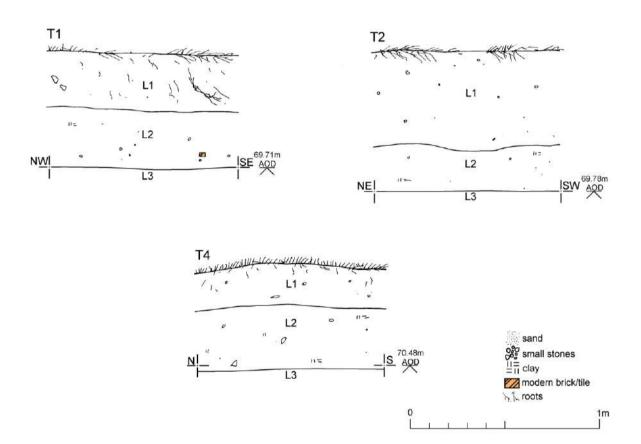


Fig 3 Representative sections.

# **OASIS DATA COLLECTION FORM: England**

List of Projects | Manage Projects | Search Projects | New project | Change your details | HER coverage | Change country | Log out

#### Printable version

#### OASIS ID: colchest3-410496

#### **Project details**

Project name Archaeological evaluation at Gosfield Tennis Club, Braintree Road, Gosfield, Braintree, CO9 1PR

Short description of the project

A four-trench archaeological evaluation was carried out at Gosfield Tennis Club in advance of the construction of five new dwellings with access and car parking for the tennis club. The site was located along the Chelmsford-Braintree-Long Melford Roman, to the south of the historic settlement of Gosfield. Despite the location no archaeological remains or

material were encountered.

Project dates

Start: 04-01-2021 End: 04-01-2021

Previous/future

work

No / No

Any associated project reference 2020/12a - Contracting Unit No.

codes

Any associated

GFBR20 - HER event no.

project reference codes Type of project

Field evaluation

Site status

Current Land use Community Service 2 - Leisure and recreational buildings

Monument type NONE None Significant Finds NONE None

Methods & techniques ""Sample Trenches""

Development type Small-scale (e.g. single house, etc.)

Prompt National Planning Policy Framework - NPPF Position in the

planning process

After full determination (eg. As a condition)

#### **Project location**

Country England

Site location ESSEX BRAINTREE GOSFIELD Gosfield Tennis Club, Braintree Road

Postcode CO9 1PR Study area 0.3 Hectares

Site coordinates TL 78410 28726 51.927926235505 0.59511497444 51 55 40 N 000 35 42 E Point

#### **Project creators**

Name of

Colchester Archaeological Trust

Organisation Project brief

HEM Team Officer, ECC

originator

Project design Sarah Carter

originator Project

Chris Lister

director/manager

Project supervisor Ben Holloway

https://oasis.ac.uk/form/print.cfm

Type of sponsor/funding Developer

**Project archives** 

Physical Archive

Exists?

body

Archaeological Data Service

recipient

**Digital Contents** "none"

Digital Media available

Digital Archive

"Database", "Images vector", "Survey", "Text"

Paper Archive

Colchester Museum

recipient

Paper Contents "none"

Paper Media available

"Context sheet", "Photograph", "Plan", "Report", "Section"

**Project** bibliography 1

Grey literature (unpublished document/manuscript)

Publication type

Archaeological evaluation at Gosfield Tennis Club, Braintree Road, Gosfield, Braintree, CO9 1PR Title

Author(s)/Editor(s) Carter, S

Other CAT Report 6122

bibliographic details

Date

Issuer or publisher Colchester Archaeological Trust

Place of issue or Colchester

publication

Description A4 loose-leaf comb-bound

URL cat.essex.ac.uk

Entered by S Carter (sc@catuk.org)

Entered on 20 January 2021

Please e-mail Historic England for OASIS help and advice

• ADS 1996-2012 Created by Jo Gilham and Jen Mitcham, email Last modified Wednesday 9 May 2012 Cite only: http://www.oasis.ac.uk/form/print.cfm for this page

Cookies Privacy Policy