

Archaeological Evaluation Report

March 2020

Client: RSK ADAS Ltd on behalf of Morgan

Sindall Construction

Issue No: 1.1

OA Reference No: 24285 NGR: SP 54727 02475





Client Name: RSK ADAS Ltd on behalf of Morgan Sindall Construction

Northfield School, Littlemore **Document Title:**

Document Type: Evaluation Report Grid Reference: SP 54727 02475 Planning Reference: REF: PRE.0004/19

Site Code: LINS20 Invoice Code: LINSEV

Receiving Body: Oxfordshire County Museum Service

OXCMS:2020.33 Accession No.:

OA Document File X:\I\Littlemore_Northfield_School_Eval\Report

Location:

\\10.0.10.86\projects\I\Littlemore_Northfield_School_Eval\010Geomatics

Location:

OA Graphics File

Issue No: v1.1

Date: March 2020

Prepared by: Robert McIntosh (Supervisor)

Checked by: Gerry Thacker (Senior Project Manager) Edited by: Gerry Thacker (Senior Project Manager)

David Score (Head of Fieldwork) Approved for Issue by:

Signature:

......

This document has been prepared for the titled project or named part thereof and should not be relied upon or used for any other project without an independent check being carried out as to its suitability and prior written authority of Oxford Archaeology being obtained. Oxford Archaeology accepts no responsibility or liability for the consequences of this document being used for a purpose other than the purposes for which it was commissioned. Any person/party using or relying on the document for such other purposes agrees and will by such use or reliance be taken to confirm their agreement to indemnify Oxford Archaeology for all loss or damage resulting therefrom. Oxford Archaeology accepts no responsibility or liability for this document to any party other than the person/party by whom it was commissioned.

OA South OA North OA East 15 Trafalgar Way Mill 3 Janus House Bar Hill Osney Mead Moor Lane Mills Oxford Cambridge Moor Lane OX2 OES CB23 8SQ Lancaster **IA110D**

t. +44 (0)1865 263 800 t. +44 (0)1223 850 500

> e. info@oxfordarch.co.uk w. oxfordarchaeology.com Oxford Archaeology is a registered Charity: No. 285627









Director and Chief Executive Gill Hey, BA PhD FSA MCIfA Private Limited Company, No: 1618597 Registered Charity, No: 285627

t. +44 (0)1524 880 250

©Oxford Archaeology Ltd 12 March 2020



Archaeological Evaluation Report

Written by Robert M^cIntosh and Gerry Thacker illustrations by Aiden Farnan and Magdalena Wachnik

Contents

Sumn	nary		vii
Ackno	owledgemen	nts	viii
1	INTRO	DDUCTION	1
1.1	Scope of w	vork	1
1.2	Location, t	opography and geology	1
1.3	Archaeolog	gical and historical background	1
2	AIMS	AND METHODOLOGY	3
2.1	Aims		3
2.2	Methodolo	ogy	3
3	RESUI	LTS	4
3.1	Introduction	on and presentation of results	4
3.2	General so	oils and ground conditions	4
3.3	General dis	stribution of archaeological deposits	4
3.4	Trench 1 (F	Fig. 2; Plate 1)	4
3.5	Trench 3 (I	Fig. 2; Plate 2)	4
4	DISCU	JSSION	5
4.1	Reliability	of field investigation	5
4.2	Evaluation	objectives and results	5
4.3	Interpretat	tion	5
APPE	ENDIX A	TRENCH DESCRIPTIONS AND CONTEXT INVENTORY	6
APPE	ENDIX B	BIBLIOGRAPHY	8
APPI	ENDIX C	SITE SUMMARY DETAILS	9



List of Figures

Fig. 1 Site location

Fig. 2 Trenches 1, 2 & 3

Fig. 3 Trenches 1, 2 & 3, with archaeology

Fig. 4 Sections 101 and 300

List of Plates

Plate 1 Trench 1 Plate 2 Trench 3



Summary

In February 2020 Oxford Archaeology was commissioned by RSK ADAS Ltd on behalf of Morgan Sindall Construction to undertake a trial trench evaluation on a site proposed for the construction of new buildings for Northfield School, Littlemore (centered on SP 54727 02475). A total of 3 trenches were excavated across the site, and two undated ditches were revealed as well as a series of modern ditches and drains. The undated ditches are thought to be of low archaeological significance.



Acknowledgements

Oxford Archaeology would like to thank Andrew Brown of RSK ADAS Ltd who commissioned OA to undertake the project on behalf of Morgan Sindall Construction. Thanks are also extended to Hugh Coddington who monitored the work on behalf of Oxfordshire County Council.

The project was managed for Oxford Archaeology by Gerry Thacker. The fieldwork was directed by Robert M^cIntosh, who was supported by Andrew Smith. Survey and digitising was carried out by Simon Batsman. Thanks are also extended to the teams of OA staff that prepared the archive under the supervision of Nicola Scott.



1 Introduction

1.1 Scope of work

- 1.1.1 Oxford Archaeology were commissioned by RSK ADAS Ltd on behalf of Morgan Sindall Construction to undertake a trial trench evaluation ahead of the construction of new school buildings.
- 1.1.2 The work was undertaken as a condition of Planning Permission (PRE.0004/19). A brief was set by Hugh Coddington, the Oxfordshire County Archaeologist and a written scheme of investigation was produced by ADAS detailing the Local Authority's requirements for work necessary to inform the planning process (RSK ADAS 2020b). This document outlines how OA implemented the specified requirements.

1.2 Location, topography and geology

- 1.2.1 The site is located on land at Northfield School, Littlemore, Oxford (NGR SP 54727 02475). It is bordered to the south by the Kassam Stadium complex, and to the north by residential housing and allotments (Fig. 1).
- 1.2.2 The area of proposed development consists of the existing buildings and playing fields of Northfield School, and is 2.26 hectares in size. The new school buildings will be constructed within the area where the current playing fields are located (Fig. 2).
- 1.2.3 The geology of the area is mapped as sandstone of the Beckley Sand Member, this sedimentary bedrock was laid down approximately 157 to 164 million years ago during the Jurassic period, when the local environment was dominated by shallow seas. No superficial deposits are recorded (BGS 2020).

1.3 Archaeological and historical background

- 1.3.1 The archaeological and historical background of the site has been described in an archaeological desk-based assessment (RSK ADAS 2020a), and a summary of the results is provided below.
- 1.3.2 A geophysical survey carried out in 1995 along Grenoble Road, to the south of the Great Leys housing estate, identified a number of anomalies which were subsequently targeted during trial trench evaluations that happened later that year. The trenching uncovered an area of Middle Iron Age settlement activity and Roman activity including a stone surface trackway.
- 1.3.3 Further geophysical surveys and trial trench evaluations identified evidence of Roman pottery production in the local area around the proposed development.
- 1.3.4 In 2004, two further archaeological trial trench evaluations were carried out in the vicinity of the site. These investigations recorded Middle Iron Age and 11th to 13th century remains.
- 1.3.5 During 2006 geophysical survey and archaeological trial trench evaluation was carried out at Minchery Farm on the site of the former Benedictine Priory of St Nicholas. The evaluation revealed structural remains of medieval buildings as well as Roman pottery.



1.3.6 In 2011 a geophysical survey was carried out at Northfield School itself. The area surveyed covered the playing field approximately 60m by 90m to the north, and rough grass to the south and south-west of the existing school. The survey identified curving lengths of ditches likely to represent enclosures and pits.

1.3.7 In 2014 an archaeological excavation was conducted at the site of the former Benedictine Priory of Saint May and Nicholas. The excavation investigated the Church and associated burials there in advance of the construction of a new hotel at the Minchery Farm site. Also during 2014, a trial trench evaluation was carried out at the Minchery Farm allotments. This evaluation recorded a single sunken featured building and associated Early Anglo-Saxon pottery.

Historic Mapping and Aerial Photography Analysis

- 1.3.8 The earliest available detailed historic mapping data consulted was the 1887 Ordnance Survey (OS) County Series map for Berkshire. This showed that the landscape at that time was open agricultural fields (NLS 2020; Old Maps 2020).
- 1.3.9 Historic mapping from 1876 through to 1975 demonstrates that the field boundary and land use did not experience any significant changes. Northfield School first appears on the 1975-1976 OS Plan, coinciding with a general expansion of residential housing in the local area (NLS 2020, Old Maps 2020).
- 1.3.10 Aerial photography from the 1940's shows that the landscape within and around the site was largely open fields at that time. From 1988 to 2016 the aerial photography shows a steady increase in residential development around the site as reflected in historic mapping evidence described above (Getmapping 2019, NCAP 2019). The photographs also indicate that there have been no changes to the layout of the school buildings in that time.



2 AIMS AND METHODOLOGY

2.1 Aims

- 2.1.1 The project aims and objectives were as follows:
 - To establish the character, quality, date and extent of any archaeological remains or deposits surviving within the Site and to excavate and record them where they will be destroyed or disturbed by the development
 - ii. To assess the integrity and state of preservation of any archaeological features and deposits that may be present on site
 - iii. To determine the potential of the site to provide palaeoenvironmental and/or economic evidence
 - iv. To provide sufficient information on the archaeological potential of the site to enable the archaeological impact of the proposed construction of new residential units, access roads and services to be assessed
 - v. To inform a strategy to avoid or mitigate the impacts of the proposed development on surviving archaeological remains
 - vi. To disseminate the results through appropriate reporting will also include a summary report and wider publication if the results merit it, and the production of a site archive for deposition with the relevant local museum and digital archive repository, in line with para 199 of NPPF 2019.

2.2 Methodology

- 2.2.1 Three trenches were excavated on the site. Each trench was 30m long and 1.8m in width. Trench locations were secured with Heras fencing (Fig. 2).
- 2.2.2 Trenches were set out on OS National Grid (NGR) co-ordinates using a Leica 1200 series Smart Rover GPS and scanned for live services by archaeologists trained in the use of Cable Avoidance Tool (CAT) equipment.
- 2.2.3 An 8t rubber tracked 360° excavator was fitted with a toothless ditching bucket was used to open the trenches. All machine work was carried out under the direct supervision of an archaeologist, and all movement to and between trenches was undertaken along plastic matting.
- 2.2.4 Topsoil and subsoil were removed down to the natural geology. The top of the natural geology was cleared by machine, with the exposed surface inspected by archaeologists and cleaned further by hand as required.
- 2.2.5 Potential archaeological features were then excavated by hand and recorded where appropriate. Recording was undertaken via photography, hand drawn sections and plans at an appropriate scale and written records.
- 2.2.6 The trenches were all backfilled using the machine and re-photographed.



3 RESULTS

3.1 Introduction and presentation of results

3.1.1 The results of the evaluation are presented below and include a stratigraphic description of the trenches that contained archaeological remains. The full details of all trenches with dimensions and depths of all deposits can be found in Appendix A. Finds data and spot dates are tabulated in Appendix B.

3.2 General soils and ground conditions

- 3.2.1 The soil sequence in the trenches was uniform, with the natural geology of light grey sand overlain by a silty sand subsoil, which in turn was overlain by very dark topsoil.
- 3.2.2 Ground conditions throughout the evaluation were good, and the site remained dry enough throughout. Archaeological features, where present, were easy to identify against the underlying natural geology.

3.3 General distribution of archaeological deposits

3.3.1 Potential archaeological features in the form of linear ditches were present in trenches 1 and 3.

3.4 Trench 1 (Fig. 3; Plate 1)

3.4.1 Trench 1 contained a ditch, 103, which was aligned north-east to south-west. The ditch had vertical sides and a somewhat irregular base. The ditch measured 0.8m in width and 0.47m in depth (Fig. 4). The single fill, 104, was a friable, brownish-grey sand with dark brown clay patches, and contained no finds. A further almost parallel ditch, 105, to the south contained 20th century glass and was not further investigated.

3.5 Trench 3 (Fig. 3; Plate 2)

3.5.1 Trench 3 contained four potential features, and on investigation the southernmost two proved to be a ditch containing a drainage pipe and a 20th century French drain. Ditch 303 was located towards the northern end of the trench and was aligned north-east to south-west, terminating within the trench at its north-eastern extent. The ditch was 0.44m wide, 0.2m deep, with near vertical sides and a somewhat irregular base (Fig. 4). Its single fill, 304, was a friable mottled grey-brown silty sand containing charcoal flecks and no finds. Ditch 303 was truncated by a smaller parallel ditch 305, which was 0.38m wide, 0.24m deep, with vertical sides and a flat base (Fig. 4). Its single fill, 306, was a friable, grey-brown mottled silty sand with occasional charcoal flecks, also containing no finds.



4 DISCUSSION

4.1 Reliability of field investigation

4.1.1 Ground conditions during the evaluation were good, and although conditions were wet the ground drained well and water proved no obstacle to the work. All the proposed trenches were successfully excavated to their full extents without need to modify their locations or lengths. The features were obvious in the natural, and several modern and geological features were tested to help in the identification of any archaeological features. The evaluation is therefore thought to provide a high level of reliability.

4.2 Evaluation objectives and results

4.2.1 The evaluation has successfully established the character, quality, and extent of archaeological remains within the site.

4.3 Interpretation

4.3.1 It seems likely the three undated linear features identified in trenches 1 and 3 are of 20th century origin and are related to drainage, although this is not confirmed by cartographic evidence. There was a strong similarity between the fill of ditch 103 and the parallel ditch which contained 20th century glass, suggesting that they may both be of recent date. The lack of finds in ditches 103, 303 and 305 suggest that they were not located in the vicinity of any significant focus of occupation, or other related activities, and that they are likely to be drainage features or minor boundaries. The ditches are therefore thought to be of low archaeological significance.



APPENDIX A TRENCH DESCRIPTIONS AND CONTEXT INVENTORY

Trench 1						
General o	descriptio	n	Orientation	N-S		
Trench re	vealed tw	o ditches	, but one	was found to be 20 th Century.	Length (m)	30
Consists	of topsoil	and sub	Width (m)	1.6		
with silty	patches.				Avg. depth (m)	0.5
Context	Type	Width	Depth	Description	Finds	Date
No.		(m)	(m)			
100	Layer	-	0.3	Topsoil, very dark brown	-	-
101	Layer	-	0.15	Subsoil, brownish grey silty	-	-
				sand		
102	Layer	-	-	Natural, light grey sand with	-	-
				brown patches of silty sand		
103	Cut	0.8	0.47	NE-SW aligned, with near	-	-
				vertical sides and a flat base		
104	Fill	0.8	0.47	Friable, brownish grey sand,	-	-
				with patches of dark brown		
				clay		
105	Cut	-	-	Ditch unexcavated	glass	20 th C

Trench 2						
General o	description	n	Orientation	NW-SE		
Trench d	evoid of	Length (m)	30			
overlying	natural ge	eology of	sand wit	h limestone outcrops.	Width (m)	1.6
					Avg. depth (m)	0.45
Context	Туре	Width	Depth	Description	Finds	Date
No.		(m)	(m)			
200	Layer	-	0.4	Topsoil, very dark brown	-	-
201	Layer	-	0.05	Subsoil, brownish grey silty	-	-
				sand		
202	Layer	-	-	Natural, light grey sand	-	-
				with brown patches of silty		
				sand and limestone		
				outcrops		

Trench 2							
General o	description	า	Orientation	N-S			
Trench r	evealed t	wo ditch	es. Con	sists of topsoil and subsoil	Length (m)	30	
overlying	natural ge	eology of	Width (m)	1.6			
					Avg. depth (m)	0.5	
Context	Туре	Width	Depth	Description	Finds	Date	
No.		(m)	(m)				
300	Layer	-	0.3	Topsoil, very dark brown	-	-	
301	Layer	-	0.2	Subsoil, grey silty sand	-	-	
302	Layer	-	-	-			
				with limestone outcrops			



303	Cut	0.44	0.2	NE-SW aligned linear with visible terminus to NE end. Very steep sides, irregular base	-	-
304	Fill	0.44	0.2	Friable, mottled grey and brown silty sand, charcoal flecks	-	-
305	Cut	0.38	0.24	NE-SW aligned linear, with near vertical sides and a flat base	-	-
306	Fill	0.38	0.24	Friable, greyish brown with mottles of light grey silty sand, occasional charcoal flecks	-	-



APPENDIX B BIBLIOGRAPHY

BGS (2020) *British Geological Society - Geology of Britain Viewer*. Available at: http://mapapps.bgs.ac.uk/geologyofbritain/home.html [accessed January 2020]

Getmapping (2020) *UK Aerial Photographs,* Available at: https://www1.getmapping.com/Webshop/Web/CommonPages/Main/preview.aspx?srid=277 00&x=506046&y=207353&searchType=pafpostzon_placename&height=100&width=100 [accessed August 2019]

Old Maps (2020) *Old Maps: Historical Map viewer*, Available at: https://www.old-maps.co.uk/#/ [accessed January 2020]

RSK ADAS 2020a Archaeological Desk Based Assessment of Land at Northfield School, Oxford

RSK ADAS 2020b Written Scheme of Investigation for Archaeological Trial Trenching on Land at Northfield School, Oxford



APPENDIX C SITE SUMMARY DETAILS

Site name: Northfields School, Littlemore

Site code: LINS20

Grid Reference NGR SP 54727 02475

Type: Evaluation

Date and duration: February 2020

Area of Site 2.26 hectares

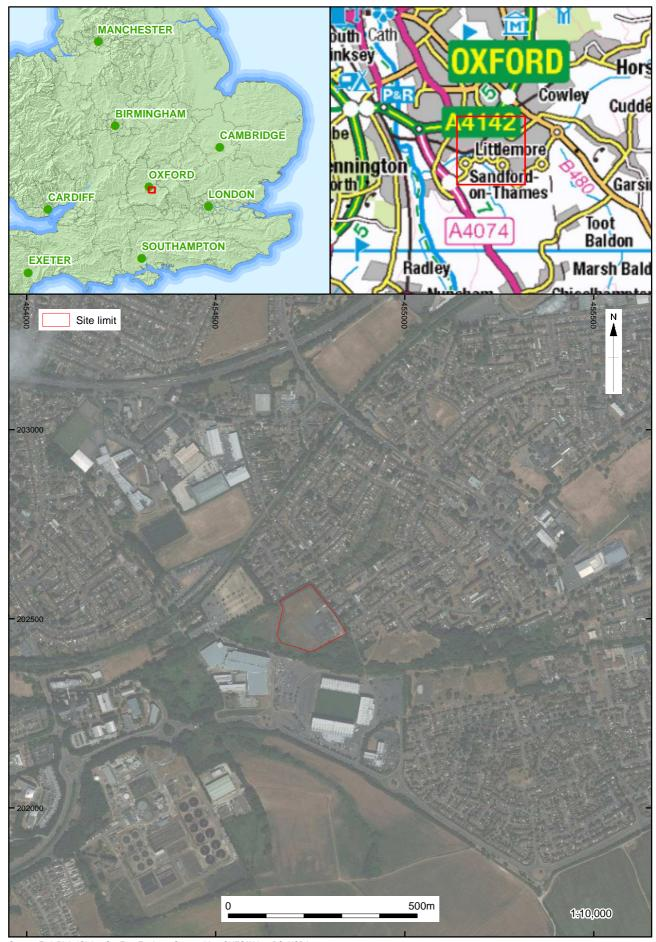
Location of archive: The archive is currently held at OA South, Janus House, Osney

Mead, Oxford, OX2 0ES, and will be deposited with Oxfordshire County Museum Service in due course, under the following

accession number: OXCMS.2020.33

Summary of Results: A total of 3 trenches were excavated across the site, which two of

which contained undated ditches thought to be of recent origin.



Source: Esri, DigitalGlobe, GeoEye, Earthstar Geographics, CNES/Airbus DS, USDA, USGS, AeroGRID, IGN, and the GIS User Community

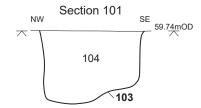
Figure 1: Site location



Source: Esri, DigitalGlobe, GeoEye, Earthstar Geographics, CNES/Airbus DS, USDA, USGS, AeroGRID, IGN, and the GIS User Community

Figure 2: Trenches 1, 2 & 3

Figure 3: Trenches 1, 2 and 3



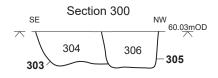






Plate 1: Trench 1



Plate 2: Trench 3





Head Office/Registered Office/ OA South

Janus House Osney Mead Oxford OX20ES

t:+44(0)1865 263800 f:+44 (0)1865 793496 e:info@oxfordarchaeology.com

w:http://oxfordarchaeology.com

OA North

Mill 3 MoorLane LancasterLA11QD

t:+44(0)1524 541000 f:+44(0)1524 848606 e:oanorth@oxfordarchaeology.com w:http://oxfordarchaeology.com

OAEast

15 Trafalgar Way Bar Hill Cambridgeshire CB238SQ

t:+44(0)1223 850500 e:oaeast@oxfordarchaeology.com w:http://oxfordarchaeology.com



Director: Gill Hey, BA PhD FSA MClfA Oxford Archaeology Ltd is a Private Limited Company, N^o: 1618597 and a Registered Charity, N^o: 285627