

SITE	Piccadilly AAI WB					
CLIENT NAME	Northern Powergrid					
YAT PROJECT #	5904	2016/31				
MUSEUM ACCESSION #	N/A	GRID REFERENCE	SE 6067 5148			
PLANNING REFERENCE #	N/A					

Introduction

On the 11th to the 14th of April York Archaeological Trust carried out a watching brief at Piccadilly adjacent to Union House, York. This involved the monitoring of excavations carried out by Northern Powergrid. A cable trench was excavated across Piccadilly carriageway and Dixons Lane cycle path, as well as along an area of the footpath. The cable trench was excavated by hand and machine and measured 500mm wide by 750mm deep.

The site was recorded by hand written notes, sketch drawings and digital photography.

No significant archaeological remains were encountered during the works, no finds were recovered and no samples were taken.

Results

The earliest deposit uncovered was a firm, mid brown, clayey silt measuring 320mm thick. This contained frequent CBM fragments; moderate stones, cinder and charcoal, and has been interpreted as a build up layer. This was found to be the deepest deposit in all areas of the cable trenches.

On the western side of Piccadilly carriageway a deposit of compacted limestone 300mm thick lay above this deposit. This has been interpreted as road make up possible for a widening of the road to the west. On the eastern side of the carriageway this road makeup changed slightly to a compact coarse, gravel and sand, possibly indicating an earlier road surface. A concrete deposit was present 0.5m from the western edge of the Piccadilly pavement that may mark the original extent of the road.

Under the eastern pavement of Piccadilly there were four ceramic pipes and services running north-south and a service cable running east-west.

At the eastern edge of Dixons Lane two brick walls were uncovered. One running north-south that was 0.40m wide, and another running north west-south-east measuring 0.22m. They were both constructed of bricks measuring 240mm x 110mm x 70mm and bonded with a firm grey cement mortar. These appear to be wall foundations cut into the build up deposit, probably 19th Century or later in date.

The excavations along the eastern pavement of Piccadilly revealed extensive disturbance by services running north-south along the pavement.

Above these deposits was the tarmac road and pavement surface that varied from 130mm to 80mm.

Conclusion

No significant archaeological deposits were encountered during the course of the excavation.

COMPL	ETED BY	Savine, G offmand	CHECKED BY	D As	D Aspden		18/04/16
FINDS	0	SAMPLES	0	PHOTOS	4	PAGE	1 of 8





Registered Office: 47 Aldwark, York YO1 7BX Tel: 01904 663000 Fax: 01904 663024





SITE	Pi	Piccadilly AAI WB					
CLIENT NAME	Northern Powergrid						
YAT PROJECT#	5904	2016/31					
MUSEUM ACCESSION #	N/A	GRID REFERENCE	SE 6067 5148				
PLANNING REFERENCE #	N/A	16006					



Plate 1 Piccadilly carriageway looking south-east 0.50m scale

COMPL	ETED BY	Savine, G offmand	CHECKED BY	D Aspden		FINISHED	18/04/16
FINDS	0	SAMPLES	0	PHOTOS	4	PAGE	2 of 8







SITE	Pi	Piccadilly AAI WB					
CLIENT NAME	Northern Powergrid						
YAT PROJECT#	5904	2016/31					
MUSEUM ACCESSION #	N/A	GRID REFERENCE	SE 6067 5148				
PLANNING REFERENCE #	N/A	AAI OPS NOTICE #	16006				



Plate 2 Piccadilly carriageway looking south east 0.50m scale

COMPL	ETED BY	Savine, G offmand	CHECKED BY	D Aspden		FINISHED	18/04/16
FINDS	0	SAMPLES	0	PHOTOS	4	PAGE	3 of 8

Registered Charity in England & Wales (509060) & Scotland (SCO42846)



Registered Office: 47 Aldwark, York YO1 7BX Tel: 01904 663000 Fax: 01904 663024





SITE	Pi	Piccadilly AAI WB					
CLIENT NAME	Northern Powergrid						
YAT PROJECT#	5904	2016/31					
MUSEUM ACCESSION #	N/A	GRID REFERENCE	SE 6067 5148				
PLANNING REFERENCE #	N/A	AAI OPS NOTICE #	16006				



Plate 3 Shot of wall foundations at east end of Dixons Lane looking north. scale 0.50m.

COMPL	ETED BY	Savine, G offmand	CHECKED BY	D As	pden	FINISHED	18/04/16
FINDS	0	SAMPLES	0	PHOTOS	4	PAGE	4 of 8

Registered Charity in England & Wales (509060) & Scotland (SCO42846)



Registered Office: 47 Aldwark, York YO1 7BX Tel: 01904 663000 Fax: 01904 663024





SITE	Pi	Piccadilly AAI WB					
CLIENT NAME	Northern Powergrid						
YAT PROJECT #	5904	2016/31					
MUSEUM ACCESSION #	N/A	GRID REFERENCE	SE 6067 5148				
PLANNING REFERENCE #	N/A	AAI OPS NOTICE #	16006				



Plate 4 General shot facing south-west.

COMPL	ETED BY	Savine, G offmand	CHECKED BY	D Aspden		FINISHED	18/04/16
FINDS	0	SAMPLES	0	PHOTOS	4	PAGE	5 of 8

Registered Charity in England & Wales (509060) & Scotland (SCO42846)



Registered Office: 47 Aldwark, York YO1 7BX Tel: 01904 663000 Fax: 01904 663024





SITE	Pi	Piccadilly AAI WB				
CLIENT NAME	Northern Powergrid					
YAT PROJECT #	5904	2016/31				
MUSEUM ACCESSION #	N/A	GRID REFERENCE	SE 6067 5148			
PLANNING REFERENCE #	N/A					

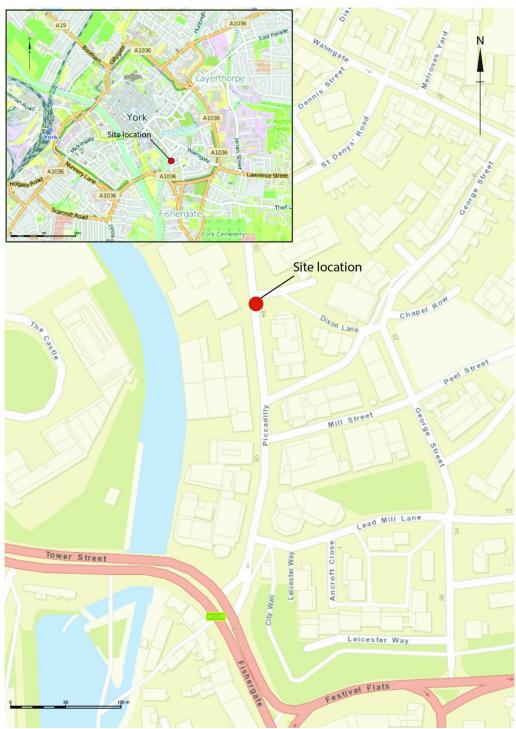


Figure 1 Location of site

COMPLI	COMPLETED BY		Savine, G offmand	CHECKED BY	D As	pden	FI	INISHED	18/04/16
FINDS	0		SAMPLES	0	PHOTOS	4		PAGE	6 of 8

Registered Charity in England & Wales (509060) & Scotland (SCO42846)

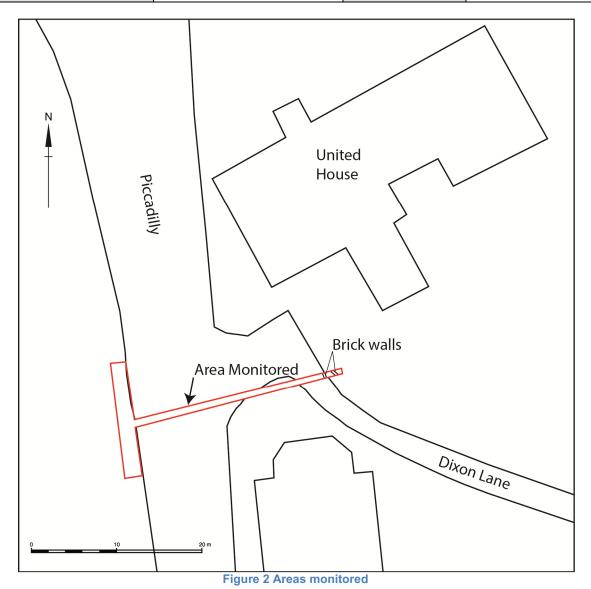


Registered Office: 47 Aldwark, York YO1 7BX Tel: 01904 663000 Fax: 01904 663024





SITE	Piccadilly AAI WB				
CLIENT NAME	Northern Powergrid				
YAT PROJECT #	5904	YAT REPORT #	2016/31		
MUSEUM ACCESSION #	N/A	GRID REFERENCE	SE 6067 5148		
PLANNING REFERENCE #	N/A	AAI OPS NOTICE #	16006		



COMPLETED BY		B Savine, G Loffmand		CHECKED BY	D Aspden		FINISHED	18/04/16
FINDS	0		SAMPLES	0	PHOTOS	4	PAGE	7 of 8

Registered Charity in England & Wales (509060) & Scotland (SCO42846)

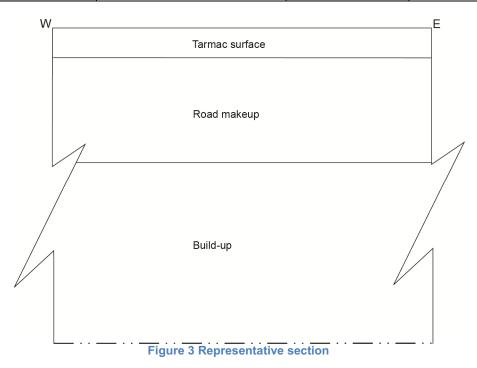


Registered Office: 47 Aldwark, York YO1 7BX Tel: 01904 663000 Fax: 01904 663024





SITE	Piccadilly AAI WB				
CLIENT NAME	Northern Powergrid				
YAT PROJECT #	5904	YAT REPORT #	2016/31		
MUSEUM ACCESSION #	N/A	GRID REFERENCE	SE 6067 5148		
PLANNING REFERENCE #	N/A	AAI OPS NOTICE #	16006		



This Report has been prepared solely for the person/party which commissioned it and for the specifically titled project or named part thereof referred to in the Report. The Report should not be relied upon or used for any other project by the commissioning person/party without first obtaining independent verification as to its suitability for such other project, and obtaining the prior written approval of York Archaeological Trust for Excavation & Research Limited ("YAT"). YAT accepts no responsibility or liability for the consequences of this Report being relied upon or used for any purpose other than the purpose for which it was specifically commissioned. Nobody is entitled to rely upon this Report other than the person/party which commissioned it. YAT accepts no responsibility or liability for any use of or reliance upon this Report by anybody other than the commissioning person/party.

COMPLETED BY		B Savine, G Loffmand		CHECKED BY	D Aspden		FINISHED	18/04/16
FINDS	0		SAMPLES	0	PHOTOS	4	PAGE	8 of 8

Registered Charity in England & Wales (509060) & Scotland (SCO42846)



Registered Office: 47 Aldwark, York YO1 7BX Tel: 01904 663000 Fax: 01904 663024

