

SITE ADDRESS	Unit 3 St Maurice's Road, York					
CLIENT NAME	SMR Limited					
YAT PROJECT#	5963	5963 <b>YAT REPORT #</b> 2017/30				
MUSEUM ACCESSION #	N/A	GRID REFERENCE	SE 60620 52217			
PLANNING REFERENCE #	AOD/16/00424 & 16/01698/FUL					

### Introduction

Between the 1<sup>st</sup> and 6<sup>th</sup> March 2017 a watching brief took place during the excavation of a combined utility trench in the yard and car park of Unit 3 St Maurice's Road, York (Figure 1).

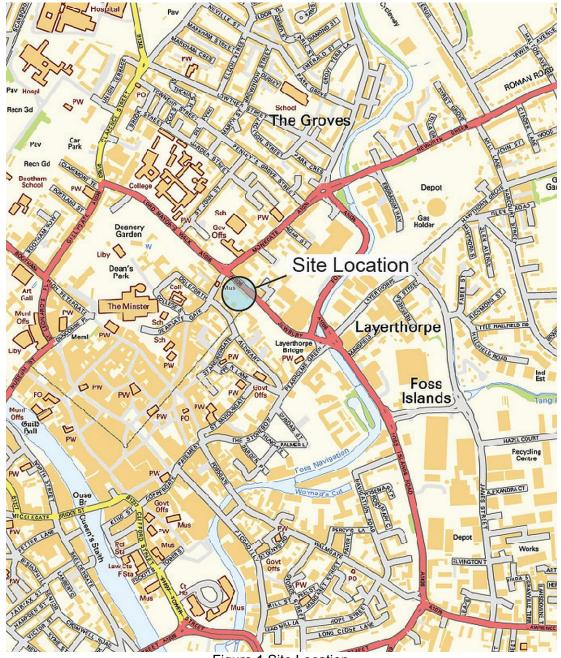


Figure 1 Site Location Contains Ordnance Survey data © Crown copyright and database right 2010

COMPL	IPLETED BY Toby Ke		y Kendall	CHECKED BY	lan M	llsted	FINISHED	08/03/17
FINDS	non	е	SAMPLES	none	PHOTOS	In text	PAGE	1 of 6

Registered Charity in England & Wales (509060) & Scotland (SCO42846)



Registered Office: 47 Aldwark, York YO1 7BX Tel: 01904 663000 Fax: 01904 663024





SITE ADDRESS	Unit 3 St Maurice's Road, York					
CLIENT NAME	SMR Limited					
YAT PROJECT#	5963	5963 <b>YAT REPORT #</b> 2017/30				
MUSEUM ACCESSION #	N/A	GRID REFERENCE	SE 60620 52217			
PLANNING REFERENCE #	AOD/16/00424 & 16/01698/FUL					

## Methodology

The trench for the combined services was 600mm wide and 750mm deep. The tarmac and solid surfaces were cut with a Stihl saw and a hydraulic breaker was used to loosen firm deposits below. Following this trench was excavated using a small 360° tracked excavator and shovels where appropriate. See Figure 2 for works location.

Deposits encountered were recorded in a notebook alongside sketch plans and representative sections where appropriate. Digital photographs were taken at intervals during the watching brief.

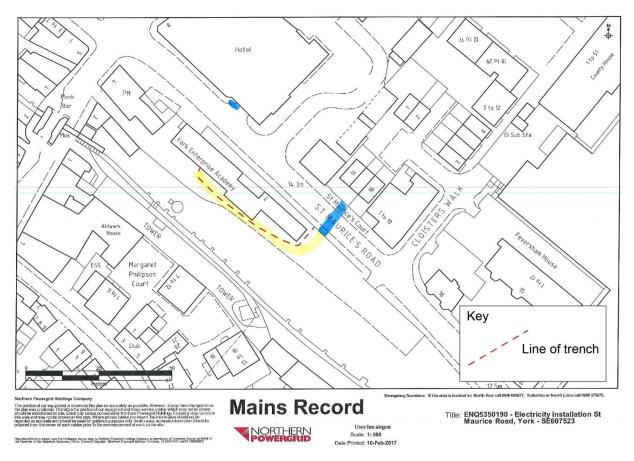


Figure 2 Works Location
After AIA ops notice 20170210103955617

#### Results

The general sequence commenced with disturbed backfill deposits in the lower 300mm of the trench, overlain by 150mm of disturbed soils and rubble. The uppermost 300mm was hardcore and tarmac for the current surfaces (Figure 3; Plate 1). Virtually the entire trench was positioned on top of existing drains and sewers, explaining the disturbed deposits.

COMPLETED BY Tob		Tob	y Kendall	CHECKED BY	lan Misted		FINISHED	08/03/17
FINDS	non	е	SAMPLES	none	PHOTOS	In text	PAGE	2 of 6

Registered Charity in England & Wales (509060) & Scotland (SCO42846)



Registered Office: 47 Aldwark, York YO1 7BX Tel: 01904 663000 Fax: 01904 663024





SITE ADDRESS	Unit 3 St Maurice's Road, York						
CLIENT NAME	SMR Limited						
YAT PROJECT #	5963	5963 <b>YAT REPORT #</b> 2017/30					
MUSEUM ACCESSION #	N/A	GRID REFERENCE	SE 60620 52217				
PLANNING REFERENCE #	AOD/16/00424 & 16/01698/FUL	AOD/16/00424 & 16/01698/FUL					

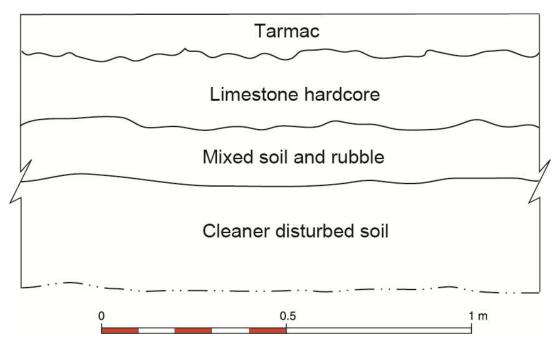


Figure 3 Representative Section



Plate 1 Trench Section.

COMPLI	ETED BY	Tob	y Kendall	CHECKED BY	Ian M	llsted	F	NISHED	08/03/17
FINDS	non	е	SAMPLES	none	PHOTOS	In text		PAGE	3 of 6

Registered Charity in England & Wales (509060) & Scotland (SCO42846)



Registered Office: 47 Aldwark, York YO1 7BX Tel: 01904 663000 Fax: 01904 663024





SITE ADDRESS	Unit 3 St Maurice's Road, York						
CLIENT NAME	SMR Limited						
YAT PROJECT #	5963	5963 <b>YAT REPORT #</b> 2017/30					
MUSEUM ACCESSION #	N/A	GRID REFERENCE SE 60620 522					
PLANNING REFERENCE #	AOD/16/00424 & 16/01698/FUL						

In the few areas outside of previous significant disturbance there were traces of a possible cinder surface at c.700mm BGL and truncated wall stubs (Plates 2and 3).



Plate 2 Possible cinder surface

The surface and wall stubs were both clearly 19<sup>th</sup> century or later in date and will relate to previous use and structures across the site.

This previous activity was referred to in a Cultural Heritage Baseline Assessment of the area carried out in 2011 by ArcHeritage (Report no. 2011/52), which identified archaeology nearby from the Roman Period onwards. This report is available through the CYC website:

(https://www.york.gov.uk/downloads/file/10510/syo1332\_st\_maurices\_road\_dbapdf)

However, only residual finds, including pottery and ceramic building materials, from the medieval period onwards were observed during the current works. None of this material was retained for cataloguing.

COMPLETED BY Tob		Tob	y Kendall	CHECKED BY	lan MIsted		FINISHED	08/03/17
FINDS	non	е	SAMPLES	none	PHOTOS	In text	PAGE	4 of 6









SITE ADDRESS	Unit 3 St Maurice's Road, York					
CLIENT NAME	SMR Limited					
YAT PROJECT #	5963 <b>YAT REPORT #</b> 2017/30					
MUSEUM ACCESSION #	N/A	GRID REFERENCE	SE 60620 52217			
PLANNING REFERENCE #	AOD/16/00424 & 16/01698/FUL					



Plate 3 C19th foundation remnants

### **Discussion & Conclusions**

The site revealed very little in the way of features undisturbed by services, and what did survive was of limited significance. As the results from the main site were minimal, associated works for the connection across the main road were not observed under the AIA Operations Notice.

No further work is suggested for the results of this watching brief, but the sequence and intrusions described here will inform future decision making.

Thanks are given to the contractors for their assistance and cooperation during the watching brief.

COMPLETED BY Tob		Tob	y Kendall	CHECKED BY	lan Misted		FINISHED	08/03/17
FINDS	non	е	SAMPLES	none	PHOTOS	In text	PAGE	5 of 6

Registered Charity in England & Wales (509060) & Scotland (SCO42846)



Registered Office: 47 Aldwark, York YO1 7BX Tel: 01904 663000 Fax: 01904 663024





SITE ADDRESS	Unit 3 St Maurice's Road, York					
CLIENT NAME	SMR Limited					
YAT PROJECT#	5963	5963 <b>YAT REPORT #</b> 2017/30				
MUSEUM ACCESSION #	N/A	GRID REFERENCE	SE 60620 52217			
PLANNING REFERENCE #	AOD/16/00424 & 16/01698/FUL					

#### **KEY REFERENCE**

ArcHeritage, 2011. St Maurice's Road, York - Cultural Heritage Baseline Assessment. Unpublished ArcHeritage Report no. 2011/52

This Report has been prepared solely for the person/party which commissioned it and for the specifically titled project or named part thereof referred to in the Report. The Report should not be relied upon or used for any other project by the commissioning person/party without first obtaining independent verification as to its suitability for such other project, and obtaining the prior written approval of York Archaeological Trust for Excavation & Research Limited ("YAT"). YAT accepts no responsibility or liability for the consequences of this Report being relied upon or used for any purpose other than the purpose for which it was specifically commissioned. Nobody is entitled to rely upon this Report other than the person/party which commissioned it. YAT accepts no responsibility or liability for any use of or reliance upon this Report by anybody other than the commissioning person/party.

COMPL	ETED BY	Tob	y Kendall	CHECKED BY	Ian M	flsted	F	INISHED	08/03/17
FINDS	non	е	SAMPLES	none	PHOTOS	In text		PAGE	6 of 6





